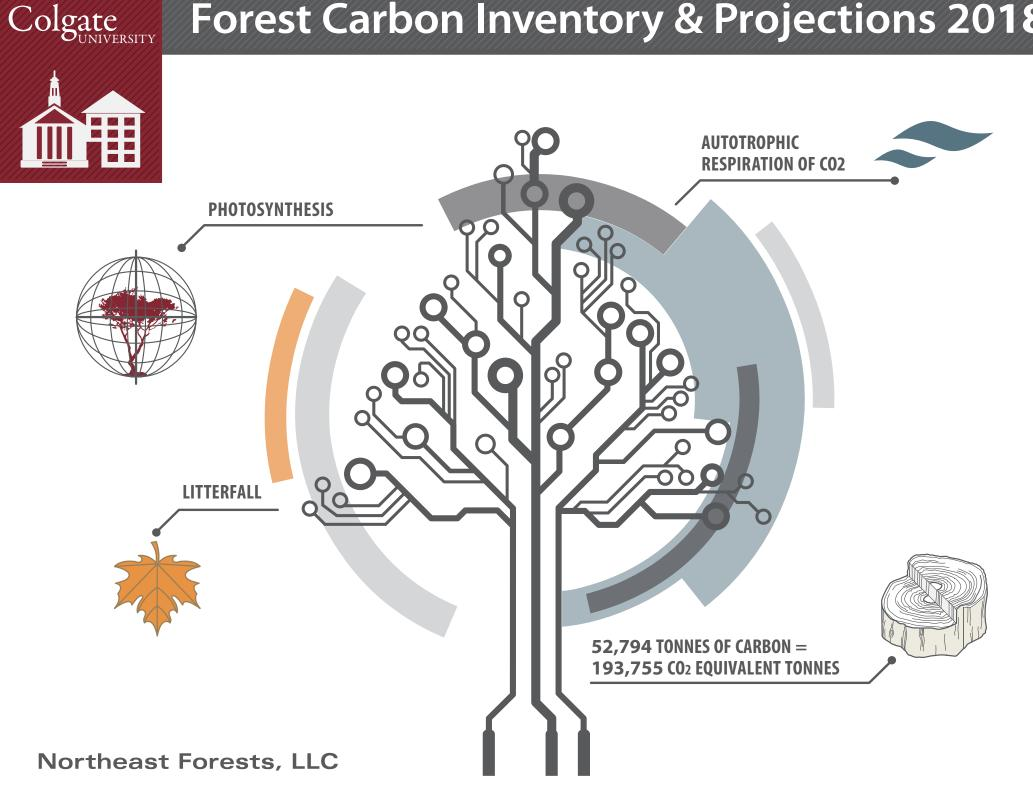
Forest Carbon Inventory & Projections 2018





Forest Carbon Inventory & Projections 2018











TABLE OF CONTENTS

Mission	3
Units, Terms & Ratios	4
Methods	5
Results	14
Annual Sequestration Estimates	19
Carbon Accounting for Forest Products	21
Attached Files	24
Literature Cited	25
Appendix A: Parcel and Management Unit Maps	26
Appendix B: Sample Plot Data Sheets	36
Acknowledgements	62











"In January of 2009, Colgate became a signatory of the American College and University Presidents' Climate Commitment (ACUPCC), challenging Colgate to develop and implement actions to achieve climate neutrality by eliminating or offsetting 100 percent of the university's greenhouse gas emissions."

-Colgate University's Sustainability and Climate Action Plan

MISSION

Colgate University is working toward the reduction and offsetting of its greenhouse gas emissions. The university's forest plays a significant role in this effort as a significant carbon sink. Colgate's *Sustainability and Climate Action Plan* calls for "the establishment of a baseline for forest carbon accounting" along with projections of "annual rates of forest carbon sequestration." This baseline was established in 2013. This report marks the first periodic re-measurement of forest carbon sequestration.

The establishment of a baseline for forest carbon accounting allows determination of the actual rates of forest carbon sequestration through the re-measurement of forest carbon in future years. Projections of annual rates of forest carbon sequestration allow interim assumptions about the contribution Colgate's forest makes toward climate neutrality efforts. The rates of sequestration determined in future re-measurements quantify the actual role the forest plays in the university's carbon budget at 5-year intervals.

This report details the procedures, results and projections from the baseline measurements of Colgate's forest carbon and 2018 re-measurements and revisions. The methods, data, calculations and technical publications included within this report are intended to allow the reader to duplicate the results. These contents also serve as a guide for the re-measurement of Colgate's forest carbon at five year intervals.

This mission statement is followed by sections on *units* and *ratios*, a detailed explanation of the *methods* used, a presentation of the *results*, estimates of *annual forest tree carbon sequestration* and a accounting for carbon sequestration in *harvested wood products*.











UNITS, TERMS & RATIOS

Readers may find the following definitions of units, terms and ratios helpful in reading and understanding this report.

- **DBH** = diameter at breast height; breast height is defined as 4.5' above the ground
- **Ton** = short ton = 2,000 lbs = 907.185 kilograms
- **Tonne** = metric ton = 1,000 kilograms = 2,240 lbs.
- 1 ton = 0.907185 tonnes
- 1 tonne = 1.1023 tons

The dry weight of wood is its biomass weight; ¹/₂ of the weight of biomass is carbon

- Atomic weight of carbon = 12 atomic mass units
- Atomic weight of carbon dioxide = 44 atomic mass units
- 1 tonne of carbon = 44 atomic mass units/12 atomic mass units = 3.67 tonnes of carbon dioxide
- 1 tonne of tree carbon = 3.67 CO₂ equivalent tonnes
- 1 acre = 0.404686 hectares
- 1 hectare = 2.47105 acres











METHODS

The procedures outlined in USFS GTR NRS-18 *Measurement Guidelines for the Sequestration of Forest Carbon* served as a general guide for the baselines measurements of the tree carbon in Colgate's forests. A copy of this document is attached to the electronic version of this report.

Colgate University's 2013 Tree Farm Stewardship Plan was used in compiling a list of properties and areas to include in the original baseline measurements. All of the properties are in Madison County and within a 7-mile radius of the campus, with the exception of the more distant Upper Saranac parcel (Franklin County). A location map of the forest parcels is shown in Figure 1 on page 6.

The maps, management unit delineations and acreages in the initial plan were sufficient for planning purposes. Subsequent field work resulted in more accurate mapping and updated management unit designations. The forested acreage of each Colgate parcel is as follows:

PARCEL	FOREST ACREAGE
Campus	336.5
Hamilton Street (north & south)	199.8
Beattie Reserve	130.8
Bonney Hill	61.3
Parker Farm	73.1
Bewkes Center	116.2
Johnnycake Hill	12.0
Turkey Hill	116.4
Upper Saranac	11.4
Total Forest Acreage	1,057.5





FIGURE 1. COLGATE UNIVERSITY FOREST LOCATION MAP













Sixty management units spread across nine separate parcels are included in the baseline measurements. The total acreage encompassed by the 2013 baseline measurements was 1,058.7. Development on campus caused the loss of 1.2 acres of forest. The total acreage encompassed by the updated 2018 baseline measurements is 1,057.5. Maps of each of these properties are included in Appendix A. These management units include naturally occurring hardwood forest types in all three successional stages, along with softwood plantations and two recent hardwood plantations.

The first step in establishing baseline measurements was to estimate the number of sample plots necessary for a reliable estimate. GTR-NRS 18 suggests targeting a result that is within 10% of the true mean at the 95-percent confidence level. The Winrock Sampling Calculator spreadsheet (a copy is attached to the electronic version of this report) was used in making this preliminary calculation of the number of sample points.

Mean and standard deviations of tree carbon stocking for comparable forest land were obtained from USFS FIA data and other sources as a proxy for existing stocking levels in making these calculations. Initial calculations called for 47 1/10-acre sample plots. Sensitivity analysis to both the standard deviation and the acceptable level of error, along with the desire to make sure all of the 60 management units on the 9 parcels were sampled, resulted in targeting 147 sample plots. Field inspections, the addition of more acreage and updated mapping increased the final number of sample plots to 174. One of the original sample plots from 2013 was lost to development, bringing the total used in 2018 down to 173. A breakdown of the number of sample plots by parcel and management unit is shown in Table 1 on page 9.

Plot locations were established using systematic spacing within individual management units. Preliminary plot location coordinates were entered in a hand-held GPS unit. Actual locations of the ground varied with site conditions and mapping updates (e.g. a planned plot center did not fall within the target stand, based on the original mapping). When a plot center location was located, a blue plastic stake was placed in the ground as a permanent marker and the plot center coordinates were recorded with a GPS unit. The waypoint number (corresponding to the coordinates) for each plot was recorded on the data sheet for that plot. A KML file showing the location of all 173 plots is included as attachment to the electronic version of this report and can be opened using Google Earth software. A SHP file of plot locations is included as well.







Sample plots are 1/10 acre in size. Circular plots with a radius of 37.2 feet are used. All live trees and shrubs 3.0 inches in diameter at breast height (DBH) and larger were measured. In each case, the DBH (to 1/10 of an inch) and species of the tree or shrub was recorded. A diagram of 1/10 acre sample plot is shown in Figure 2 on page 10.

In making the 2018 re-measurements of sample plots, only 111 of the original 174 plots could be located. Plot center stakes had been removed from 62 plots and one other was lost to development (as noted earlier). GPS coordinate data was sufficient to re-establish sample plots in locations close to the original, but not closely enough to be in the exact locations. As a result, re-measurement data from 111 sample plots are available for use in estimating the amount of carbon sequestered in trees over the past five years.

The 173 sample plots measured in 2018 are used in calculating a new baseline that will be used for making future estimates at five-year intervals. In addition to blue plot center stakes, three witness trees were painted at each plot. These trees have painted circles facing the plot center. If any plot center marker stakes are removed in the future, they can be accurately replaced using the witness trees as a reference. Paint on these witness trees will be refreshed each time a new set of measurement is made.









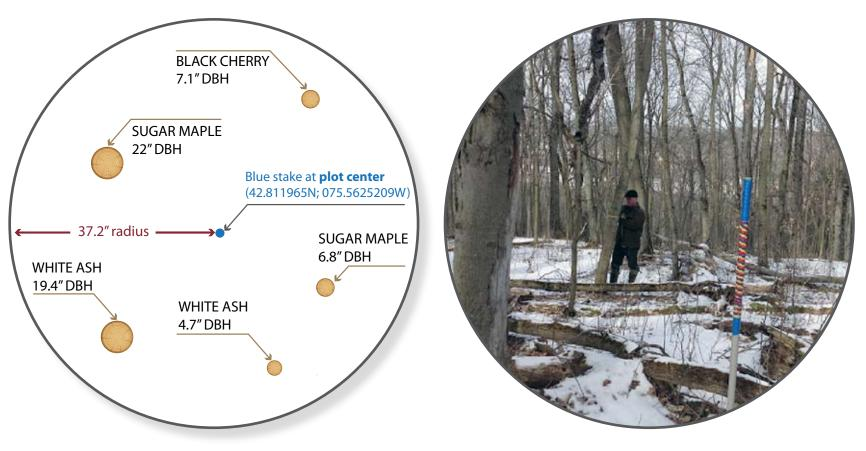


TABLE 1. DISTRIBUTION OF FOREST CARBON RE-MEASUREMENT PLOTS BY PARCEL
AND MANAGEMENT UNIT FOR THE COLGATE UNIVERSITY FOREST

PARCEL	MGT UNIT	ACRES	# OF PLOTS	PARCEL	MGT UNIT	ACRES	# OF PLOTS
Campus	1	11.6	3	Beattie	22	14.4	3
Campus	2	13.5	3	Beattie	24	63.9	11
Campus	3			Beattie	25	20.6	2
Campus	4	10.7	1	Beattie	26	11.3	2
Campus	5	25.5	4	Beattie	27	14.3	3
Campus	5a	12.6	2	Beattie	28	6.3	1
Campus	6	34.0	5	Bonney Hill	BH1	41.3	6
Campus	7	6.9	2	Bonney Hil	BH2	9.0	2
Campus	8	4.0	1	Bonney Hil	BH3	6.0	1
Campus	9	14.7	2	Bonney Hil	BH4	5.0	1
Campus	10	42.0	4	Parker Farm	PF1	5.0	1
Campus	11	9.3	2	Parker Farm	PF2	39.8	5
Campus	13	112.3	11	Parker Farm	PF3	6.2	2
Campus	D	2.0	1	Parker Farm	PF4	9.3	1
Campus	E	9.5	2	Parker Farm	PF5	12.8	2
Campus	F	20.0	6	Bewkes	BK1	13.4	3
Campus	К	3.9	1	Bewkes	BK3	16.4	2
Hamilton St.	14	4.5	1	Bewkes	BK4	13.5	3
Hamilton St.	15	5.3	1	Bewkes	BK5	23.0	5
Hamilton St.	16	3.2	1	Bewkes	BK6	1.2	1
Hamilton St.	17	6.4	1	Bewkes	BK7	48.7	9
Hamilton St.	18	7.6	1	Johnnycake Hill	JC1	12.0	2
Hamilton St.	19	44.2	5	Turkey Hill	TH1	31.0	4
Hamilton St.	19a	6.0	1	Turkey Hill	TH2	20.0	3
Hamilton St.	20	2.7	1	Turkey Hill	TH3	8.0	1
Hamilton St.	21N	46.5	9	Turkey Hill	TH4	23.4	4
Hamilton St.	Р	3.8	1	Turkey Hill	TH5	13.0	2
Hamilton St.	215	40.0	6	Turkey Hill	TH6	11.0	2
Hamilton St.	23	22.5	4	Turkey Hill	TH7	10.0	2
Hamilton St.	N	7.1	2	Upper Saranac	US1	11.4	2
					TOTAL	1057.5	173



FIGURE 2. DIAGRAM OF A 1/10 ACRE FOREST TREE CARBON SAMPLING PLOT



A Ny-Rod type pole was used as an aid in measuring the plot radius. This pole has a brightly colored marking 13.5" wide at breast height. A diameter 13.5" has a limiting distance of 37.2' for a basal area factor (BAF) of 10 (meaning each tree in the sample represents 10 square feet of basal area). This allows a person measuring trees to determine whether a tree is within the radius of the plot by looking back at the colored marking on the pole with a BAF 10 angle gauge. The distance of borderline trees from the plot center was measured to determine if they fell within the plot radius.

A separate tally sheet was created for each sample plot. Each tally sheet contains the parcel name, date and waypoint number. Individual measurements of each stem were recorded (DBH, species). A list of species codes and all 173 tally sheets are included in Appendix B to this report.











The permanent markers, witness tree markings and GPS coordinates of these sample points will allow remeasurement at the same locations every five years, as recommended in GTR-NRS 18. Re-measurement allows calculation of the amount of carbon sequestered in trees, as the difference between the re-measurement totals and the baseline measurements.

Calculation of the total tree carbon (TTC) represented by the sample took several steps. Plot data was grouped by management unit. This allowed calculation of the amount of tree carbon in the sample for each unit, followed by an estimate of tree carbon for the total unit.

Calculations are based on the commonly accepted biomass equation and parameters for total above ground biomass established by Jenkins, et al (2003), excerpted below:

		Parar	neters	Data	Max "dbh	RMSE*	
	Species group	ß	β	points"	cm	log units	R^2
Hardwood	Aspen/alder/cottonwood/willow	-2.2094	2.3867	230	70	0.507441	0.953
	Soft maple/birch	-1.9123	2.3651	316	66	0.491685	0.958
	Mixed hardwood	-2.4800	2.4835	289	56	0.360458	0.980
	Hard maple/oak/hickory/beech	-2.0127	2.4342	485	73	0.236483	0.988
Softwood	Cedar/larch	-2.0336	2.2592	196	250	0.294574	0.981
	Douglas-fir	-2.2304	2.4435	165	210	0.218712	0.992
	True fir/hemlock	-2.5384	2.4814	395	230	0.182329	0.992
	Pine	-2.5356	2.4349	331	180	0.253781	0.987
	Spruce	-2.0773	2.3323	212	250	0.250424	0.988
Woodland	Juniper/oak/mesquite	-0.7152	1.7029	61	78	0.384331	0.938

 $bm = \text{Exp}(\beta_0 + \beta_1 \ln dbh)$

where

bm = total aboveground biomass (kg) for trees 2.5cm dbh and larger

dbh = diameter at breast height (cm)

Exp = exponential function

In = natural log base "e" (2.718282)

* Number of data points generated from published equations (generally at 5 cm dbh intervals) for parameter estimation.

" Maximum dbh of trees measured in published equations.

⁸ Root mean squared error or estimate of the standard deviation of the regression error term in natural log units.

Woodland group includes both hardwood and softwood species from dryland forests.











FIGURE 3. SCREENSHOT OF THE FOREST AND TREE CARBON EXCEL SPREADSHEET

2	A	8	C	D	E	F	G	н	1	J	K	L
1		Forest and	Tree Carbo	on Spreadsheet								
2				a server stores may						2 - C		: B
3			Stand ID:	BH1		AGE		BGB	AGC	TTC	AGC	TTC 1
4				43.5 acres		(kg)		(kg)	(mt)	(mt)	(tons)	(tons)
5	Inverse	ofSampling	Intensity:	68.8	sample totals	51,585,60		9,781.60	25.79	30.68	28.43	33.82
6					stand total	3,549,089.3		672,973.9	1,774.5	2,111.0	1,956,1	2,327.0
7												
8		there are s	eparate ent	ry sections for e	ach plot, each e	ntry sheet holds	up to 100 b	ees; there are	100 entry s	heets in all	scroll down	for more
9		enter spec	ies DBH (ir) and Species (Group Code for a	each tree						
10				<u>1</u>	- 25							
11		PlotID	BH5	r i	Waypoint ID	870	1					
12												
13	- 1			Species		AGB	N. Andreas and a state of the	BGB	AGC	TTC '	AGC	TTC *
14		Species	DBH (in)	Group Code	DBH (cm)	(kg)	AGB/TB	(kg)	(mt)	(mt)	(tons)	(tons)
15	1	SM	8.7	4	22.1	250.2	0.191	47.85	0.125	0.149	0.138	0.164
16	2	SM	10.4	4	26.4	386.4	0.190	73.45	0.193	0.23	0.213	0.253
17	3	SM	11.3	4	28.7	472.9	0.190	89.67	0.236	0.28	0.261	0.310
18	- 4	SM	10.2	4	25.9	368.5	0.190	70.10	0.184	0.22	0.203	0.242
19	- 5	SM	14	4	35.6	796.6	0.189	150.24	0.398	0.47	0.439	0.522
20	6	SM	15.1	4	38.4	957.7	0.188	180.31	0.479	0.57	0.528	0.627
21	7	SM	7.9	-4	20.1	197.9	0.192	37.98	0.099	0.12	0.109	0.130
22	8	SM	11	4	27.9	442.9	0.190	84.05	0.221	0.26	0.244	0.290
23	9	SM	9.3	4	23.6	294.3	0.191	56.16	0.147	0.18	0.162	0.193
24	10	SM	8	4	20.3	204.0	0.192	39.14	0.102	0.12	0.112	0.134
25	11	SM	13.2	- 4	33.5	690.3	0.189	130.37	0.345	0.41	0.380	0.452
26	12		11	4	27.9	442.9	0.190	84.05	0.221	0.26	0.244	0.290
27	13	and the second s	8.1	4	20.6	210.3	0.192	40.32	0.105	0.13	0.116	0.138
28	14	And the second sec	7.5	4	19.1	174.3	0.192	33.54	0.087	0.10	0.096	0.115
29	纺		11.9	-4	30.2	536.3	0.189	101.56	0.268	0.32	0.296	0.352
30	16		13.5	4	34.3	729.1	0.189	137.63	0.365	0.43	0.402	0.478
31	17	SM	10.4	4	26.4	386.4	0.190	73.45	0.193	0.23	0.213	0.253
32	18	and the second second	13	4	33.0	665.1	0.189	125.66	0.333	0.40	0.367	0.436
33	19		10.7	- 4	27.2	414.1	0.190	78.65	0.207	0.25	0.228	0.272
34	20	SM	12.8	4	32.5	640.5	0.189	121.05	0.320	0.38	0.353	0.420
35	21	SM	13.9	4	35.3	782.8	0.189	147.66	0.391	0.47	0.431	D.513
36	22	SM	10.7	4	27.2	414.1	0.190	78.65	0.207	0.25	0.228	0.272
37	23	SM	10.6	-4	26.9	404.7	0.190	76.89	0.202	0.24	0.223	0.265
38	- 24				0.0	0.0	FALSE	FALSE	FALSE	FALSE	0.000	0.000

This formula and parameters were used in creating a *Forest and Tree Carbon Spreadsheet*. An individual worksheet was created for each management unit, with a file provided for each of the nine distinct parcels involved (individual spreadsheets for each parcel are attached in the electronic version of this report). Each worksheet allows individual plot data (species & DBH for each stem) to be entered for each management unit. A screen shot of this spreadsheet is shown in Figure 3 above.











In addition to species and DBH, the user must provide the number of the species group appropriate for each entry. Species groups were referenced from Jenkins, et al (2003).

The spreadsheet converts DBH from inches to centimeters for use in the formula. The species group entry determines which set of parameters is applied. Above ground biomass is calculated in kilograms. Below ground biomass is estimated and then added to above ground biomass. Total tree biomass is converted to carbon (using a factor of 0.5) and expressed in both metric and short tons.

Carbon from all of the trees in the individual management unit's sample are summed. These totals are then multiplied by the inverse of sampling intensity ($1 \div [# of plots x 0.1 acres \div management unit size in acre]$) to arrive at an estimate of total tree carbon in the management unit. Individual management unit totals are summed to arrive at the total estimate of tree carbon in university's forests.











RESULTS

The 2018 baseline estimate of total tree carbon in the Colgate University Forest is 52,794 tonnes. Average stocking is 49.9 tonnes/acre (123.3 tonnes/hectare). While some recently established hardwood plantations have no measurable amount of tree carbon, two small management units with mature forest communities had 123 to 196 tonnes/acre. Disregarding these outliers results in a negligible change to the average stocking (50.1 tonnes/acre). A summary of the total tree carbon for individual management units is shown in Table 2 on page 15. Tree carbon stocking levels (tonnes/acre) are shown in Table 3 on page 16.

Each tonne of tree carbon is the equivalent of 3.67 tonnes of carbon dioxide. Applying this conversion factor, the 2018 baseline estimate of carbon dioxide sequestered in the Colgate University Forest is 193,755 tonnes. A summary of the carbon dioxide equivalents sequestered in each management units is shown in Table 4 on page 17. Stocking levels (tonnes/acre) of carbon dioxide equivalents for each of the management units are shown in Table 5 on page 18.

These 2018 baselines estimate of tree carbon and carbon dioxide equivalents establish the new basis for carbon accounting on the university's forest. Re-measurement in five years will provide new totals. The difference between the new totals and the baseline measurements is the amount of carbon sequestered over that period. This sequestered carbon (and carbon dioxide equivalents) can be annualized (by dividing by five) and used in Colgate's overall carbon accounting.

The conditions observed during the baseline inventory of Colgate's forest provide the basis for projections about the amount of carbon likely to be sequestered in trees over the next five years. These projections may be used as a proxy for the forest's contribution to Colgate's carbon budget until the re-measurement allows actual calculations. The carbon budget can then be reconciled to account for any difference between the projections and actual sequestration. The following section details the process for projecting annual sequestration.





TABLE 2. SUMMARY OF TOTAL TREE CARBON ESTIMATES BY MANAGEMENT UNIT FOR THE COLGATE UNIVERSITY FOREST

PARCEL	MGT UNIT	TOTAL TREE CARBON	PARCEL	MGT UNIT	TOTAL TREE CARBON
		(TONNES)			(TONNES)
Campus	1	400.6	Beattie	22	1,071.5
Campus	2	748.9	Beattie	24	1,759.5
Campus	3	242.1	Beattie	25	391.0
Campus	4	674.6	Beattie	26	375.5
Campus	5	1,343.0	Beattie	27	1,002.1
Campus	5a	546.2	Beattie	28	148.0
Campus	6	1,936.7	Bonney Hill	BH1	2,678.5
Campus	7	611.9	Bonney Hill	BH2	376.8
Campus	8	206.8	Bonney Hill	BH3	372.9
Campus	9	853.9	Bonney Hill	BH4	137.3
Campus	10	2,212.5	Parker Farm	PF1	540.6
Campus	11	684.2	Parker Farm	PF2	2,126.8
Campus	13	4,319.5	Parker Farm	PF3	265.9
Campus	D	164.6	Parker Farm	PF4	257.2
Campus	E	649.2	Parker Farm	PF5	42.5
Campus	F	461.1	Bewkes	BK1	818.8
Campus	К	-	Bewkes	BK3	1,263.8
Hamilton St.	14	230.1	Bewkes	BK4	449.6
Hamilton St.	15	125.4	Bewkes	BK5	1,973.7
Hamilton St.	16	168.0	Bewkes	BK6	235.3
Hamilton St.	17	517.0	Bewkes	BK7	1,176.4
Hamilton St.	18	461.9	Johnnycake Hill	JC1	428.8
Hamilton St.	19	1,333.3	Turkey Hill	TH1	2,047.3
Hamilton St.	19a	236.7	Turkey Hill	TH2	1,515.9
Hamilton St.	20	331.2	Turkey Hill	TH3	181.7
Hamilton St.	21N	3,427.8	Turkey Hill	TH4	797.7
Hamilton St.	Р	288.1	Turkey Hill	TH5	1,078.3
Hamilton St.	215	3,575.2	Turkey Hill	TH6	434.1
Hamilton St.	23	898.7	Turkey Hill	TH7	610.5
Hamilton St.	N	-	Upper Saranac	US1	587.1
	•		- '	TOTAL	52,794.3



TABLE 3. TOTAL TREE CARBON ESTIMATES PER ACRE AND PER HECTARE FOR INDIVIDUAL MANAGEMENT UNITS IN THE COLGATE UNIVERSITY FOREST

PARCEL	MGT UNIT	C TONNES PER ACRE	C TONNES PER HA	PARCEL	MGT UNIT	C TONNES PER ACRE	C TONNES PER HA
Campus	1	34.5	85.3	Beattie	22	74.4	183.7
Campus	2	55.5	137.0	Beattie	24	27.5	68.0
Campus	3	60.5	149.4	Beattie	25	19.0	46.9
Campus	4	63.0	155.7	Beattie	26	33.2	82.0
Campus	5	52.7	130.0	Beattie	27	70.1	173.0
Campus	5a	43.3	107.0	Beattie	28	23.5	58.0
Campus	6	57.0	140.6	Bonney Hill	BH1	64.9	160.1
Campus	7	88.7	219.0	Bonney Hill	BH2	41.9	103.4
Campus	8	51.7	127.7	Bonney Hill	BH3	62.2	153.5
Campus	9	58.1	143.4	Bonney Hill	BH4	27.5	67.8
Campus	10	52.7	130.1	Parker Farm	PF1	108.1	267.0
Campus	11	73.6	181.7	Parker Farm	PF2	53.4	131.9
Campus	13	38.5	95.0	Parker Farm	PF3	42.9	105.9
Campus	D	82.3	203.2	Parker Farm	PF4	27.7	68.3
Campus	E	68.3	168.7	Parker Farm	PF5	3.3	8.2
Campus	F	23.1	56.9	Bewkes	BK1	61.1	150.9
Campus	К	-	-	Bewkes	BK3	77.1	190.3
Hamilton St.	14	51.1	126.3	Bewkes	BK4	33.3	82.2
Hamilton St.	15	23.7	58.4	Bewkes	BK5	85.8	211.9
Hamilton St.	16	52.5	129.6	Bewkes	BK6	196.1	484.2
Hamilton St.	17	80.8	199.5	Bewkes	BK7	24.2	59.6
Hamilton St.	18	60.8	150.1	Johnnycake Hill	JC1	35.7	88.2
Hamilton St.	19	30.2	74.5	Turkey Hill	TH1	66.0	163.1
Hamilton St.	19a	39.5	97.4	Turkey Hill	TH2	75.8	187.1
Hamilton St.	20	122.7	302.9	Turkey Hill	TH3	22.7	56.1
Hamilton St.	21N	73.7	182.0	Turkey Hill	TH4	34.1	84.2
Hamilton St.	Р	75.8	187.2	Turkey Hill	TH5	82.9	204.8
Hamilton St.	215	89.4	220.7	Turkey Hill	TH6	39.5	97.4
Hamilton St.	23	39.9	98.6	Turkey Hill	TH7	61.1	150.7
Hamilton St.	N	-	-	Upper Saranac	US1	51.5	127.2

Forest Carbon Inventory & Projections





TABLE 4. SUMMARY OF CARBON DIOXIDE EQUIVALENTS ESTIMATES BY MANAGEMENT
UNIT FOR THE COLGATE UNIVERSITY FOREST

PARCEL	MGT UNIT	CO2 TONNES	PARCEL	MGT UNIT	CO2 TONNES
Campus	1	1,470.2	Beattie	22	3,932.4
Campus	2	2,748.5	Beattie	24	6,457.4
Campus	3	888.5	Beattie	25	1,435.0
Campus	4	2,475.8	Beattie	26	1,378.1
Campus	5	4,928.8	Beattie	27	3,677.7
Campus	5a	2,004.6	Beattie	28	543.2
Campus	6	7,107.7	Bonney Hill	BH1	9,830.1
Campus	7	2,245.7	Bonney Hill	BH2	1,382.9
Campus	8	759.0	Bonney Hill	BH3	1,368.5
Campus	9	3,133.8	Bonney Hill	BH4	503.9
Campus	10	8,119.9	Parker Farm	PF1	1,984.0
Campus	11	2,511.0	Parker Farm	PF2	7,805.4
Campus	13	15,852.6	Parker Farm	PF3	975.9
Campus	D	604.1	Parker Farm	PF4	943.9
Campus	E	2,382.6	Parker Farm	PF5	156.0
Campus	F	1,692.2	Bewkes	BK1	3,005.0
Campus	K	-	Bewkes	BK3	4,638.1
Hamilton St.	14	844.5	Bewkes	BK4	1,650.0
Hamilton St.	15	460.2	Bewkes	BK5	7,243.5
Hamilton St.	16	616.6	Bewkes	BK6	863.6
Hamilton St.	17	1,897.4	Bewkes	BK7	4,317.4
Hamilton St.	18	1,695.2	Johnnycake Hill	JC1	1,573.7
Hamilton St.	19	4,893.2	Turkey Hill	TH1	7,513.6
Hamilton St.	19a	868.7	Turkey Hill	TH2	5,563.4
Hamilton St.	20	1,215.5	Turkey Hill	TH3	666.8
Hamilton St.	21N	12,580.0	Turkey Hill	TH4	2,927.6
Hamilton St.	Р	1,057.3	Turkey Hill	TH5	3,957.4
Hamilton St.	215	13,121.0	Turkey Hill	TH6	1,593.1
Hamilton St.	23	3,298.2	Turkey Hill	TH7	2,240.5
Hamilton St.	N	-	Upper Saranac	US1	2,154.7
				TOTAL	193,755.1



TABLE 5. TOTAL TREE CARBON DIOXIDEESTIMATES PER ACRE AND PER HECTAREFOR INDIVIDUAL MANAGEMENT UNITS IN THE COLGATE UNIVERSITY FOREST

PARCEL	MGT UNIT	CO2 TONNES (PER ACRE	CO2 TONNES PER HA	PARCEL	MGT UNIT	CO2 TONNES PER ACRE	CO2 TONNES PER HA
Campus	1	126.7		Beattie	22	273.1	<u>РЕК ПА</u> 674.
•							
Campus	2	203.6		Beattie	24	101.1	249.
Campus	3	222.1		Beattie	25	69.7	172.
Campus	4	231.4		Beattie	26	122.0	301.
Campus	5	193.3		Beattie	27	257.2	635.
Campus	5a	159.1		Beattie	28	86.2	212.
Campus	6	209.0		Bonney Hill	BH1	238.0	587.
Campus	7	325.5		Bonney Hill	BH2	153.7	379.
Campus	8	189.7		Bonney Hill	BH3	228.1	563.
Campus	9	213.2		Bonney Hill	BH4	100.8	248.
Campus	10	193.3		Parker Farm	PF1	396.8	979.
Campus	11	270.0		Parker Farm	PF2	196.1	484.
Campus	13	141.2	348.5	Parker Farm	PF3	157.4	388
Campus	D	302.0	745.8	Parker Farm	PF4	101.5	250
Campus	E	250.8	619.2	Parker Farm	PF5	12.2	30.
Campus	F	84.6	208.9	Bewkes	BK1	224.3	553.
Campus	К	-	-	Bewkes	BK3	282.8	698
Hamilton St.	14	187.7	463.4	Bewkes	BK4	122.2	301
Hamilton St.	15	86.8	214.4	Bewkes	BK5	314.9	777
Hamilton St.	16	192.7	475.7	Bewkes	BK6	719.6	1776.
Hamilton St.	17	296.5	732.0	Bewkes	BK7	88.7	218
Hamilton St.	18	223.0	550.7	Johnnycake Hill	JC1	131.1	323
Hamilton St.	19	110.7	273.3	Turkey Hill	TH1	242.4	598
Hamilton St.	19a	144.8	357.5	Turkey Hill	TH2	278.2	686
Hamilton St.	20	450.2		Turkey Hill	TH3	83.4	205
Hamilton St.	21N	270.5		Turkey Hill	TH4	125.1	308
Hamilton St.	Р	278.2		Turkey Hill	TH5	304.4	751
Hamilton St.	215	328.0		Turkey Hill	TH6	144.8	357
Hamilton St.	23	146.6		Turkey Hill	TH7	224.1	553
Hamilton St.	N	_		Upper Saranac	US1	189.0	466.

Forest Carbon Inventory & Projections











ANNUAL SEQUESTRATION ESTIMATES

An estimate of carbon sequestered in trees in Colgate's forest over the past five years can be made from the 111 sample plots from 2013 that were re-measured in 2018. The trees in these sample points had approximately 561.4 tonnes of carbon in 2013 and 615.4 tonnes of carbon in 2018. The differences in these totals (54 tonnes of carbon) is the net growth that occurred over the past five years. Multiplying this sample estimate by the inverse sampling intensity (1÷ (11.1 acres ÷1,057.5 acres)) results in a carbon sequestration estimate in trees in the Colgate forest of 5, 145 tonnes over the past five years.

Multiplying the tree carbon sequestration (5,145 tonnes) by 3.67 results in a carbon dioxide sequestration estimate of 18,882 tonnes over the past five years. Dividing this total by 5 results in an estimate of annual carbon dioxide sequestration in trees of 3,776.4 tonnes.

A second estimate of carbon sequestration was made from 90 of the re-measured plots, employing a plot selection that is as spatially representative of each of the nine parcels as possible. The original sample measurements in 2013 were stratified to allow individualmanagement unit estimates. Vandalism and removal of 63 plot stakes makes this stratification obsolete and prevents management unit level estimates. The estimate made from re-measurements of 111 plots weights each plot equally. Note that neither of the original plots on the Johnnycake Hill parcel were still intact, so a plot with a similar timber type (larch plantation) was used as a proxy.

The trees in 90 sample plots used in the second estimate had approximately 434.2 tonnes of carbon in 2013 and 478.1 tonnes of carbon in 2018. The differences in these totals (43.9 tonnes of carbon) is the net growth that occurred over the past five years. Multiplying this sample estimate by the inverse sampling intensity (1÷ (9 acres \div 1,057.5 acres)) results in a carbon sequestration estimate in trees in the Colgate forest of 5, 157 tonnes over the past five years.

Multiplying the tree carbon sequestration in the second estimate (5,157 tonnes) by 3.67 results in a carbon dioxide sequestration estimate of 18,926 tonnes over the past five years. Dividing this total by 5 results in an estimate of annual carbon dioxide sequestration in trees of 3,785.3 tonnes.



The carbon sequestration estimate from the 90-plot sample is just slightly more (0.2%) than the estimate from the 111-plot sample. With virtually no difference between the two, the estimate from the larger sample (3,776.4 tonnes of carbon dioxide equivalents) should used in Colgate's carbon accounting for the 5-year period between 2013 and 2018. An annual carbon dioxide equivalents sequestration rate of 3,776.4 tonnes should be used for each of the previous five years.











CARBON ACCOUNTING FOR FOREST PRODUCTS

The Colgate University Forest is managed on a sustainable basis, in accordance with a stewardship plan approved by the Open Lands and Forest Stewardship Oversight Committee. The forest is managed for a wide range of benefits, with teaching, research, and outdoor recreation being foremost. Timber production is one of the complimentary uses of the forest and periodic timber harvests take place. When these timber harvests take place, the products that result sequester carbon for varying lengths of time. It is important to accurately account for this as part of the university's carbon budget.

Two timber harvests took place in the five- year interval between the initial forest carbon estimates in 2013 and the re-measurements in 2018. A salvage harvest was on done in Stand 24 on the Beattie parcel to remove dead and slow growing white spruce stems and facilitate regeneration of native hardwood species. A shelterwood harvest was done in Stand JC1 on the Johnnycake Hill parcel to remove mature larch from this plantation and facilitate regeneration of native hardwood species. These harvests took place in Winter and Spring, 2014, respectively.

The following timber volumes were harvested:

unit	<u>date</u>	chips <u>(tons)</u>	softwood logs <u>(MBF)</u>	hardwood logs <u>(MBF)</u>
Beattie 24	Winter 2014	1,955	6.900	
Johnnycake Hill JC1	Spring 2014	824	40.036	0.277

* MBF = thousand board feet











Carbon accounting for these harvest products begins in the year 2014. The combined 2,779 tons of wood chips that were harvested were sold to a wood burning electrical plant (ReEnergy, Lyonsdale, NY). Using wood as a fuel source in this production of energy is an indirect substitute of atmospheric carbon for fuel from fossil-based carbon. In 2018 the US Environmental Protection Agency (EPA) declared that forest biomass used for energy production is carbon neutral, provided that this energy production does not cause conversion of forests to non-forest uses (EPA, 2018). Based on this, it appears that Colgate University does not have to include emissions from the use of these harvested wood chips in its carbon accounting.

The remaining forest products volumes from these two timber harvests include softwood and hardwood logs. The timber harvest volumes shown earlier were entered in the USDA Forest Service's i-Tree Harvest Carbon Calculator to determine a schedule for accounting for carbon emissions. Stand level reports for both timber harvests are included as attachments in the electronic version of this document. The information provided in these reports was used in calculating periodic emissions volumes for use in Colgate's carbon accounting. A combined emissions schedule for both harvests is shown in Table 6.

Notes on Forest Lost to Development

As noted earlier in the report, 1.2 acres of Colgate University's forestland was lost to development in 2017. This occured in 2017. This activity was a land use change and not part of the management of open space lands. An attempt was made to accurately account for the carbon in the forest products in the trees that were removed, but the project manager was uncooperative.

A complete tally was made of all trees identified for removal in the development project. These trees contained approximately 27.2 tonnes of carbon, equivalent to 99.8 tonnes of carbon dioxide. These trees were accounted for in Colgate University's 2017 carbon budget.



TABLE 6. FOREST CARBON ACCOUNTING CHEDULE FOR 2014 TIMBER HARVESTS ON THE COLGATE UNIVERSITY FOREST



	Products (CO ₂)	Landfill (CO ₂)	Stored (CO ₂)	Energy (CO ₂)	Emissions (CO ₂)	
Year	(tonnes)	(tonnes)	(tonnes)	(tonnes)	(tonnes)	
0	45.4	0.0	45.4	18.8	14.3	
10	29.1	8.8	37.8	22.6	18.2	
20	21.5	12.5	34.0	24.4	20.2	
30	17.1	14.4	31.5	25.5	21.6	
40	14.2	15.5	29.8	26.1	22.7	
50	12.1	16.3	28.4	26.6	23.5	
60	10.5	16.9	27.4	26.9	24.3	
70	9.2	17.4	26.6	27.2	24.9	
80	8.2	17.8	25.9	27.2	25.4	
90	7.3	18.1	25.5	27.3	25.9	
100	6.5	18.4	25.0	27.3	26.3	
Average	15.4	14.7	30.2	25.7	22.7	













FILE ATTACHMENTS

Several files are attached to the pdf version of this document. These include the Colgate Carbon Calculator MS Excel spreadsheets for each of the parcels, reference publications and KML and SHP files showing the locations of sample plots.

ATTACHMENT LIST

COLE 1605(b) Report for NY (PDF)

Measurement Guidelines for the Sequestration of Forest Carbon (PDF) Methods for Calculating Forest Carbon with Standard Tables (PDF) National-Scale Biomass Estimators for United State Tree Species(PDF) Colgate Forest Carbon Measurement Plot Locations (KML) Colgate Forest Carbon Measurement Plot Locations (SHP; zipped) Winrock Sampling Calculator Spreadsheet (XLS) Colgate Forest and Tree Carbon Spreadsheet – blank template (XLS) Beattie Forest Carbon Calculations (XLS) Bewkes Forest Carbon Calculations (XLS) Bonney Hill Forest Carbon Calculations (XLS) Campus Forest Carbon Calculations (XLS) Hamilton Street Forest Carbon Calculations (XLS) Johnnycake Hill Forest Carbon Calculations (XLS) Parker Farm Forest Carbon Calculations (XLS) Turkey Hill Forest Carbon Calculations (XLS) Upper Saranac Forest Carbon Calculations (XLS)

Clicking on the paperclip button in the upper left hand corner reveals the attached files in the lower section of the window. Files can be opened, viewed, edited and saved in new locations.

	Attachments						
	8= ~	💪 Open 🛛 🖨 Save	🆧 Add	🗑 Delete 🛛 🖓 Search			
	Name	Modified	Size	Compressed size			
Ø	2013 Colgate Forest Carbon Measurement Plot Locations.kml	6/18/2013 9:23:55 AM	122 KB	7 KB			
	Reattie 24 - i-Tree Harvest Carbon Calculator report.pdf	8/7/2018 2:04:21 PM	123 KB	112 KB			
\otimes	🔋 Colgate 2018 re-measurement plot coordinates - shp file.zip	8/14/2018 11:11:34 AM	7 KB	6 KB			
43	Colgate Forest 2018 re-measurement plot coordinates.kml	8/14/2018 11:04:48 AM	117 KB	5 KB			
	Tohnnycake Hill - i-Tree Harvest Carbon Calculator report.pdf	8/7/2018 2:01:42 PM	123 KB	112 KB			
Z	Measurement Guidelines for the Sequestration of Forest Carbon.pdf	1/9/2013 3:14:45 PM	618 KB	574 KB			
	Methods for Calculating Forest Carbon with Standard Tables.pdf	6/15/2013 12:32:46 PM	1,573 KB	1,435 KB			
	National-Scale Biomass Estimators for United State Tree Species.pdf	4/22/2013 1:32:54 PM	207 KB	182 KB			
	Rev3-Forest Carbon Inventory Cover-DRAFT.pdf	6/25/2013 3:56:37 PM	168 KB	142 KB			
	R Winrock Sampling Calculator Spreadsheet.xls	6/20/2013 9:00:14 AM	251 KB	121 KB			

Forest Carbon Inventory & Projections











LITERATURE CITED

Birdsey, Richard A. 1992. *Carbon storage and accumulation in United States forest ecosystems*. Gen. Tech. Rep. WO-59. Washington D.C.: U.S. Department of Agriculture, Forest Service, Washington Office. 51p.

Carbon Online Estimator. 2013. COLE 1605(b) *Report for New York*. Durham, NH: U.S. Department of Agriculture, Forest Service. 73 p.

Colgate University. 2011. Sustainability and climate action plan. Hamilton, NY: Colgate University. 86 p.

Jenkins, Jennifer C.; Chojnacky, David C.; Heath, Linda S.; Birdsey, Richard A. 2003. *National scale biomass estimators for United States tree species*. Forest Science. 49: 12-35.

Pearson, Timothy R.H.; Brown, Sandra L.; Birdsey, Richard A. 2007. *Measurement guidelines for the sequestration of forest carbon*. Gen. Tech. Rep. NRS-18. Newtown Square, PA: U.S. Department of Agriculture, Forest Service, Northern Research Station. 42 p.

Smith, James E.; Heath, Linda S.; Skog, Kenneth E.; Birdsey, Richard A. 2006. *Methods for calculating forest ecosystem and harvested carbon with standard estimates for forest types of the United States*. Gen. Tech. Rep. NE-343. Newtown Square, PA: U.S. Department of Agriculture, Forest Service, Northeastern Research Station. 216 p.





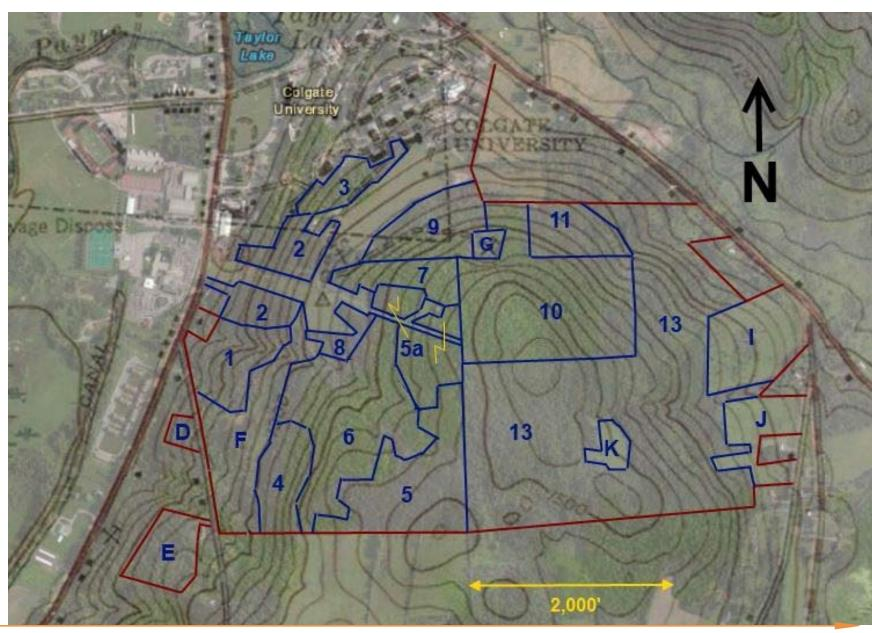






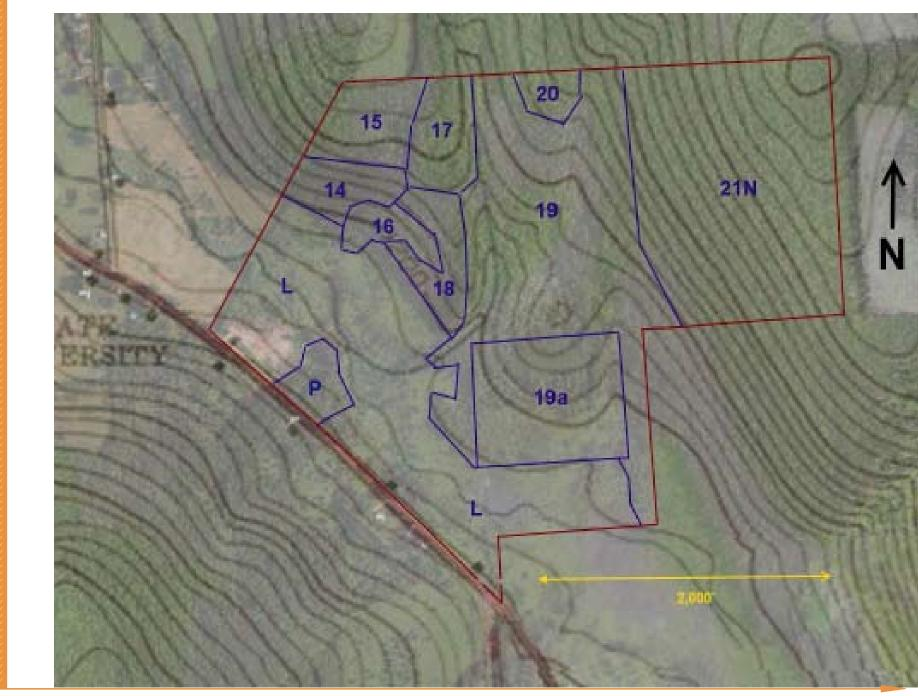
APPENDIX A: PARCEL AND MANAGEMENT UNIT MAPS

CAMPUS PARCEL





HAMILTON STREET NORTH





HAMILTON STREET SOUTH





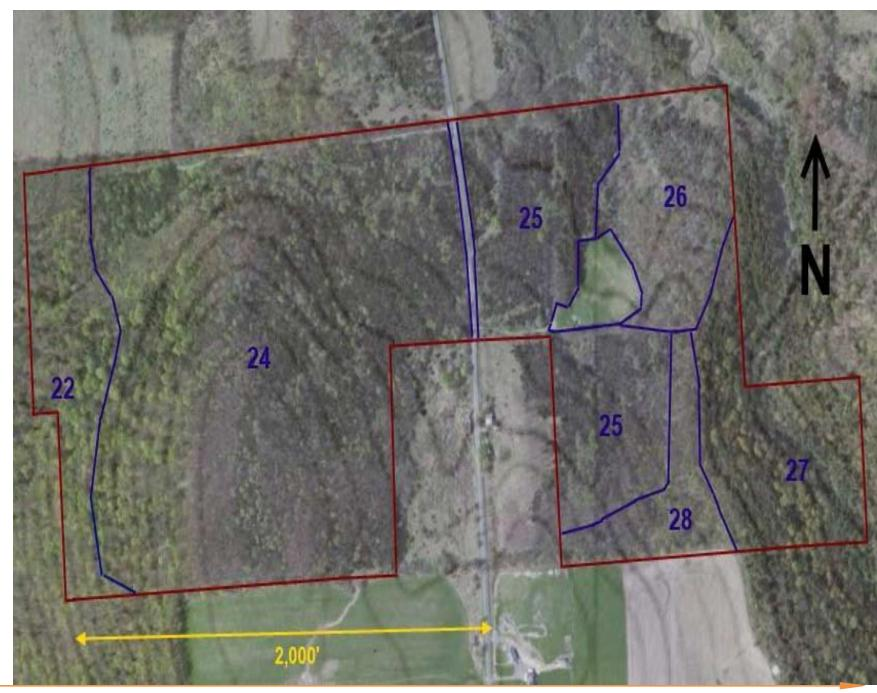






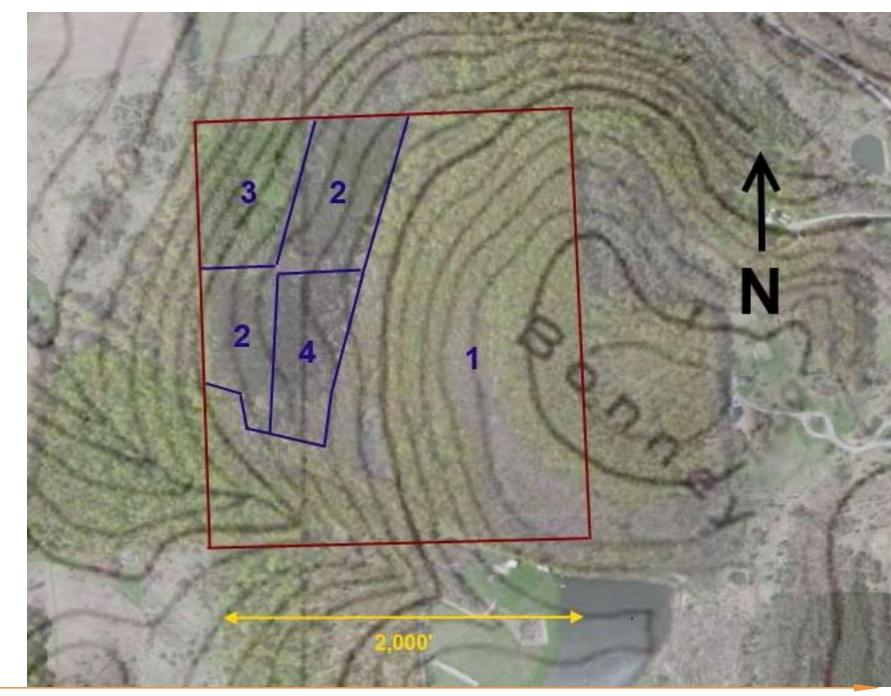


BEATTIE RESERVE





BONNEY HILL





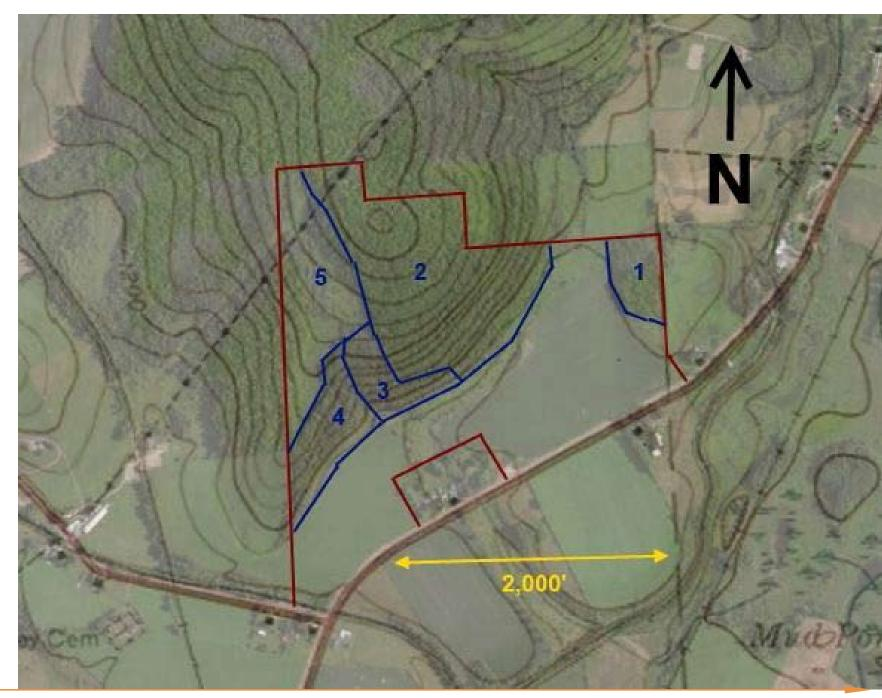








PARKER FARM





BEWKES CENTER





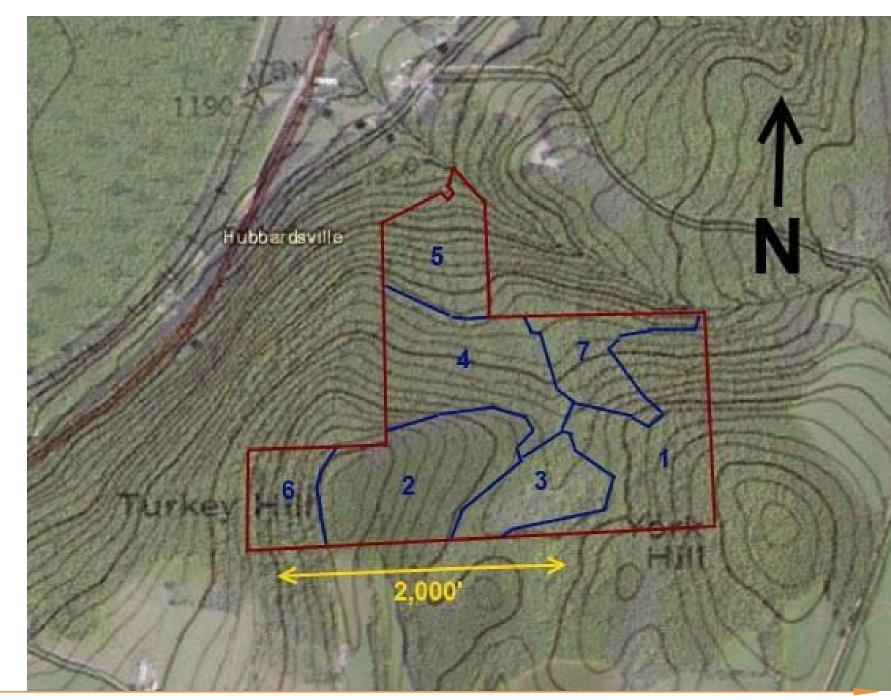


JOHNNYCAKE HILL





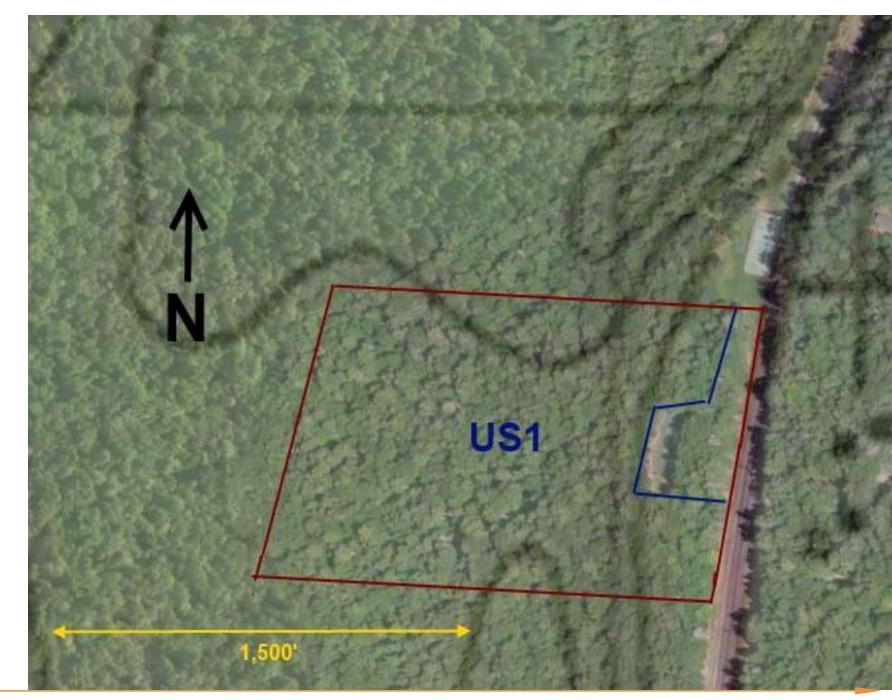
TURKEY HILL













APPENDIX B: SAMPLE PLOT DATA SHEETS

SPECIES CODES

COMMON NAME	CODE	COMMON NAME	CODE	COMMON NAME	CODE
commercial softwood (Other)	OSW	striped maple	STM	cucumbertree	CUC
commercial hardwood (Other)	OHW	red maple	RM	red mulberry	MUL
fir sp.	FIR	silver maple	SVM	eastern hophornbeam	OST
balsam fir	BF	sugar maple	SM	sycamore	AS
Atlantic white cedar	AWC	mountain maple	ММ	balsam poplar	BP
eastern redcedar	ERC	serviceberry	SVB	eastern cottonwood	EC
larch (introduced)	L	yellow birch	YB	bigtooth aspen	BTA
tamarack (native)	TAM	sweet birch	SB	quaking aspen	QA
spruce	S	paper birch	PB	pin cherry	PNC
Norway spruce	NS	gray birch	GB	black cherry	BC
white spruce	WS	American hornbeam/musclewood	AHB	chokecherry	СС
black spruce	BS	bitternut hickory	BH	white oak	WO
red spruce	RS	pignut hickory	PH	swamp white oak	SWO
jack pine	JP	shagbark hickory	SGH	northern pin oak	NPO
spruce pine	SSP	American chestnut	ACN	chestnut oak	со
longleaf pine	LLP	American beech	AB	northern red oak	NRO
red pine	REP	white ash	WA	black oak	BO
eastern white pine	EWP	black ash	BA	black locust	BL
Scotch pine	SCP	green ash	GA	black willow	BWL
Douglas-fir	DF	honeylocust	HL	American mountain ash	AMA
northern white cedar	NWC	American holly	HOL	American basswood	BAS
eastern hemlock	EH	butternut	BUT	American elm	AEL
boxelder	BXM	black walnut	BW	rock elm	REL
black maple	BM	yellow poplar	YP		











	Parcel:	BR	1	Plot ID:	001	Waypoint #	839
	species	DBH		Species	DBH	Species	DBH
1	ws	8,2	31			61	
2	WS	10.1	32			62	
3	WA	3.4	33			63	
4	WS	10.0	34			64	
5	WS	5.6	35		2	65	
6	GPA	15.1	36			66	
7	ws	7.2	37			67	
8	WS	9.4	38			68	
9	AP	8,2	39			69	
0	NS	11.0	40			70	
1	WS	6.2	41			71	
2	NS	14.3	42			72	
3	WA	73	43			73	
4	WA	4.Z	44			74	
5	ws	11.4	45			75	
16	AP	9.8	46			76	
17		-	47			77	
8			48			78	
19			49	Sec		79	
20			50			80	
21			51			81	
22			52			82	
23			53			83	
24			54			84	1
25			55			85	
26			56	1		86	
7			57			87	
18			58	1.		88	
19			59			89	
30			60			90	1
:5:			_				
							4/17/1

P	arcel:	BR		Plot ID:	004	W	aypoint #	854
Spe	cies	DBH		Species	DBH		Species	DBH
ŧ f	H	14.7	31			61		
1	H	18.2	32			62		
	#	17.9	33			63		
	H	17.7	34			64		
E	H	180	35			65		
E	4	19.9	36			66	- Xe. 11	
Ē	4	2016	37			67		
E	H	23.6	38			68		
	18	7,1	39			69		
) 4	18	9.9	40			70		
	48	11.2	41			71		
2 . 4	13	4.7	42			72		
3 4	1B	12.6	43			73		
1	48	7.2	44			74		
	48	10.3	45			75		
5	4B	5.4	46			76		
7	48	9.9	47			77		
3 0	SST	11.5	48			78		
	SH	21.2	49			79		
5		8.5	50			80		
B	C	17.4	51			81		
2 - 6	18	10.8	52	-	11.000	82		
3	4R	11.0	53			83		
	YB	7.6	54			84		
5			55			85		
5			56	÷		86		
7			57			87		
3			58			88		
			59			89		
			60		8	90		

	Parcel:	BR	1	Plot ID:	002	W	aypoint #	853
	Species	DBH	·	Species	DBH	- -	Species	DBH
1	GA	10.1	31			61		
2	FH	3.8	32			62		
3	EH	7.8	33			63		
4	QA	11.0	34			64		
5	EH	61	35			65		
6	EH	7.4	36			66		
7	EH	48	37			67		
8	BC	12.0	38			68		
9	AH	3.0	39			69		
10	AH	4.8	40			70		
11	Be	9.8	41			71		
12	Rus	5.0	42			72		
13	RM	3. Z.	43			73		
14	Be	9.5	44			74		_
15	ON	8,2	45			75		_
16	WA	19.0	46			76		
17	RM	11.8	47			77		
18	BC	14.3	48			78		
19	SM	9.0	49			79		
20	BC	85	50			80		
21	BC	84	51			81		
22	EH	11.9	52			82		
23	Be	14.6	53		5	83		
24	BC	7.5	54			84		
25	04	12.0	55			85		
26	EH	7.3	56			86		
27	EH	4.2	57			87		
28	EH	13,0	58			88		
29	EH	8.0	59			89		
30			60			90		

	Parcel:	BR		Plot ID:	dor	l w	aypoint #	851
	Specles	DBH		Species	DBH	÷	Species	DBH
1	EH	185	31			61		
2	EH	20.6	32			62		
3	EH	14.7	33			63		
4	EH	19.8	34		-	64	2 (A)	
5[EH	19.6	35			65		
6	EH	15,0	36			66	-	
7[4B	14.8	37			67		
в	EH	12,4	38			68		
эľ	EH	11.5	39			69		
٥ſ			40			70		
1			41			71		
2[42			72		
3			43			73		
4			44			74		
5[45			75		
5[46		2	76		
7[47			77	S	
в			48			78		
9[49			79	2	
p[50			80		
1			51			81		
2[52			82		
3[53			83		
4[54			84		
5			55			85	S	
6			56			86		
7[57			87		
в[58		Sec. and	88		
9[59			89		
bĺ			60			90		

	Parcel:	00	1	Plot ID:	003	7 w	avpoint #	83.8
	Species	DBH	· .	Species	DBH		Species	DBH
1	£#	10.9	31		disclosed .	61	- Madadadada	
zŀ	WA	5.7	32			62		
3	4B	86	33			63		
4	48	9.9	34			64		
s	EH	4.3	35			65		
6	WA	7.6	36			66	5	
ł	EH	10,6	37			67		
8	GH7	10,7	38			68		
9	YB	8,6	39			69		
0	EH	13.4	40			70		
1	EH	8./	41			71		
2	E41	3.5	42			72		
3	4B	12.0	43			73		
4	WA	4.2	44			74		
s٢	Shy	83	45			75		
6	Be	6,2	46			76		
7	Shy	11.9	47			77		
8	44	9,0	48			78		
9	WA	15.0	49			79		
0	Say	3,2	50			80		
1	BC	60	51			81		
2	AH	3.1	52			82		
3	48	13,0	53			83		
4	AH	43	54			84		
5	EH	13.0	55			85		
6	EH	10.7	56			86	Sec. 199	
7	4B	8,4	57		N	87	Sec. and	
8	Y.B	10,3	58			88		
9	43	12.2.	59			89		
0	EH	7.8	60			90		

	Parcel:	BR	1	Plot ID:	006	Wa	ypoint #	854
	Species	DBH		Species	DBH		Species	DBH
1	WA	14.9	31			61		
2	WA	6.5	32			62		
3	WA	4.7	33			63		
4	WA	6.3	34			64		
5	witt	3.7	35			65		
6	WA	3.2	36			66		
7	ELM	7.6	37			67		
8	WA	9.4	38			68		
9	WS	6,6	39			69		
0	WA	9.0	40			70		
1	wa	9.3	41			71		
12	WA	14.1	42			72		
13	ELM	5.6	43			73		
4	wm	16.0	44			74		
15	WA	9.3	45			75		1
16	444	60	46			76		
17			47			77		
18			48			78		
19			49			79		
20			50			80		
21			51			81		
22			52			82		
23			53			83		
24			54			84		
25			55			85		
26			56		2	86		
27			57			87		
28			58			88		
29			59			89		





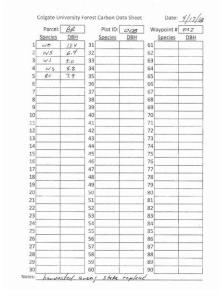






	Parcel:	BR	1	Plot ID:	067	Waypoint	836
	Species	DBH	*	Species	DBH	Species	
1	WS	7.4	31			61	
2	ws	7.5	32			62	
3	45	6.4	33			63	
4	45	11.6	34			64	
5	WS	8.2	35			65	
6	WS	8./	36			66	
7	WS	7.5	37			67	
8	WS	11.5	38			68	
9	WS	5.9	39			69	
10	WS	68	40			70	
11	ws	17	41			71	
12	WHA	13.5	42			72	
13	WA	4.7	43			73	
14	WH	7.5	44			74	
15			45			75	
16			46			76	
17			47			77	-
18			48			78	
19			49			79	
20			50			80	
21			51			81	
22			52			82	
23		(53			83	
24			54			84	
25			55		1	85	
26			56			86	
27			57			87	
28			58			88	
29			59			89	
30			60			90	

	Parcel:	BR	1	Plot ID:	010	w	aypoint #	827
	Species	DBH		Species	DBH	-	Species	DBH
1	WA	10.4	31			61		
2	ØA	9.1	32			62	2	
3	0A	11.8	33			63		
4	Ewr	10.5	34			64		
5	Km	16.2	35			65		
6	RM	5.0	36			66		
7	RM	7.1	37			67		
8	Ruy	4.1	38			68		
9	Rm	7,5	39			69		
0	RM	11.6	40			70	A	
1			41			71		
2			42			72		
.3			43			73		
14			44			74		
15			45		-	75	· · · · · · ·	
6			46			76		
7			47			77	÷	
.8			48			78		
19			49			79		
0			50			80		
21			51			81		1
22			52			82		
23			53			83		
24			54			84		
25			55			85		
26			56			86		
27			57			87		
28			58			88		1
29			59			89		
30			60			90		



	Parcel:	BR	1	Plot ID:	011] w	aypoint #	823
	Species	DBH	÷	Species	DBH	-	Species	DBH
1	AB	5.6	31			61		
2	AB	3.6	32			62		
3	AB	63	33			63		
4	AB	16.7	34			64		
5	AB	7.0	35			65		
6	RM	17.7	36			66		
7	EH	4.2	37			67		
8	EH	5.4	38			68		
9	EH	24.8	39			69		
0	SM	Z3.8	40			70		
1	54	13.8	41			71		
2	SM	162.	42			72		
3	AB	5.9	43	Second Second		73		
4	AB	15.2	44			74	6. · · · · · · · ·	
5	AB	14.0	45			75		
6	EH	4.6	46	Sec. 1	Contraction (1)	76		
7	EH	6.0	47			77	•	
8	EH	5.4	48			78	*	
9		and a second	49			79		
0			50			80		
1			51			81		
2			52			82		
3			53			83		
4			54		_	84		
5			55			85		
6			56			86		
7			57			87		
8			58		1.4.1	88		
9			59		10	89		
0			60			90		

Parcel: BR	Plot ID	009	Waypoint # 82
Species DB		DBH	Species DBI
1	31	1 1	61
2	32		62
3	33		63
4	34		64
5	35		65
6	36		66
7	37		67
8	38		68
9	39		69
10	40		70
11	41		71
12	42		72
13	43		73
14	44		74
15	45		75
16	46		76
17	47		77
18	48		78
19	49		79
20	50		80
21	51	1.000	81
22	52		82
23	53		83
24	54	1	84
25	55		85
26	56		86
27	57		87
28	58		88
30	59 60		89 90

	Parcel:	BR	Plot	ID: 012	Way	/point #	82.6
	Species	DBH	Speci	ies DBH	-	pecies	DBH
1	ĒH	17.2	31		61		
2	514	16,2	32		62		
3	514	8.9	33		63		
4	w#	4.5	34		64		
5	NA	19.6	35		65		
6	WA	8.0	36		66		
7	OST	5.7	37		67		
8	WA	22.9	38		68		
9	SB	63	39		69		
10	54	20,8	40		70		
11	AB	48	41		71		
12			42		72		
13			43		73		
14			44		74		
15			45		75		
16			46		76		
17			47		77		
18			48		78		
19			49		79		
20			50		80		
21			51		81		
22			52		82		
23			53		83		
24			54		84		
25			55		85		
26			56		86		
27			57		87		
28			58		88		
29			59		89		
30			60		90		











	Parcel:	BR		Plot ID:	013] w	aypoint #	BZY
	Species	DBH		Species	DBH	1	Species	DBH
1	AB	4.6	31	ĒΗ	12.7	61		
2	EH	4.3	32			62		
3	BC	16.0	33		3	63	1	
4	EH	8.7	34		1.1	64	4 C C	
5	SM	8,4	35			65		
6	AB	8.0	36			66		
7	SM	65	37	2.76		67		
8	RM	145	38		1	68		
9	RM	15.4	39	·	2.2	69		
0	EH	10,0	40			70		
1	58	11,2	41	1		71		
2	BC	12.1	42			72		
3	541	5.0	43		1	73		
4	SM	3.8	44		1.11	74		
5	EH	24.2	45		10.000	75		
6	Sig	7,2	46		See How	76		
7	SM	7.8	47			77		
8	OA	16.4	48			78	1. I	
9	48	12.0	49	1		79		1
0	EH	4.6	50			80		
1	EH	123	51		1.1.1.1.1.	81		
2	AB	512	52			82		
3	54	13,8	53			83		
4	SM	10,8	54			84		
5	EH	7.6	55	1.1.1		85		
6	FH	6.8	56			86		
7	RM	24.4	57			87		
8	EH	12.4	58	5		88		
9	EH	8,2	59			89		
0	ĒH	7.4	60			90		

	Parcel:	BR	ľ	Plot ID:	016	Waypo	oint #	82.9
	Species	DBH	1	Species	DBH	Spe	cles	DBH
1	WA	9.0	31			61	1	2
2	WA	5.2	32			62		
3	WA	3.1	33			63		
4	WA	3.7	34			64		
5	WA	12.4	35			65		
6	WA	3.0	36			66		1
7	WM	7.8	37	S		67		
8	WA	50	38			68		
9	wA	16,1	39			69		
10	~4	5.6	40			70		
11	· WA	13.5	41	C		71		
12	WA	31	42			72		
13	WA	42	43			73		
14	WA	9.0	44			74		
15	W#	8.4	45			75		
16	WA	5.8	46			76	1	
17	WS	lag	47	1	110.0	77		
18	WA	14,2	48			78		
19	WA	44	. 49		1	79		
20	WA	74	50			80		
21	WA	9.5	51	1		81		
22	was .	12,1	52			82		1.
23			53			83		
24			54			84		
25			55			85		
26		E.c.	56	S		86		
27		1	57			87		1
28			58			88	1	
29			59			89		
30			60			90		

	Parcel:	BR	1	Plot ID:	014	W	aypoint #	853
	Species	DBH		Species	DBH	- -	Species	DBH
1	SM	24.5	31			61		
2	OST	64	32			62		
3	BC	8.3	33			63		
4	54	18.7	34			64		
5	194	16.4	35			65		
6	RM	15.8	36			66		· · · · ·
7	WA	3,z	37			67		
8	AB	4.3	38			68		
9	58	75	39			69		
10	SM	30,9	40			70		
11	WA	5.3	41			71		
12	WA	4.4	42			72		
13	OST	5.6	43			73		
14	OST	4.6	44		1	74		
15	WA	3.2	45			75		
16	with	7.7	46			76		
17	WA	6.0	47			77		
18	WA	5.6	48			78		
19	WA	7.0	49			79		
20	WA	4.0	50			80		
21	TH	16.6	51			81		
22	SHI	235	52			182		
23	BC	8.3	53			83		
24	720	3.3	54			84		
25			55			85		
26			56			86	C	
27			57			87		
28			58	1		88		
29			59			89		
30			60			90		

	Parcel:	BR	1	Plot ID:	017	Waypoint #	823
	Species	DBH	÷	Species	DBH	Species	DBH
1	El-1	17.7	31			61	
2	ΦA	12.0	32			62	
3	EH	58	33			63	
4	WR	18,4	34			64	
5	EH	161	35			65	
6	EH	13.5	36			66	
7	EH	13.8	37			67	
8	EH	9.2	38			68	
9	EH	14.0	39			69	
10	EH	17.5	40			70	
11	APA	25.2	41			71	
12	46	4.6	42	*		72	
3	SB	4.2	43			73	
4	EH	12,5	44	1. 2. 1.		74	
5	EH	14.5	45			75	
6	EH	19.7	46			76	
17	EH	17.2	47			77	
18	EH	. 82	48			78	
19	SM	10.6	49			79	
0	EH	7.4	50			80	
1	EH	19.4	51			81	
2			52			82	
3			53			83	
4		31	54	1		84	
15			65			85	
6			56			86	
27			57	1	1.	87	
28			58		1.2.2.1.1	88	
29			59			89	
0			60			90	

	Parcel:	BR	1	Plot ID:	015] w	aypoint #	831
	Species	DBH		Species	DBH		Species	DBH
1	NA	7.7	31	SM	8.2	61		
2	WA	5.4	32	WA	8.8	62		
3	WA	83	33	WA	8.0	63		
4	WA	4.9	34	WA	5.2	64		
5	wA	8,5	35	544	7.2	65		
6	WA	9.7	36	RM	11.4	66		
7	WA	12.7	37	WA	4.6	67		
8	WA	4.0	38	WA	120	68		
9	WA	13,1	39	WA	3,0	69		
10	SM	5.1	40	WA	10.5	70		
11	WA	11.9	41			71		
12	54	3.7	42			72		
13	SM	6.6	43			73		
14	WA	5.3	44			74		
15	SM	3.5	45			75		
16	WA	6.6	46			76		
17	RM	4.5	47			77		
18	SM	3.8	48			78		
19	WA	5.1	49			79		
20	WA	8,7	50			80		
21	WA	11.0	51			81		
22	WA	59	52			82		1.000
23	WA	11.6	53			83		
24	WA	10.7	54			84		Joseph Land
25	WA	4.0	55		1	85		
26	514	7.8	56			86	10 Con-	- 35
27	WA	9.0	57		1911-0-33	87		
28	514	7.0	58			88		
29	WA	4.5	59			89		
30	WA	67	60	replac		90	Laure Press	

	Parcel:	BR	٦.	Plot ID:	010] w	aypoint #	820
	Species	DBH		Species	DBH	_	Species	DBH
1	av A	7.7	31	- interest		61		distant.
2	wat	5.2	32			62		
3	WA	15.9	33			63		
4	WA	85	34			64	10.00	
5	WK1	81	35		-	65		
6	WA	8:0	36			66		
7	WS	9.6	37			67		
8	WA	13,8	38			68		
9	WA	19.1	39			69		-
10	WH.	20	40			70		
11	WA	3.9	41		1	71		
12	WA	4.6	42			72		
13	WA	6.2	43	à	1	73		
14	SM	7.8	44			74		
15	WA	77	45	-	-	75		
16	WA	11.0	46			76		
17			47			77		
18			48			78		
19			49			79		
20			50			80		
21			51			81		0.00
22			52			82		
23			53			83		
24			54			84		
25			55			85		
26		10.00	56			86		1000
27			57			87		
28			58			88		
29			59			89		
30	3		60			90		











Not

	Parcel:	BR	7	Plot ID:	019] wa	ypoint #	831
	Species	DBH	_	Species	DBH		Species	DBH
1	WA	147	31			61		- Contract
2	WA	14.8	32			62		
3	WA	9.3	33			63		
4	WA	13,8	34			64		
5	WA	7.7	35			65		
6	WA	12,0	36			66		
7	WA	10,8	37			67		
8	WA	134	38			68		-
9	WM	150	39			69		
0	WA	9,6	40			70		1111
1	AP	93	41			71		-
2	WA	15.3	42			72		12010
3	WH	8.7	43			73		
4			44			74		
5			45			75		
6			46			76		
7			47			77		
В			48			78		
9			49			79		
			50			80		
L			51			81		
2			52			82		
8			53			83		
			54			84		
			55			85		
			56			86		
			57			87		-
			58			88		
			59			89		
C			60			90		

Parcel:	BR		Plot ID:	081	W	aypoint #	837
Species	DBH		Species	DBH		Species	DBH
EH	13.9	31			61		
AH	3.3	32			62		
WA	3.5	33			63		
FH	5.2	34			64		
WHA	43	35		II	65		
HAW	4.7	36			66		
EH	10,5	37		5	67		
QH	6.6	38			68		
RM	11.4	39			69		
NS	3.9	40			70		
HAW	4.8	41			71		
NP	4.3	42			72		
AH	3,3	43			73		
QA	93	44			74		
BC	4.0	45			75		
BC	8,9	46			76		
BC.	5.4	47			77		
AP	4.9	48			78		
BC	9.1	49			79		
AH	5,3	50			80		
RM	6.5	51			81		
Q.M	10.6	52			82		
QA	10.6	53			83		
Stay	4.4	54			84	-	
HAW	3,1	55			85		
AP	3,2	56			86		
		57			87		
a comencia		58			88		
		59			89		
		60			90		

	Parcel:	BR		Plot ID:	020	W	aypoint #	835
	Species	DBH		Species	DBH	1	Species	DB
1	WA	7,3	31			61		- control
2	WA	11,0	32			62		1
3	WA	9.9	33			63		1
4	HAW	7.2	34			64		
5	HAW	6.8	35			65		
6	HAW	7,0	36			66		
7			37			67		
8			38			68		
9			39			69		
10			40			70		-
11			41			71		
12			42			72		
13			43			73		1000
14			44			74		
15			45			75		0.000
16			46			76		
17			47			77		-
18			48			78		
19			49			79		
20			50			80		
21			51			81		
22			52			82		-
23			53			83		
24			54	1		84		1
25			55			85	1	
26			56			86		
27			57			87		
8			58			88		
29			59			89		
30			60			90		

	Parcel:	BH		Plot ID:	069	Waypoint #	865
	Species	DBH		Species	DBH	Species	DBH
1[SM	4.5	31	-		61	
2	SM	8.6	32			62	
3[SM	6.6	33			63	
4[Sus	10.2	34			64	
5	SH	4.5	35			65	0
5	Sm	13.4	36			66	
7[SAS	60	37			67	
вГ	SAY	89	38			68	
эľ	Su	6.4	39			69	S
p[Sug	8.0	40			70	
ıľ	Sm	11.2	41			71	
2	5m	8.2	42			72	
3	Sug	9.9	43			73	1
4	Sm	7.9	44			74	
5	Sm	9.8	45			75	0
5	Sky	10.5	46			76	
7	Suy	12.0	47			77	
в[544	6.9	48			78	
эſ	Say	5.7	49			79	
5ľ	Sm	11.2	50			80	
1	Sty	13.3	51			81	
2[54	10.4	52			82	
3[Su	5.0	53			83	
4[Sm	83	54			84	1
5[54	5.9	55			85	
5[057	3.2	56			86	
7	Sm	114	57			87	14
3	Suy	4.Z	58			88	
»[Suy	8.6	59			89	
Ъľ			60			90	

	Parcel:	BR		Plot ID:	021	V	Vaypoint #	875
	Species	DBH		Species	DBH		Species	DBH
1	MM	9.0	31			61		
2	WA	12.0	32			62		
3	WA	9.6	33			63		
4	us	7,2	34			64		
5	wn	8.3	35			65		
6	WA	4.5	36			66		
7	QA	10.4	37			67		
8	WA	10.3	38			68		
9			39			69		1.00
10			40			70		
11		1	41			71		
12			42			72		
13			43			73		1.00
14			44			74		
15		_	45			75		
16			46			76		
17			47			77		
18			48		1	78		
19			49			79		
20			50			80		1000
21			51			81		
22			52			82		0.000
23			53			83		-
4			54			84		
5			55			85	1.0.0	11.11
26			56			86		
7			57			87		10000
8			58			88		
9			59			89		102101
0			60			90		
s:	Stake 1	MISSING ?	repla	ed; her	wet ar			

	Parcel:	84		Plot ID:	070	Wa	ypoint #	866
	Species	DBH		Species	DBH		Species	DBH
1	REP	7.8	31	WA	13.8	61		
2[REP	12.3	32	5m	7,2	62		
3	REP	11.0	33	nn	17.4	63		
4	KEP	10.4	34	Sm	6.7	64		
5[REP	10.4	35	SM	3.0	65		
6	KEP	120	36	SM	5,6	66		
7	REP	7.3	37	SM	3,0	67		
8	REP	6.4	38	SM	3,1	68		
9	REP	11.7	39	514	3.0	69		
0	REP	8.1	40			70		
1	REP	10.3	41			71		
2	REP	11.3	42			72		
3	REP	11.9	43			73		
4	REP	12.5	44			74		
5[25		45			75		
6	in	-	46			76		
7	cie.		47		-	77		
8	250		48			78		
9			49			79		
0			50		Sector 1	80	22.001	
1			51			81		
2			52			82		
3			53			83		
4			54			84		
5			55		is and	85		
6			56			86		
7			57		1	87		
8	and the		58			88		
9			59 60			89 90		







	Parcel:	BH		Plot ID:	67/	Waypoint #	867
	Species	DBH		Species	DBH	Species	DBH
۱ſ	WS	1.8	31	WA	10.6	61	
2	45	108	32	Ar	6.6	62	
3	uk	13.0	33	AP	7.4	63	
4	WS	8.5	34			64	
5	WS	10.4	35			65	
6	WS	8.8	36			66	
7	4/5	9,6	37			67	
В	WS	12.3	38			68	
9	WS	9.2	39			69	
0	WS.	10.0	40	Constant Constant		70	
1	WS	9.5	41			71 72	
2	his	7.7	42	10-22-22-2		73	
3	WS	8.1	43	1		74	
4	WS	9.0	44			75	
5	- 45	6.5	45	-		76	
6	WS	9.0	40			77	
8			48			78	
9		-	49			79	
0			50		1	80	
1			51			81	
2	1.1.1.1.1		52			82	
23			53			83	
24	1		54			84	
25	1		55			85	
26			56			86	
27			57			87	
28	1		58			88	
29		in the second	59	in the second		89	
		te mas	60	· reset		90	
		te mar	-				
es:		hiversity Fo	377	· reset	ata Sheet		4/24/2
es:	」 Colgate Ur	iversity Fo	377	Carbon D			
25:	」 Colgate Ur Parcel:[niversity Fo	377	· reset	ata Sheet 079 DBH	Date:	<u>Ч/24/8</u> Е7д ДВН
(、 Colgate Ur Parcel: Species	niversity Fo BH DBH	377	Carbon D	074	Date:	870
25: (」 Colgate Ur Parcel:[BH DBH 12.4	orest	Carbon D	074	Date: Waypoint # <u>Species</u>	870
25: C	Star Colgate Un Parcel: Species SM SM SM	DBH 12.4 7.4	31 32 33	Carbon D	074	Date: Waypoint # 5 <u>pecies</u> 61 62 63	870
25: C	ンオン Colgate Ur Parcel: Species SM	BH DBH 12.4	31 32 33 34	Carbon D	074	Date: Waypoint # <u>Species</u> 61 62 63 64	870
25: C	Star Colgate Un Parcel: Species SM Sm Sng	12.4 12.4 7.4 7.4 13.6 8.1 9.4	31 32 33 34 35	Carbon D	074	Date: Waypoint # <u>Species</u> 61 62 63 64 64 65	870
1 2 3 4 5 6	Sty Colgate Ur Parcel: Species SM SM SM SM SM	12.4 12.4 7.4 13.6 8.1	31 32 33 34 35 36	Carbon D	074	Date: Waypoint # <u>Species</u> 61 62 63 64 65 65 66	870
25: C 1 2 3 4 5 6 7	Star Colgate Ur Parcel: Species Sm Sm Sm Sm Sm Sm Sm Sm Sm	12.4 12.4 7.4 7.4 13.6 8.1 9.4	31 32 33 34 35 36 37	Carbon D	074	Date: Waypoint # 5pecies 61 62 63 64 65 66 66 66 67	870
25: C 1 2 3 4 5 6 7 8	Star Colgate Ur Parcel: Smo Smy Smy Smy Smy Smy Smy Smy Smy Smy Smy	niversity Fo BH 12. 4 7. 4 13. 8. 1. 9. 4 7. 9	31 32 33 34 35 36 37 38	Carbon D	074	Date: Waypoint # Species 61 62 63 64 65 66 65 66 67 68	870
25: 1 2 3 4 5 7 8 9	Str. Solgate Ur Parcel: Species Sm Sm Sm Sm Sm Sm Sm Sm Sm Sm	niversity Fo BH 12. 4 7. 4 7. 9 7. 9 7. 9 7. 9 7. 9 7. 9 7. 9 7. 9	31 32 33 34 35 36 37 38 39	Carbon D	074	Date: Waypoint # <u>Species</u> 61 62 63 64 65 65 66 67 68 69	870
1 2 3 4 5 6 7 8 9 0	Str. Colgate Ur Parcel: Species Smy Smy Smy Smy Smy Smy Smy Smy	12.4 12.4 12.4 13.6 13.6 13.6 13.6 13.7 13.5 13.7 10.5 8.7	31 32 33 34 35 36 37 38 39 40	Carbon D	074	Date: Waypoint # Species 61 62 63 64 65 66 66 66 67 68 69 70	870
23 1 2 3 4 5 6 7 8 9 0 1	Str. Colgate Ur Parcel: Species Smy Smy Smy Smy Smy Smy Smy Smy	Niversity FC BH 12, 4 7, 4 12, 4 7, 9 13, 7 14, 3 14, 3 14, 3 14, 3 14, 3 14, 3 14, 3 14, 3 14, 3 14, 4 14, 14, 14 14, 14, 14 14, 14, 14 14, 14, 14 14, 14, 14 14, 14, 14 14, 14, 14, 14 14, 14, 14, 14, 14, 14, 14, 14, 14, 14,	31 32 33 34 35 36 37 38 39 40 41	Carbon D	074	Date: Waypoint # <u>Species</u> 61 62 63 64 65 65 66 65 68 69 70 71	870
1 2 3 4 5 6 7 8 9 0 1 2	Str. Colgate Ur Parcel: Smo Smy Smy Smy Smy Smy Smy Smy Smy	BH DBH 12.4 2.4 7.9 13.4 8.1 7.9 15.5 13.7 10.5 8.7 10.5 8.7 10.5 8.7 10.5 8.7 10.5 8.7 10.5 8.7 10.5 8.7 10.5 8.7 10.5 10.	31 32 33 34 35 36 37 38 39 40 41 42	Carbon D	074	Date: Species 61 62 63 64 65 66 66 66 66 70 70 71 72	870
23: 1 2 3 4 5 6 7 8 9 0 1 2 3	Str. Solgate Un Parcel: Smg Smg Smg Smg Smg Smg Smg Smg	Niversity Fo BH 12.4 7.4 7.4 7.9 13.6 8.1 7.9 16.3 8.7 7.8 10.5 8.7 7.8 10.5 10.	31 32 33 34 35 36 37 38 39 40 41 42 43	Carbon D	074	Date: Species 51 52 53 54 55 56 56 56 56 57 58 59 70 71 72 73 73	870
1 2 3 4 5 6 7 8 9 0 1 2 3 4	Str. Colgate Ur Parcel: Star Sta	12.2 BH 12.4 7.4 13.4 8.4 7.9 16.3 10.5 10.5 1.2 10.5 1.2 1.2 1.2 1.2 1.2 1.2 1.2 1.2	31 32 33 34 35 36 37 38 39 40 41 42 43 44	Carbon D	074	Date: Species 61 62 63 66 66 66 66 66 66 77 72 73 74 74	870
1 2 3 4 5 6 7 8 9 0 1 2 3 4 5	Str. Str. Supecies Star Str. St	1/2.9 1/2.9 1/2.9 1/2.9 1/2.9 1/2.9 1/2.7 1/2.7 1/2.2 1/2.2 1/2.2 1/2.4 1/2.2 1/2.4 1/2.2 1/2.4 1/2.2 1/2.4 1/2.4 1/2.4 1/2.4 1/2.4 1/2.4 1/2.9 1/2.7 1/2.8 1/2.7 1/2.8 1/2.7 1/2.8 1/2.7 1/2.8 1/2.7 1/2.8 1/2.7 1/2.8 1/2.7 1/2.8 1/2.7 1/2.8 1/2.7 1/2.8 1/2.7 1/2.8 1/2.7 1/2.8 1/2.7 1/2.8 1/2.7 1/2.8 1/	31 32 33 34 35 36 37 38 39 40 41 42 43 44 45	Carbon D	074	Date: Species 51 52 53 54 55 56 56 56 56 57 58 59 70 71 72 73 73	870
	Str. Str. Solgate Ur Parcel: Species SM SM SM SM SM SM SM SM SM SM	12.4 BH DBH 12.4 7.9 15.6 8.7 7.9 16.5 8.7 7.8 10.5 8.7 7.8 10.5 10.5 10.5 10.5 10.5 11.8 17.1 11.0 17.2	31 32 33 34 35 36 37 38 39 40 41 42 43 44 45 46	Carbon D	074	Date: Waypoint # <u>Species</u> 61 62 63 64 65 66 66 66 69 90 70 72 73 73 75	870
	SA Colgate Ur Parcel: Species SM SM SM SM SM SM SM SM SM SM SM SM SM	Niversity FC B # 1 DBH 12, 4 7, 9 13, 4 13, 7 13, 7 13, 7 13, 7 13, 7 13, 7 14, 8 12, 2 14, 1 12, 2 14, 1 12, 2 14, 1 16, 9 16, 9 17, 9 17, 9 18, 8 18, 7 18, 7 19, 7	31 32 33 34 35 36 37 38 39 40 41 42 43 44 45 46 47	Carbon D	074	Date: Species 61 62 63 65 66 66 66 66 70 72 73 73 74 76 76	870
22 1 1 1 2 3 4 5 6 1 2 3 4 5 6 1 7 8 9 9 0 1 2 3 4 5 5 6 1 7 8 9 9 0 1 1 1 1 1 1 1 1 1 1 1 1 1	Step Colgate Ur Parcel: Species Star Star Star Star Star Star Star Star	Niversity FC BH DBH 12.4 2.4 2.4 2.9 12.6 8.1 8.4 7.9 16.3 10.5 8.7 7.8 10.5 8.7 10.5 12.2 12.4 14.1 11.0 14.9 16.9 17.9 16.9 17.9	31 32 33 34 35 36 37 38 39 40 41 42 43 44 45 46	Carbon D	074	Date: Waypoint # Species 61 62 63 64 65 65 66 66 66 77 72 77 77 77 77 77 77	870
2 1 1 2 3 4 5 6 7 7 8 9 9 0 1 2 3 4 5 6 7 7 8 9 9 0 1 2 3 4 5 6 7 7 8 9 9 0 1 1 1 1 1 1 1 1 1 1 1 1 1	Str. Species Smarcel:	Niversity Fo BH DBH 12.4 7.4 13.6 8.1 7.8 16.3 16.3 10.7 7.8 10.7 7.8 10.7 10.2 11.8 17.2 19.1 11.0 10.9 10.9 10.4	31 32 33 34 35 36 37 38 39 40 41 42 43 44 45 46 47 48 49	Carbon D	074	Date: Waypoint # Species 62 63 64 65 66 66 66 69 70 72 73 74 75 75 78 78	870
2233 1 1 1 2 3 4 4 5 6 6 7 7 8 9 9 0 1 1 2 3 4 4 5 6 6 7 7 8 9 9 0 1 1 1 1 2 3 4 4 5 5 6 6 7 7 8 9 9 0 1 1 1 1 1 1 1 1 1 1 1 1 1	Star Parcel: Species Star Star Star Star Star Star Star Star	11 June 1	31 32 33 34 35 36 37 38 39 40 41 42 43 44 45 46 47 48	Carbon D	074	Date:: Waypoint # Species 61 62 63 64 65 66 66 66 66 70 71 72 73 74 75 76 77 78 79 79	870
22 1 1 2 3 4 5 6 9 9 0 1 2 3 4 5 6 1 7 1 8 9 9 0 1 1 2 3 4 5 5 6 1 7 7 8 9 9 0 1 1 1 1 1 1 1 1 1 1 1 1 1	Sthe Parcel: Species Star Star Star Star Star Star Star Star	Bt DB 12, 4 7, 4 7, 4 13, 2 14, 3 14, 3 14, 3 14, 3 14, 3 14, 3 14, 2 14,	31 32 33 34 35 36 37 38 39 40 41 42 43 44 45 46 47 48 49 50	Carbon D. Piot ID: Species	074	Date: Waypoint # Species 61 62 63 64 65 66 66 66 66 70 71 72 73 73 75 77 77 78 77 78 80 81 82 82 82 82 82 83 83 83 84 85 85 85 85 85 85 85 85 85 85	870
223 1 1 1 2 3 4 4 5 6 6 7 8 9 9 0 1 2 3 4 4 5 6 6 7 8 9 9 0 1 2 3 4 4 5 5 6 7 7 8 9 9 0 1 2 1 1 1 1 1 1 1 1 1 1 1 1 1	Star Parcel: Species Star Star Star Star Star Star Star Star	11 June 1	31 32 33 34 35 36 37 38 39 40 41 42 43 44 45 46 47 48 40 50 51 52 53	Carbon D. Plot ID: Species	074	Date: Species 51 52 54 55 56 56 57 56 57 56 57 77 73 73 74 75 77 77 73 76 77 78 78 78 88 88 88 82 83 83 83 83 83 83 83 83 83 83	870
30 (C)	Stry Solgate UI Parceli: Species Stry Stry Stry Stry Stry Stry Stry Stry	841 DBH 12.4 13.4 14.4 14.4 14.4 14.2 14.2 16.2 16.2 16.2 17.2 16.2 17.2 16.2 17.2 16.2 17.4 16.2 17.2 16.2 17.2 16.2 17.2 16.2 16.2 17.2 16.2 16.2 17.2 17.2 16.2 17	31 32 33 34 35 36 37 38 39 40 41 42 43 44 45 40 41 42 43 44 45 50 51 52	Carbon D. Piot ID: Species	074	Date: Waypoint # Species 61 62 63 64 65 66 66 66 66 70 71 72 73 73 75 77 77 78 77 78 80 81 82 82 82 82 82 83 83 83 84 85 85 85 85 85 85 85 85 85 85	870

89 90

	Parcel:	BH	1	Plot ID:	072	Waypoint #	86
	Species	DBH	1	Species	DBH	Species	DBH
1	REP	9.9	31	WA	10,5	61	001
2	REP	10,2	32	BC	23,4	62	
3	REP	9,4	33		3.2	63	
4		9.9	34	SM	5.2	64	-
5	REP		35			65	
6	REP	8.3	36			66	
7	REP	8.3	37		-	67	
8	REP	10.3	38			68	
9	KEP	7.3	39			69	
0	REP	9.5	40			70	
1	REP	10.0	1 3 3				
	KEP	6.7_	41			71	
2	REP	9.9	42			72	-
3	REP	7.0	43			73	
4	REP	10.1	44			74	
5	REP	9.7	45			75	
6	KEP	7.5	46		and the second	76	
7	REP	2.4	47			77	
8	REP	9.0	48			78	
9		8.4	49			79	
0	RER	10.6	50			80	
1	REP	10.1	51			81	
2	REP	13.8	52			82	
3	REP	9.6	53			83	
4	REP	10.4	54			84	
5	REP	8,0	55			85	1
6	REP	9.5	56			86	1
7	REP	128	57			87	3
8	, lines.		58			88	
9	17		59			89	
oi	12.	20	60			90	
	stal				had		
5:		Iniversity F	orest	: Carbon D		Date:	4/24
5.	Colgate U Parcel:	BH	orest	Plot ID:	ata Sheet	Waypoint #	
52	Colgate U Parcel: <u>Species</u>]		ata Sheet	Waypoint #	87
1	Colgate U Parcel:	BH]] 31	Plot ID:	ata Sheet	Waypoint # <u>Species</u> 61	87
1	Colgate U Parcel: <u>Species</u>	BH DBH	31 32	Plot ID:	ata Sheet	Waypoint # Species 61 62	87
5:	Colgate U Parcel: Species 5M	BH DBH 135	31 32 33	Plot ID:	ata Sheet	Waypoint # Species 61 62 63	87
1 2 3 4	Colgate U Parcel: <u>Species</u> <i>Sm</i>	BH DBH 13.5 11.9	31 32 33 34	Plot ID:	ata Sheet	Waypoint # <u>Species</u> 61 62 63 64	87
1 2 3	Colgate U Parcel: Species Sm Sm Sm	BH <u>DBH</u> 13.5 11.9 2.4,D 8.4	31 32 33	Plot ID:	ata Sheet	Waypoint # Species 61 62 63 64 65	87
1 2 3 4	Colgate U Parcel: Species Sm Sm Sm Sm Sm	BH DBH 13.5 11.9 2.4.0	31 32 33 34	Plot ID:	ata Sheet	Waypoint # <u>Species</u> 61 62 63 64	87
1 2 3 4 5	Colgate U Parcel: Species Sm Sm Sm Sm Sm	BH <u>DBH</u> 13.5 11.9 2.4.0 8.4 10.3	31 32 33 34 35	Plot ID:	ata Sheet	Waypoint # Species 61 62 63 64 65	87
1 2 3 4 5 6	Colgate U Parcel: Species Sm Sm Sm Sm Sm Sm Sm	BH <u>DBH</u> 13.5 11.9 24.0 8.4 10.3 23.4	31 32 33 34 35 36	Plot ID:	ata Sheet	Waypoint # Species 61 62 63 64 65 66	87
1 2 3 4 5 6 7	Colgate U Parcel: SM SM SM SM SM SM SM SM SM SM	BH <u>DBH</u> 13.5 11.9 2.4 10.3 2.54 10.3 2.54 E.0 20.0	31 32 33 34 35 36 37	Plot ID:	ata Sheet	Waypoint # 5pecies 61 62 63 64 65 66 67	87
1 2 3 4 5 6 7 8	Colgate U Parcel: Species Sm Sm Sm Sm Sm Sm Sm Sm Sm Sm	BH <u>DBH</u> 13.5 11.9 24.0 8.4 10.3 23.4 8.0 20.0 14.1	31 32 33 34 35 36 37 38	Plot ID:	ata Sheet	Waypoint # Species 61 62 63 64 65 66 67 68	
123456789	Colgate U Parcel: Species Sm Sm Sm Sm Sm Sm Sm Sm Sm Sm Sm	BH <u>DBH</u> 135 11.9 24.0 8.4 10.3 23.4 8.0 20.0 14.1 3.0	31 32 33 34 35 36 37 38 39	Plot ID:	ata Sheet	Waypoint # Species 61 62 63 64 65 66 67 68 69	87
1 2 3 4 5 6 7 8 9 0	Colgate U Parcel: Stry Stry Stry Stry Stry Stry Stry Stry	BH <u>JBH</u> <u>135</u> <u>119</u> 24,0 84 <u>103</u> 23,4 <u>200</u> <u>14,1</u> <u>3.0</u> <u>126</u>	31 32 33 34 35 36 37 38 39 40	Plot ID:	ata Sheet	Waypoint # Species 61 62 63 63 64 65 66 67 68 69 70	87
1 2 3 4 5 6 7 8 9 0 1	Colgate U Parcel: Species Sm Sm Sm Sm Sm Sm Sm Sm Sm Sm Sm	BH <u>DBH</u> 135 11.9 24.0 8.4 10.3 23.4 8.0 20.0 14.1 3.0	31 32 33 34 35 36 37 38 39 40 41	Plot ID:	ata Sheet	Waypoint # Species 61 62 63 64 65 66 67 68 69 70 71	87

52

59 60

89 90

Notes

	Parcel:	BH		Plot ID:	073	w	aypoint #	868
-	species	DBH		Species	DBH		Species	DBH
1	WA	143	31			61		
2	4	18.6	32			62		
3	Br	16.6	33			63		
4	4	103	34			64		
5	4	8,0	35			65		
6	L	9.0	36			66		
7	SVB	45	37			67		
8	2	9.7	38			68		(
9	L	6.8	39	÷		69		
0	4	14.9	40			70		
1	L	7.8	41			71		
12	4	15.6	42			72		
13	1	12,0	43			73		
4	1	13.0	44			74		
15	1	9.4	45			75		
16	Z	18.6	46			76		
17	4	7.7	47			77		
18	4	8.6	48			78		
19	4	12.6	49			79		
20	4	16,4	50			80		
21	4	12.5	51			81		
22	4	148	52			82		
23	4	10,3	53			83		
24	BC	5.6	54			84		
25	2	4.7	55			85		
26	4	14.6	56			86		
27	4	10.0	57		1	87		-
28	4	14.9	58			88		
29	4	14.0	59			89		-
30 _ es:			60		1	90		

	Parcel:	BH	1	Plot ID:	076	Waypoint #	874
	Species	DBH		Species	DBH	Species	DBH
1[SM	7.3	31	Sm	9.4	61	
2	SM	5.8	32	WA	10.8	62	
3	5++7	3.7	33	Sun	3.6	63	
4	Sm	5.0	34	SM	10.6	64	
5	SM	8.0	35	10	17 -	65	
6	5m	9.3	36	"n#	19.25	56	
7	SM	4/2	37			67	
8	SM	7.0	38	·		-68	
9[SM	6.9	39			69	
0	WM	10.5	40			70	
1	NA	16.1	41			71	
2	SM	6.7	42			72	
3	Sm	5.8	43			73	
.4	Sm	6.0	44			74	
5	Sm	3.9	45			75	
6	Sm	8.7	46			76	
7	SM	4.8	47			77	_
.8	Sm	43	48			78	_
9	SM	6.8	49			79	
20	SHI	48	50			80	
1	Sm	64	51			81	
22	SLy	5.2	52		an a	82	
13	WA	7.9	53			83	
4	SM	6.6	54		S	84	
25	SM	9.6	55			85	
26	SM	3.8	56			86	
27	SM	6.1	57			87	
28	Sm	4.6	58			88	
29	WA	7.7	59		1	89	
108	Sing	8.4	60			90	











Parcel:	BH	1	Plot ID:	077	1 w	Date:	
Species	DBH	÷	Species	DBH	1	Species	DBH
RA	11.7	31	OST		61		
OST	5.4	32			62		
OST	7.8	33			63		
OST	8.8	34			64		
OST	13.2	35			65		
OST	8.0	36			66		
WA	9.1	37			67		
SM	12.6	38			68		· · ·
WA	11.1	39			69		
OST	3.0	40			70		
OST	6.4	41			71		
OST	9.1	42			72		
SM	7./	43			73		
osn	3,0	44			74		~
SM	15.8	45			75		
OST	8.6	46			76		
OST	6.4	47			77		
OST	4.0	48			78		
SM	21,1	49			79	and the second sec	
OST	Siz	- 50		÷	80		
SM	17.7	51			81	0	
057	3.6	52		_	82		
OST	8.9	53			83		
WA	14.7	54			84		
OST	3.4	55			85		
WA	63	56			86		
AB	4,2	57			87	and the second	
AB	12,0	58			88		
OST	14.8	59			89		
OST	3.5	60			90		

	Parcel:	Comput	7	Plot ID:	035	7 w	aypoint #	945
	Species	DBH	- -	Species	DBH	-	Species	DBH
1	5m	231	31			61		
2	Sm	12.8	32			62		
3	541	7.5	33			63		
4	Sm	22.6	34			64		
5	SM	14.9	35			65		
6	WA	5.6	36			66		-
7	Sm	3.1	37			67		
8	Sni	4.0	38			68		-
9	SM	17.3	39			69		
10	SM	4.2	40			70		-
11	BA	22,2	41			71		20076
12	SM	3.3	42			72		
13	Sen	4.5	43			73		
14	SIM	4.8	44			74		
15	544	26.0	45			75		103.50
16	SM	3,6	46			76		
17	SM	19.0	47			77		
18	Shy	5.9	48			78		
19	54	45	49			79		
20	SM	3.5	50			80		1
21	544	3.5	51			81		
22	SM	4.5	52			82		
23			53			83		
24			54			84		1011024
25			55			85		
26			56			86	-	
27			57			87		
28			58			88		
29			59			89		
30			60			90		

	Parcel:	34		Plot ID:	103	W	aypoint #	871
	Species	DBH		pecies	DBH		Species	DBH
1	54	8.6	31			61		
z	SMI	9.9	32			62		
3	Sm	12.9	33			63		
4	Sm	11.1	34			64		
5	SM	15.4	35			65		
6	SHY	13.9	36			66		
7	SAL	12.0	37			67		
8	SM	6.7	38	an an an A		68		
9	SM	11.2	39	1		69		
10	SH	7.0	40			70		
11	Sim	12.9	41	nio and		71		
12	SAY	11.4	42	-		72		
13	524	7.4	43	and the second		73		
14	514	6.6	44			74		
15	54	8.0	45		-	75		
16	SM	10.5	46		1	76		
17	514	53	47	11111-000	-	77		
18	Sil	88	48			78		
19	SH	8.9	49			79		
20	in	8,2	50			80		
21	SM	8.1	51	1.000		81		
22	54	8.5	52	1.000		- 82		
23	54	11.4	53	la seres	-	83		-
24	SM	8.2	54	an est		84		
25	544	9.6	55			-		
26	SM	13.1	56	1.000		- 8		
27	Shy	9.7	57	10000		8		
28			58	1000		8		
29			59	-	1000	8		
30 tes:			60	0.00000000		9	0L	-

	Parcel:	Campas.	1	Plot ID:	036	W	aypoint #	936
	Species	DBH		Species	DBH	-	Species	DBH
1	PLM	20.3	31			61		
2	ENP	16.8	32			62		
3	OST	6.2	33			63		
4	Ewp	16.8	34			64		
5	ENP	13.0	35			65		
6	ENP	24.2	36			66		
7	EWP	18.0	37			67		
8	WA	16.7	38			68		
9	ENP	129	39			69		
10	WA	153	40			70		
11	SM	15.5	41			71		
12	KM	22.6	42			72		
13			43			73		
14			44			74		
15			45			75		-
16			46			76		
17			47			77		
8			48			78		
9			49			79		
0			50			80		
1			51			81		
22			52			82		
3			53			83		
24			54			84		-
25			55		-	85		
26			56			86		
27			57			87		-
8			58			88		17
9			59			89		-
0			60			90		-

934	/aypoint #	W	634	Plot ID:	Langer.	Parcel:	
DBH	Species	_	DBH	Species	DBH	Species	
1		61	-		23,8 31	SM	1
		62	-		3/ 32	SM	2
		63			4.2 33	SM	3
		64			7.3 34	SM	4
		65			3.0 35	SM	5
		66	-		5./ 36	SM	6
		67			3.3 37	SW	7
		68	÷		8.1 38	WA	8
		69			4.5 39	SM	9
		70			J.Z 40	Sig	10
		71			7.5 41	Sm,	11
		72	1		5.3 42	SAI	12
		73			22.6 43	54	13
		74			25,1 44	544	14
		75			5.9 45	SM	15
		76			3.3 46	5m	16
		77			20.9 47	SM	17
		78			5.3 48	SM	18
		79			6.Z 49	Shy	19
		80			50		20
		81			51	-	21
		82			52		22
		83			53		23
	Sector and	84			54		24
		85	la		55		25
		86	1000		56		26
		87			57		27
		88			58		28
		89			59		29
		90			60		30

	Parcel:	ampus		Plot ID:	037	W	aypoint #	CE-13
	Species	DBH		Species	DBH		Species	DBH
1	OST	4.9	31			61		
2	OST	7.4	32			62		
3	5 M	3.3	33			63		
4	Sm	5.5	34			64		
5	5-11	24.5	35			65		
6	SM	4.6	36			66		
7	057	4.6	37			67		
8	SM	5.6	38			68		
9	54	35	39			69		
10	OST-	7.1	40			70		
11	Suy	3.6	41			71		
12	Suy	8.5	42			72		
13	SM	10.3	43			73		
14	SM	6.8	44			74		
15	BA	186	45			75		
16	055	8.6	46			76		
17	SNY	6,5	47			77		
18	Sug	4.8	48			78		
19			49			79	(
20			50			80		
21		ALC: NO.	51			81		
22			52			82		
23			53			83		
24			54			84		
25			55			85		
26			56			86		
27			57			87		
28			58			88		
29			59			89		
30			60			90		











	Parcel:	Compus]	Plot ID:	038	Wa	ypoint #	CF/2
1	Species	DBH		Species	DBH		Species	DBH
	Rm	9.6	31			61		
Г	RM	3.0	32	- SA - S		62		
1	RM	12,8	33			63		
E	RM	125	34			64		
	KM	18.2	35			65		
	wm	10.9	36			66		
	AB.	4.2	37			67		
	RM	8.2	38		1	68		
Г	RH	6.4	39			69		
	AB	6.1	40			70		
	AB	3,5	41			71		
L	AB	3.3	42	-		72		
L	RM	4.6	43			73		
L	Km	12.6	44			74		
	KM	13.0	45		Sec. eres a	75		
	Rm	19,3	46			76		1
	RM	6.4	47			77		
	RH	8.0	48			78		-
L	RH	14,7	49			79		
L	RM	6.7	50			80		
_	KM	7,6	51			81		
	Kuy	4.2	52		2002	82		
	RM	16.7	53			83		(C. 16)
L	kny	6.9	54	_	10-20 - 10-1	84		
	kuy	13,5	55			85		1
	KNJ	13.3	56		1-1-1-1-1-1-1-1-1-1-1-1-1-1-1-1-1-1-1-	86		1
			57			87		10.00
_			58			88		
			59			89		
			60			90		

	Parcel:	Compus		Plot ID	: 04/	W	aypoint #	902
	Species	DBH	-	Species	DBH	-0.03	Species	DBH
1	NS	3.6	31	REP	8.8	61	- Andrewski -	-
2	WA	4.9	32	KEP	8.0	62		
3	REP	12.4	33	WR	3.6	63		
4	REP	10.5	34	WA	6.1	64		
5	REP	12.0	35	REP	20	65		
6	REP	7.8	36	WH	5.3	66		
7	REP	13.0	37	REP	7.4	67		
8	REP	5.1	38	WA	4.0	68		
9	REP	93	39	REP	11.2	69		
0	REP	11.2	40	WA	3.9	70		1
1	REP	8.8	41	win	3.4	71		
2	REP	10.6	42	WA	4.0	72		
3	REP	8.7	43	REP	8.9	73		
	REP	10.7	44	REP	6.9	74		
5	REP	10,3	45	NS	6,2	75	and the second	
5	wn	4.0	46	REP	83	76		
7	WA	4./	47	REP	85	77		
3	WA	4.7	48	KEP	10.3	78		
9	BC-	3.8	49	WA	3.8	79		
ų.	WA	3.7	50			80		
4	WA	5.8	51		1	81		-
2	WA	4.8	52		-	82		
ł	HAW	3.8	53			83		
1	WA	7.0	54		Second er	84		0.22
ŀ	BC	88	55			85	1000	
1	REP	10.4	56		les una co	86		215
1	HAW	3.5	57			87		
8	REP	8.9	58			88		100
-	REP	8.1	59 60			89		

	Parcel:	CAMPAS	1	Plot ID:	039] w	aypoint #	914
	Species	DBH		Species	DBH		Species	DBH
1	BC	16.0	31	SM	3.1	61		
2	SM	4.9	32	REP	9.9	62		
3	REP	9.6	33	SAY	3.9	63		
4	WA	10.7	34	SM	3.9	64		
5	WA	12.9	35	REP	11.0	65		
6	SM	4.8	36	Sm	4.2	66		
7	SM	6.4	37	Sin	5,9	67		
8	Sin	5.4	38	BC	4.4	68		
9	Sm	5.9	39	BC	8,9	69		
10	314	4.2	40	SM	8,6	70		
11	SM	3.5	41	wA	8.9	71		
12	SW	4.5	42	WA	6.9	72	-	
13	KM	6.6	43			73		
14	REP	13.4	44			74		
15	RET	11.7	45			75		
16	WA	3.4	46			76		
17	SM	4.0	47			77		
18	kny	5.9	48			78		
19	SM	3.7	49			79		
20	SM	3.8	50			80		
21	541	43	51			81		
22	EM	6.2	52			82		- 164
23	REF	25	53			83		
24	Sin	3.7	54			84		-
25	SA	3,1	55			85		
26	REP	8.6	56			86		
27	RET	8,6	57			87		
28	RM	5.7	58			88		
29	REP	9.7	59			89		
30	5kg	14.6	60			90		
es:_	Sta Ke	missing	ire	daud				

	Parcel:	Campys		Plot ID:	042	Waypoint #	401
	Species	DBH		Specles	DBH	Species	DBH
1	KEP	7.6	31	WA	3.5	61	
2	KEP	8.3	32	KEP	9.4	62	
3	REP	9.8	33	WA	5.2	63	
4	HAW	4.1	34	REP	9.8	64	
5	HAW	43	35	WA	3.7	65	
6	WA	21.0	36	REP	10.9	66	
7	REP	8.9	37	REP	10.7	67	
8	KEP	87	38	WA	3.2	68	
9	HAN	4.6	39	REP	8.7	69	
10	KEP	95	40	REP	80	70	
11	WA	4.1	41	REP	8.5	71	
12	wA	5.5	42	REP	10.5	72	
13	REP	8.B	43	WA	5,3	73	
14	WA	6.7	44	REP	7.8	74	
15	KEP	9.6	45			75	
16	KEP	9.9	46			76	
17	REP	11.1	47			77	
18	WA	44	48			78	
19	WA	3.7	49			79	
20	REP	10.3	50			80	- 12
21	WA	5.8	51			82	
22	WA	3.0	52			82	
23	WA	3.5	53			83	
24	REP	10.5	54			34	1.00
25	WA	5.8	55			85	
26	WA	3.8	56			86	
27	WA	3.6	57			87	-
28	RET	12.0	58			88	177
29	WA	3.6	59		1	89	
30	WA	3.6	60			90	

	Parcel:	Campus	1	Plot ID:	040	Waypoin	t# 903
	Species	DBH		Species	DBH	Specie	
1	SM	185	31			61	
2	BC	24,2	32			62	
3	5+4	14.3	33			63	
4	SM	6.1	34			64	
5	REP	11.6	35	E		65	
6	REP	11.8	36			66	
7	REP	11.0	37		CHINES -	67	
8	REP	11.6	38	-		68	
9	REP	9.7	39	Sector Sector		69	
0	BC	22.2	40			70	
11	KEP	9.6	41			71	
12	REP	11.7	42			72	
3	BC	15.2	43	-		73	
4	WA	21.2	44			74	
5	REP	10.2	45	1		75	
6	BA	11.7	46	9		76	
7	REP	11.9	47	(77	
.8	REP	11.8	48			78	
9	REP	12.5	49	S		79	
0	REP	11.1	50			80	
1	REP	10.2	51			81	
2	REP	10.6	52			82	
3	REP	9.5	53			83	
4	REP	10.Z	54			84	- Charles
5	REP	11.9	55			85	
6			56		Sall-	86	
71			57	1		87	1
8			58		Concerne.	88	
9	11-11-1		59			89	- Second Street
0	Stak		60	erepla		90	

	Parcel:	Compus		Plot ID:	043] W	aypoint #	900
	Species	DBH	÷	Species	DBH		Species	DBH
1	WA	3.2	31			61		
2	WA	3.5	32			62		
3	WA	37	33			63		
4	REP	13.6	34			64		
5	NS	8, z	35			65		
6	REP	11.2	36			66		
7	WA	18.4	37			67		
8	RET	137	38			68		
9	MA	4.0	39			69		
0	KEP	12.4	40			70		
1	NS	85	41			71		
2	KEP	9.8	42			72		
3[BC	3.0	43			73		
4	REP	13.0	44			74		
5	8C	4.6	45			75		
6	KEP	12.7	46			76		
7	REP	11.1	47			77		
В	REP	11.0	48			78		
9[REF	8.6	49	0.000 - 11.000		79		
D	REP	11.3	50			80		
1	REP	9.4	51			81		
2	REP	9.0	52			82		
3	NS	6.3	53			83		
4			54			84		
5[55		1100000	85		
5			56			86	- and	
7			57			87		
3			58			88		
•			59			89		
1			60			90		











	Parcel:	Compes		Plot ID:	044	N	aypoint #	899
	Species	DBH	:	Species	DBH		Species	DBH
1	MA	14.2	31			61		
z	SM	3.4	32			62		
3	SM	7.5	33			63		
4	Sim	33	34			64		
5	SM	9.6	35			65		
5	5111	12.0	36			66		
7[WA	14.4	37			67		
в[She	8.3	38			68	10.1	
2	WA	156	39			69		
)[Sm	4.4	40			70		
4	SM	9.6	41			71		
2	Sm	4.7	42			72		
3	Suy	7.8	43			73		
1	Sm	6.5	44			74		
(524	167	45			75		2018
1	Sm	8,8	46			76		
ſ	Shy	5.7	47			77		
1	WA	17.0	48			78		1000
L	5m	7.5	49			79		
	SM	3.4	50			80		22.00
Ĺ	SM	5.4	51			81		
L	517	4.6	52			82		
L	314	8:4	53			83		
-	514	5.6	54			84		1
L	SM	7.4	55			85		
L	SMI	11.0	56			86		1
L	WA	9.0	57			87		
L	SMI	65	58			88		
	544	4,2	59			89		SP21GalC
Ĺ	514	11.8	60			90		10-10-5

	Parcel:	Campas		Plot ID:	047	W	aypoint #	904
	Species	DBH		Species	DBH		Species	DBH
1	SM	7.8	31			61		
2	Sm	5.9	32			62		
3	SM	15.5	33			63		
4	Sm	81	34			64		
5	SM	65	35			65		
6	WA	22.0	36	1		66		
7	SM	7.3	37			67		
8	WA	7.8	38			68		
9	SM	3.2	39			63		
0	SM	5.9	40			70		
1	544	3.8	41			71		
2	5h,	11.3	42			72		
3	Shy	7.8	43			73		
4	514	10.2	44			74		
5	WA	9.0	45			75		
6	514	9.4	46			76		
7	Sh.	4.2	47			77	and the second s	
8	Sry	6.6	48			78		
9	SAY	13.6	49			79	in the second	
0	SM	35	50			80		
1	057-	7.0	51			81		
2	Suy	83	52			82		
3	Sty	7.4	53			83		
4	Sm	8.7	54			84		
s	BC	233	55		1	85		
6	OST	5.5	56			86		10000
7			57			87		
8			58		in com	88		0.000
9			59		-	89	Lorenze et al	
0			60			90		

	Parcel:	Compus	Plot II	0. 045	Waypoi	int# 900
	Species	DBH	Specie		Spec	
1	514	11.5	31		61	
2	514	14.5	32		62	
3	Sm	9.2	33	1	63	
4	Sm	12.1	34		64	
5	EH	3.5	35		65	
6	EH	IZZ	36		66	
7	FH	10,2	37		67	
8	EH	7.4	38	1	68	
9	ĒH	5,6	39		69	
10	544	8.6	40		70	
11	SM	43	41		71	
12	5741	9.9	42	1	72	
13	WA	12.8	43		73	
14	Sec.	46	44		74	
15	SM	5.2	45		75	
16	Sty	16.2	46	1	76	
17	SHI	11.7	47		77	
18	SH1	13.2	48		78	
19	EH	6.7 .	49		79	
20	EH	6.0	50		80	
21	5240	4.6	51		81	
22	EH	6.1	52	-	82	
23	EH	7.7	53		83	
24	EH	7.6	54		84	
25	SH	15.9	55		85	
26	EH	8.1	56		86	
27	EH	19.2	57		87	
28			58		88	
29			59		89	

	Parcel:	Campus		Plot ID:	048	W F	ayboint #	913
	Species	DBH		Specles	DBH	1.11	Species	DBH
1	OST	5.1	31	SM	7.9	61		
2	OST	4.7	32	54	5.5	62		
3	5.4	5.4	33	Sm	10.8	63		
4	SM	10.8	34			64		
5	Sm	10,6	35			65		
6	SM	4.1	36			66	5	
7	12,7	SM	37		2	67		
8	OST	3.8	38			68		
9	WH	6.6	39			69		
10	SUB	3,6	40			70		
11	SUB	3.1	41		-	71		
12	SM	9.1	42			72		
13	514	8.0	43			73		
14	SM	3.4	44		in the	74		
15	Sny	9.9	45			75		
16	NA	3.5	46	N.G.S.		76		
17	WA	3.2	47			77		
18	WA	3.6	48			78		
19	WH	3.3	49	2010/07/201		79		
20	WH	5,2	50			80	Sectore to a	
21	Smy	10.5	51	in the second		81		
22	SM	9.2	52	d to see		82		
23	SM	3.7	53	100000	ken	83		
24	BC	13.0	54		Kananan	84	and the	
25	OST	4.9	55	a da a su a	landa.	85	. 9	
26	Sm	10.0	56	1.000		86		16
27	BC	8.5	57	220.00		87		
28	514	3.8	58			88		
29	SM	7.0	59			89	·	

	Parcel:	Campus	1	Plot ID:	046	7 v	Vaypoint #	905
	Species	DBH		Species	DBH	- 3	Species	DBH
1	SM	8.3	31		- Collins.	7 61	- ALANDA	
2	Sm	9.5	32		1	62		
3	Sm	9.3	33			63		
4	SM	153	34			64		
5	Sile	14.5	35			65		
6	SA	14.8	36			66		
7	SH	3.6	37			67		
8	SAY	17.0	38			68		
9	JAY	13.3	39			69		
10	SA	11.1	40			70	1	
11	Sm	68	41			71		
12	SA	18.3	42			72		
3	BC	11.9	43			73		
4	BC	19.6	44			74		
5	5mg	5.7	45			75		
6	Scp	7.B	46			76	burner and	
7	SCP	13.6	47			77	Service and the	
.8	-		48	8		78		
9			49		CODE OF	79		
0			50			80		0.27
1			51			81		
2			52			82		
3			53		1000	83	transferred to	
4			54			84		
5			55			85		101
6			56			86	and strengthered and	
7	-		57			87	21.000	
8			58			88		
9			59			89		1000
Ľ			60			90		

	Parcel:	Compus		Plot ID:	649	W	aypoint #	912
	Species	DBH		Species	DBH	- -	Species	DBH
1	SM	11.2	31			61		
2	SCP	9.Z	32			62		
3	SCP	10.4	33			63		
4	SCP	14,6	34			64		
5	SCP	13.6	35		1	65		
6	SM	3.6	36			66		
7	Suy	6.9	37			67		
8	SCP	11.8	38		S	68		
9	OST	4.5	39			69		
0	EH	4.7	40			70		
1	Scp	10,1	41	areana na		72		
2	SCP	108	42			72		
3	SCP	10.5	43			73		
4	SCP	10.9	44			74		
5	SM	4.0	45		2	75		
6	SCP	10.8	46	115.202	Second 1	76		
7	Scp	10.3	47			77		
8	BC	3.6	48		S	78		
9	514	3.2	49			79		
0	SCP	81	50			80		
1	Scp	11.5	51			81		
2	SM	64	52			82		
3	Sm	8.4	53			83		
4	WA	81	54		Sector of	84		
5	SM	5.5	55			85		
6	SM	4.1	56			86		
7	SM	22.3	57			87		
8	Sty	11,3	58		i sama-	88		
9			59		-	89		
0			60			90		











	Parcel:	Campous		Plot ID:	050	W	aypoint #	916
	Species	DBH		Species	DBH		Species	DBH
	NS	6.9	31			61		
L	SCP	9.4	32			62		
L	REP	11.5	33			63		
	NS	9.7	34			64		
	REP	15.7	35			65		
Ľ	REP	11.0	36			66		
	REP	18.2	37	S		67		
Ľ	SUP	6.9	38			68		
L	NS	12,0	39			69		
	NS	11.7	40			70		-
E	NS	8.6	41			71		
L	REP	16.0	42			72		
L	WA	9.0	43			73		
	REP	11.8	44	i		74		
L	REP	9.7	45	1		75		
L	NS	65	46	horner	-	76	Survey and	
	NS	9.5	47	in the second		77		outra de
	NS	87	48			78	and the second of	
	WH	7./	49	and and all		79	here and	
	REP	10.8	50	Second And		80		
	NS	8:8	51			81	and a second second	
	REP	10.9	52		la mener	82		2.10
	REP	11.7	53		96 - 11 - 20	83		
1	NS	9.5	54		co-central da	84	and a second second	
			55			85		
1			56			86	1.000	10.0
			57		10.10 -	87		
			58	Summer	19-19-19-19	88	les contraste	all a
			59			89		
			60			90		

	Parcel:	Campus	1	Plot ID:	053	W	aypoint #	933
	Species	DBH	-	Species	DBH	1	Species	DBH
1	WA	14.8	31			61		
2	SM	15:2	32			62		
3	SMI	3.9	33			63		
4	Sm	3.5	34			64		
5	547	4.9	35			65		
6	Sing	9.7	36	-		66		
7	Suy	6.7	37			67		
8	Sing	7.7	38			68		
9	Sm	7,0	39			69		
10	Sny	21.0	40			70		
11	Sug	6,1	41			71		
12	Suy	62	42			72		
13	Sky	31.7	43			73		
4	Sm	5.7	44	-		74		
15	Sky	6.0	45			75		
6	524	10,0	46	Sec. 1		76		
17	Smy	4.9	47			77		
8	Shy	4.0	48			78		1
9			49			79	and the second	
0			50			80		
1			51			81		
2			52			82		
3			53			83		
4			54			84		1.1.1.1
5			55			85	and the second	
6			56			86		
7			57			87		-
8			58			88	and the second	
9			59			89	in the second	
0			60			90		

	Parcel:	Campus		Plot ID:	051	W	aypoint #	911
1.1	Species	DBH		Species	DBH		Species	DBH
1	SM	161	31			61		
2	SM	9.8	32			62		
3	SM	103	33			63		
4	SM	4.9	34			64		
5	OST	13.5	35			65	1	
6	514	7.3	36			66		
7	Sm	10.4	37			67		
8	SM	32	38			68	· · · · · · · · · · · · · · · · · · ·	
9	544	3.7	39			69		
10	544	4.0	40			70		
11	SM	7.2	41			71		
12	SH	3.6	42			72		
13	SM	15,1	43			73		
14	SM	4.9	44			74		
15	SM	10.0	45			75		
16	541	5.4	46			76		
17	Sug	12.4	47			77		
18	SM	11.7	48			78		
19	Sny	56	49			79		
20	544	9.9	50			80		
21	SA	5.4	51	100000		81		
22	/		52			82		
23		1000000000	53			83		
24			54			84		
25			55			85		
26			56			86	an a	
27			57		9	87		
28	100-00		58			88	in the second	
29			59	1		89		
30			60			90		

	Parcel:	Campos		Plot ID:	082	W	aypoint #	919
	Species	DBH		Species	DBH		Species	DBH
1	WA	3.4	31			61		
2	REP	18.5	32			62		
3	REP	157	33			63		
4	REP	11.2	34			64		
5[REP	164	35			65		
6[KEP	145	36			66		
7[BN	7.7	37			67		
8[BC	3.5	38			68		
9[SM	10.9	39			69		
0[WA	10.5	40			70		
1	REP		41			71		
2[KEP	14.0	42			72		
3[KET	11.6	43			73		
4[KEP	193	44			74		
5[BC	85	45			75		
6	nes	12,0	46			76		
7	REP	9.7	47			77		
8	REP	13.2	48			78		
9[BC	11.1	49			79		
0	REP	12.2	50			80		
1	REP	12.8	51			81		
2	REP	11,5	52			82		
3	WM	5.6	53			83		
4	REF	118	54			84		
5	REP	9.7	55			85	10.1021	
6	REP	12,2	56			86		
7	WA	5.5	57			87		
8	WA	6.7	58			88		
9	WA	3,5	59			89		
bl			60			90		

	Parcel:	Campus		Plot ID:	OSZ	7 w	/aypoint #	917
	Species	DBH	÷	Specles	DBH		Species	DBH
1	BC	18.0	31			61		
2	AP	12.0	32			62		
3	BC	10.1	33			63		
4	HP	15.2	34			64		
5	WA	4.5	35	1		65		
6	AP	9.2	36			66		
7	BC	11.1	37			67	Lange II.	
8	AP	18.0	38			68		
9	AC	10.9	39			69		
0	WA	14.9	40			70		10000
1			41			71		
2			42			72	in a second second	0.000
3		ALC: NO.	43			73		
4			44		loga an	74		
5			45			75	1. A. 1.	
6			46			76	in a second de	
7			47			77	Qual Garage	
B		Sec. 2	48			78		
9			49		in nam	79		
0			50			80		
1		- Aller and a second	51			81	1	
2			52			82		
3			53			83		
4			54		11-12-12	84		2.00
5			55	and i		85	-	0
6			56			86		
7			57			87		
3			58			88		10000
9			59		10171000	89		
0		and a second	60	a second		90	1.01.00	

	Parcel:	Campos		Plot ID:	OBZ	W	aypoint #	918
	Species	DBH		Species	DBH		Species	DBH
Γ	BC	9.6	31			61		
	REC	11.8	32			62		
8	BC	14.7	33			63		
ſ	REP	9.5	34			64		_
5	REP	11.0	35			65		
5	REP	12.9	36			66		
1	REP	10.7	37	-10-12		67		
3	BC	5.0	38			68		
۶ľ	REP	11.4	39	and a second		69		
ЪĽ	REP	13.5	40			70		1
1	REP	13.9	41			71		
2	BC	12.8	42			72		_
3[REP	13.0	43		2	73		
٩ſ	REP	11.9	44			74		
5	BT	3.1	45		Sur-	75	÷	4
6[BS	13.4	46		-	76		
7[NA	4.5	47			77		
8	NS	4.9	48			78		
9	BT	3.4	49			79		
0	REP	10.0	50	10000		80		
1	BC	6.7	51		1	81		
2	BC	43	52			82		
3	NA	4.0	53		· · · · ·	83		
4	BC	6.5	54			84		
5	BC	43	55			85		
6	WA	4.0	56			86		
7	BC	7.0	57			87		
8	BC	11.8	58			88		
9	2022	11 -	59 60		-	89		











cel: Camphs Plot ID: 084 Waypoint #	920
ies DBH Species DBH Species	DBH
A 5.7 31 WA 6.2 61	
A 3.5 32 62	
13.7 33 63	
# 8,/ 34 64	
n 5.4 35 65	
A 13,2 36 66	
A 3, 2 37 67	
A 8,K 38 68	
# 4/3 39 69	
A 4.8 40 70	
1A 7.7 41 71	
47 5.0 42 72	
4 3.5 43 73	
49 3.5 44 74	
H 5,3 45 75	
VH 4.0 46 76	
H 5, Y 47 . 77	
A 7.5 48 78	
(A) 6./ 49 79	
A 4,1 50 80	
A 4.4 51 81	
A 8.5 52 82	
14 8.0 53 83	
49 12, 9 54 84	
14 10.4 55 85	
47 6.3 56 86	
M 4,7 57 87	
14 B.O 58 88	
1A 3.5 59 89	
<i>44 9.8</i> 60 90	
	_

Parcel	Campas		Plot ID:	497	W	aypoint #[CE/
Species	DBH		Species	DBH		Species	DBH
5M	611	31	wH	7.1	61		
WA	49	32	SM	7.8	62		
WA	6.2	33	SHY	3.5	63		
WA	1Z.7	34			64		
WA	10,3	35			65		
54	3.9	36			66		
WA	7,2	37			67		
WA	9.8	38			68		
Sm	3.4	39			69		
WA	13.8	40			70		
WA	4.0	41			71		
WA	10,2	42			72	S	
WA	11.8	43	1.1.1.1	1	73		
WA	11.2	44			74		
WA	13.1	45		1	75		
WA	8.4	45			76	Sec. and	
Sm	11.6	47			77		
SM	4.8	48			78		
Sm	8.5	49			79		
SHY	3.5	50			80		
SH	3.7	51			81		
RTA	15.0	52			82		
BTA	12,1	53			83		
SMI	12,3	54		Garage	84		
SM	38	55			85	3	
Sm	7.5	56		1	86	8	
SM	8.5	57		1	87		
SAN	4.6	58			88		
SM	5.5	59			89		
NH	12.8	60			90	S	

Species DBH Species DBH Species WA Y.q. 31 Bc 10, C 61 WA WA Y.q. 32 WA 5.3 62 MA	(E9
UNA 4.9 32 WA 5.3 62 MA	DBH
UNA 4.9 32 WA 5.3 62 MA	3.9
	4.0
WA 4.1 33 WA 4.6 63 WM	4.5
WA 42 34 MA 49 64 MA	6. 7
WAT 3.5 35 WA 3.7 65 MM	3.1
	5,3
WM 4.# 37 WA 4.9 67 WA 3	3.1
WA 4.0 38 WA 4.2 68 WA	3. 7
	3.8
WM 8.4 40 WA 3.9 70	
WA 41 41 44 42 71	
WA 6.6 42 WH 3.5 72	
WA 66 43 WP 44 73	
WA 4.6 44 WA 3.3 74	
WA 3.8 45 WA 3.0 75	
WB 3.9 46 WA 7.6 76	
WH 5.4 47 WH 3.7 77	
WA 4.0 48 WA 5.6 78	
WA 43 49 WA 3.2 79	
WH 37 50 Wp 33 80	
WA 4.5 51 BE 4.7 81	
WHA 4.1 52 WHA 6.3 82	
epple 4.8 53 WA 5.0 83	
WA 33 54 WA 39 84	
31pt 4.0 55 WA 3.7 85	
WA 3.5 56 WA 3.6 86	
WA 4.0 57 WA 3.7 87	
WA 5.1 58 WA 5.7 88	
WA 3.4 59 WA 4.7 89	
WA 5.9 60 WA: 4.0 90	_

	Parcel:	Comp45		Plot ID:	deg	W	aypoint #	CE2
	Species	DBH		Species	DBH		Species	DBH
1	WH	5.8	31	SM	7.8	61		
2	WA	12.1	32	Sm	6,1	62		
3	SM	5,0	33	NS	13.2	88		
4	NS	14.5	34	NS	10.7	64		
5	Sm	7.0	35	NS	9.9	65		
6	54	3.5	36	5-4	5.0	66		
7	54	4.8	37	WA	6.1	67		
8	NS	13.8	38	BC	9.0	68	1	
9	Suy	4.2	39	429	4.0	69		
0	WA	7./	40			70		
1	SM	5.3	41			71		
2	WA	7.3	42			72	Sector 11	
3	WA	7.2	43			73		
4	SM	5.3	44		in commission	74	S	
	NS	12.7	45			75		
6	NA	7.2	46			76		
7	WA	67	47			77	1	
8	WA	53	48			78	5	
9	Suy	43	49			79	A	
0	WA	12.1	50			80		
1	NS	9.7	51		1	81		
2	SM	83	52			82		
3	NS	45	53			83		
4	WH	9.2	54	2. 3. 1		84	5	
5	SM	5.7	55			85	Sourcester	
6	Sily	6.9	56			86		
7	NS	9.5	57			87		
8	SM	73	58			88	(S
9	NS	12.7	59			89		
0	SH	11.0	60			90	1	

	Parcel:	comply	i i	Plot ID:	086	1 w	aypoint #	0.00
	Species	DBH		Species	DBH	1 11	Species	DBH
1	WA	8.4	31	WA	5.1	61		
2	WA	5.2	32	WA	99	62		
3	WA	7.6	33	WA	4,4	63		
4	NA	7.5	34	WA	9.4	64		
5	WA	6.7	35	WA	3.7	65		
i	WA	8.5	36	WA	115	66		£
7	WA	4.2	37	wa	4.4	67		
3	WA	9.8	38			68		
۶ľ	WA	5.1	39			69		
bĪ	wh	45	40			70		
1	hA	10,0	41			71		
2	WH	8.6	42			72		
3	WA	4.6	43			73		1
4	WA	7.3	44			74		1
s	WA	31	45			75		0
6	WA	6.3	46			76		
7	WA	83	47			77		2
в[AP	55	48			78		
9[AD	3.4	49			79		1
2[WA	3.6	50			80		
1	WH	5.6	51			81		S
2	WA	8.2	52			82		
3	WA	7.2	53		0.000	83		
4	nor	9.4	54			84		9
5	WA	9.6	55			85		
6	WH	5.2	56			86		1
7	WA	12.0	57			87		Ş
8	WA	7.1	58		Succession	88	in the second second	1
9[WA	3.1	59			89		
рſ	4.49	3.5	60			90		

Parce	: Compres	Plot ID:	000	Waypoint	# 946
Species	s DBH	Species	DBH	Species	
		31		61	1
2		32		62	
3		33		63	
1		34		64	
5		35		65	
5		36		66	
7		37		67	
3		38		68	
9		39		69	
)		40		70	
1		41		71	
2		42		72	
3		43		73	
4		44		74	
5		45		75	
5		46		76	
7		47		77	
в		48		78	
9		49		79	
3		50		80	
1		51		81	
2		52		82	
3		53		83	
4		54		84	
5		55		85	1.
5		56		86	
7		57		87	
в		58		88	1
e		59		89	
o contraction of the second se		60		90	











	oigore of	inversity re	prest Carbon D	o co on cor		1/27/16
	Parcel:	Compus	Plot ID:	090	Waypoint #	53
	Species	DBH	Species	DBH	Species	DBH
1	Sug	16.0	31		61	
2	WA	7.0	32		62	
3	RM	3.7	33		63	
4	SM	4.7	34		64	
5	WA	8.2	35		65	
6	RM	9.7	36		66	
7	RM	15.¥	37		67	
8	RM	93	38		68	
9	AP	8.7	39		69	
0	MA	4.7	40		70	
11	RM	163	41		71	
12	SUB	3.7	42	1	72	
13	SVB	3.1	43		73	
14	SVB	3.9	44		74	
15	SM	4.1	45		75	
16	NA	10.8	46	1	76	
17	WA	10.B	47		77	
18	WA	3.2	48		78	
19		Sector Contra	49		79	
20			50		80	
21			51		81	
22	Count	0.039-22-	52	1	82	
23			53		83	
24		Sugar	54	-	84	
25		incenting.	55	-	85	
26		1.0	56	-	86	
27	1000	Sec. and	57		87	
28			58		88	
29	144	1.	59		89	
30		2	60		90	1

	Parcel	Compiles	()	Plot ID:	023	1 w	aypoint #	11/27/
	Species	DBH	÷	Species	DBH		Species	DBH
Г	KEP	7.3	31			61		
1	REP	10.5	32			62		
ſ	REP	9.5	33			63		
ł	SCP	12.0	34			64	(C.)	
5	SEP	9.8	35			65		
;[SCP	103	36			56		
1	SEP	93	37			67		
3	SCP	5.7	38			68	8	
a[SCP	4.2	39	and the second	1	69		
١	Scp	5.6	40			70		
ľ	SCP	6.2	41			71		
1	Rry	4.5	42			72		
1	SCP	8.9	43		1	73		
ſ	SCP	5.8	44		S	74		
	Ser	. 8.6	45		S	75		
5	Scp	7.7	46			76		
7	AP	4.Z	47	11	J	77		
sľ	SCA	5.6	48			78		
۶ľ	Ser	. 7.4	49			79		
	SOP	10.3	50			80		
ιÌ	SCP	124	51			81		
zĺ	1 m	12.0	52		1	82		
3	SP	2.5*	53			83		
4			54			84		
5			55			85		
5			56			86		
7			57			87		
8		Marine and	58		5	88		
9		5	59			89		-

	Parcel:	Campors		Plot ID:	091	W	aypoint #	CEY
	Species	DBH		Species	DBH	1.24	Species	DBH
1	Rm	12.3	31			61		
2	BC	7.9	32			62		
3	RM	33	33			63		
4	Sm	4.0	34			64		
5	RM	5.4	35			65		
6	REP	12.7	36			66		
7	SM	3.6	37			67		
8	Sm	37	38	(68		
9	Sm	63	39			69		
10	SM	13.9	40			70		
11	5m	7.5	41			71		
12	SM	3.6	42			72		
13	Suy	6.1	43			73		
14	5m	4.0	44			74		
15	SM	3.5	45		-	75		
16	Sm	47	46		1	76		
17	SM	4.3	47		1	77		
18	Sug	12.0	48		1	78		
19	Suy	4.0	49			79		
20	Suy	11.5	50			80		
21	Sm	5.1	51			81		
22	Suy.	3.2	52		-	- 87		
23	Sug	10.5	53		-	83		
24	Suy	8.Z.	_ 54		1	- 84		
25	hrt	7.1	55		-	85		
26	SM	67	56		-	- 8		
27	524	4.5	57		-	8		-
28	Say	7.7	.58	provide and other		8		-
29	wa	7.8	59			- 8		

CO			orest	Carbon Da		Waypoint #	4/27/ CE7
	Parcel:	Campus		Plot ID:	094 DBH	Species	DBH
1				Species	UBH	61	COULT
1	AP	4.1	31			62	
2	AP	4.2	32	1.1		63	
3	QA	13.3	33		11.0110-0	64	1
4	QA	10.5	34	-		65	10.00
5	AP	5.2	35	10.00		66	
6	AP	4.2	36	1012224		67	
7	WA	14.0	37	1.		68	
8	QA	11.3	38			68	
9	QA	9.6	39	100524252		70	
10	AP	10.1	40	2011/17/17/17		71	
11	AP	4.5	41			72	
12	WA	8.0	42	10000		73	
13	WA	8.0	43	Sector Caret		74	
14	AP	14.0	44	1		74	
15	QA	13.3	45			76	1000
16	φA	11,6	46			77	
17	· with	68	47			78	
18	QA	6.9	48			79	-
19		1	49			- 80	
20			50			81	
21		1	51			82	
22			52			83	
23			53		-	84	-
24			54		-	85	
25			5		-	86	
26			5			87	
27			5		-	88	-
28			5			88	
29			5	0		90	

	Parcei:	Co mpil		Plot ID:	692	W	aypdint #	LES
	Species	DBH		Species	DBH		Species	DBH
1	ENI	19.4	31	ENP	10.B	61		
2	BC	50	32			62		
3	RM	3,1	33			63		
4	Rm	5.8	34			64		
5	Sm	11.4	35			65		
6	SM	14.5	36			66		
7	SM	3.5	37			67	(3-3-1)	
8	BC	16.6	38			68		
9	Be	169	39			69	100000	
10	NA	9.1	40			70		
11	WA	8.3	41			71		
12	RM	15.4	42			72		
13	ENP	4.6	43			73		
14	RM	9.0	44			74		
15	EWP	65	45			75		
16	Suy	7.5	46			76	Sec. 1	
17	My.	5.0	47			77	Sector 1	
18	Ruy	7.3	48		5	78		
19		7.5	49			79		
20	BC	9.5	50			80	-	
21	RM	7.2	51		S	81	1	
22	Be	8.3	52		1	82	-	
23	RH	5.0	53			83		
24	RM	5.0	54			84	(
25	RH	5.1	55			85	Sure	
26	Ry	4.7	56			86	Sec	
27	EWP	12.0	57		1	87		
28		6.0	58			88		
29		17.6	59		-	89		
30		6.0	60			90	6	

	Parcel:	Cymps		Plot ID:	095	W	aypoint #	CEII
	pecies	DBH		pecies	DBH	: 	Species	DBH
ſ	WM	9.9	31			61		
1-	BH	8.9	32			62		
	OST	5.2	33			63		1
	OST	5.5	34			64		
5	OST	3.2	35			65		
6	BH	8.7	36			56		
7	SM	5.9	37			67		
8	BH	14.0	38	1000		68		
9	BH	4.5	39		Contractor	69		
0	SM	11.2	40			70		
1	SM	8.7	41			71		
2	SM	5.0	42			72		
13	WA	12.0	43	la companya		73		
4	SM	4.1	44	Same and the		74		
15	BH	7.8	45	Sec. 1		75		
16	BH	5.6	46			78		
17	WM	14.1	47	Same		7	and the local division of the local division	
18			48	530000		7		
19	1	1	49			7		
20			50	1011-1-1-1-1-1-1-1-1-1-1-1-1-1-1-1-1-1-		8		
21			51	100000		8		
22			52			- 8		
23			53		-	8	4	
24		1	54		-		14	
25			55	1	-		36	
26			56		-		37	-
27			57		-		38	
28			58				39	
29			- 59 60		-		90	





-6.91





	Parcel:	Campus		Plot ID:	09.6	Wa	ypoint #	
23	Species	DBH		Species	DBH	1	Species	DBH
1	SM	15.0	31			61		
2	Sm	10.6	32			62		
3	Sm	16.4	33		+	63		
4	WA	22.1	34			64		
5	SM	14.5	35		. *	65		
6	SM	4.0	36		243	66		
7	Sug	8.8	37		4	67		
8	SM	3.5	38			68		
9	Sm	11.0	39			69		
0	SM	19.1-	40		· · · ·	70		
1	Sm	65	41			71		-
2	Sm	8,6	42	1	1	72		
3	SM	6,2	43	L. Daras	1	73		
4	WM	19.1	44			74		
5	WA	16.1	45	2		75		
16	5 m	43	46	1		76		
17		1. Common	47			77		
18		house	48		1	78		
19	1127	S sevence.	49			79		
20		Section 1	50			80		
21		Show and	51			81		
22		1	52		1	82		
23	30 - 30 -	Servera .	53	1		83		-
24			54		-	84		
25		1	55	1		85		
26			56		1	86		
27			57		-	87		
28			58		1	88		
29		1	59			- 89		
30		1200033	60		Inced	90	L	1

	Parcel:	Campus		Plot ID:	099	Wa	ypoint #	
	Species	DBH		Species	DBH	1	Specieš	DBH
Г	ELM	4.3	31			61		
t	WA	12.5	32			62		
T	WA	6.0	33			63		
ľ	QA.	9.4	34			64		
i,	WA	4.7	35			65		
j,	WA	6.0	35			65		
n'	QA .	7.7	37			67		
3	WA	42	38		1	.58		
9	SM	6.6	39			69		
۶ľ	SM	5.4	40	10.00		70		· /
đ	WA.	7.3	41			71	-	
2	WA	4.7	42			72		
3	Ry	14.9	43		100000	73		
4	EWP	16.1	44			74		
5	SAY	5.3	45		i	75		
6Ì	Sny	8.0	46			76		
7	wn	9.7	47			77		
8	WA	4.5	48	3		78		
9	Shy	8,2	49)		79		
0	WA	9.3	50			80		+
1	WA	5.4	5		1	81		
2	WA	9.8	5	2		82		
13	WK	6,1	5	State of the second second		83	1	
4	. 544	5.1	5			84		
25	WA	6.0	5	1	-	85	2	
26	WH	\$.2	5		-	86	rs	-
27		6.5	5		4	87		
28	WA	4.8	5		-	88		
29	WA	517	5		-	89		-
30		1	16	0	al more	90		

					ita Sheet		Date:	
	Parcel:	Campone		Plot ID:	097	W	aypoint #	CE15
	pecies	DBH	5	pecies	DBH		Species	DEH
1	514	11.9	31			61		
2	Sm	18.5	32			62		
3	WA	12.1	33			63		
4 .	549	6.7	34			64		
5	Sm	14.1	35		1000	65		
6	SM	6.4	36			66		
7	514	13.8	37		- S	67		
-8	SM	9,3	38			68		
9	SM	4.5	39			69		
10	SM	10.9	40			70		
	SM	6.5	41			71		
12	Sm	5.0	42	-		72		
13	WA.	17.6	43		1	73		
14	SM	3,2	-44	and and	-	74		
15	514	6.8	45			75		
15	SM	9.1	46		1	76		
17	Suy	7,1	47			77	and the second s	1
18	Sm	14.0	48	1911-1912		78		
19	WA	83	49		1	79		
20	Sm	7.8	50			80		
21	SM	5.3	51	Charles .	1	8		
22	NA	139	52		-	82		
23	Sug	7.0	53	1. J	1.	8		
24	WA	9.4	.54	100000	for same	- 8		
25	Sm	12.2	55	Sursania	1	1 8		
26	WH	11.Z	56			8		
27	SM	10.5	57	Susant	1000	8		
28	54	3.7	58			8		
29	544	10.0	59	in a state	a and the	6	and the second cards	
30		1.00000	60		Sec.	9	0	1

	Parcel:	Campu S		Plot ID:	124	w	aypoint #[897
	Species	DBH		Species	DBH		Species	DBH
1	NA	93	31			61		
2	WA	9.1	32			62		
3			33			63		
4			34			64		
5			35			65		
6		S.,	36			66		
Z			37			67		
8			38			68	· · · · · · · ·	
9			39			69		
o			40			70		
1			41			71		
2			42			72		
3			43			73		
4			44			74		
5			45			75		
6			46			76		
7			47			77		
8			48			78	· · · · · · · ·	
9			49			79		
0			50			80		
1			51			81		
2			52			82		
3			53			83		
4			54			84		
5			55			85		
6			56			86		
7			57			87		
8			58			88		
9			59			89		
oľ			60			90		

	Parcel:	CAMPHI		Plot ID:	098	W	aypoint #	æ18
	pecies.			Species	DBH		Species	DBH
1		7.2	31	20.		61		
21	WA		32		218	62		
3	WA	5.6	33	1		63		
4	in	9.1	34			64		
5	WA	8.4	35	11.20		65		
6	WA	9.0	361	1.5.1		66		
7	WA	13.2	.37			.67		
8	WA	8.5	:38	in in the		68		
9	WA	12.2	-39		1. S. S.	.69		
10	WA	11.9	40			70		
11	WA	4.5	-41			1/1		
12	WA	8.7	42	A	1	.72		
13	WA	10.3	43	Sec.	1.15	-73		
14	NA	7.5	-44	1.1.1	1.	74		
15	WA	3.7	45		ale ner	3 75		
15	WA	8.9	46		in the second	70		
17	WA	3.4	47		1000 m	.77		-
18	WA	:4,8	48	•		78		-
19	WA	9.4	49	- Sel	1.1.1.1	79		-
20	WA	7.7	•20		1	18		
211	wA	1 4,2	51	1.1	1	8		
22	wn	13.3	52		2.3	8	-	
23	SKY	7.2	-53		1	8		-
24	SM	9,6	1-54	Steam.	A 10	_ 3		
25	SM	3.8	100	1000		- 8		
26	WH	10.8	56	10.7 mil				
27	WA	. 10.9	57	1.		8		
28	WI	1: 10.8	.58				8	
29	WH	11.2	_ 59		-		9	
30		1 1 2	60		- Dellas	9	10	_

908	aypoint #	W	129	Plot ID:	1	Compas	Parcel:	
DBH	Species	÷	DBH	Species		DBH	Species	
		61			31	4.9	WA	1
		62			32	7.9	WA	2
1		63	0		33	8.6	WA	3
		64			34	5,2	WA	4
		65			35	6,6	WA	5
		66			36	4.2	BN	6
		67			37			7
		68			38	_		вГ
		69			39	1		9
-		70			40			oF
		71			41			1
		72			42			2
		73			43			3
		74			44			4
		75			45			5
		76			46			6
		77			47			7
		78			48			8
		79			49			9
		80			50			0
		81			51			1
		82			52			zГ
		83			53	the second s		3
		84			54			4
		85			55			sľ
		86			56			6
		87			57			7
		88			58			8
2		89			59			9
		90			60			oľ











	Parcel:	Carpes		Plot ID:	102	W	aypoint #	923
5.	Species	DBH		Species	DBH		Species	DBH
1	RM	18.8	31			61		
2	WA	4.2	32			62		
3	MA	18.6	33			63		
4	QA !	11.1	34			64		
5	QA	6.9	35			65		
6	QA	137	36			66		
7	QA	9.3	37			67		
8	QA	8.9	38			68		
9	in	6.1	.39			69		
10	WA	SIZ	40			70		
11	WA	55	41			71		
12	WA	10,0	42		(72		
13	WA	7.8	43			73		
14	ely	68	44			74		
15	SM	16.7	45			75		
16	WA	63	46			76		
17	Qn	9.2	47			77		
18	QA	10,6	48			78		
19	RM	16.5	49			79		
20	REP	12.1	50			80		
21	(PA)	104	51			81		
22	QA	8.6	52			82		
23	RN	5.1	53			83		
24	WA	38	54			84		
25			55			85		
26			56			86		
27	1. C		57			87		
28			58			88		
29			59			89		
30			60			90		

	Parcel:	CEMPHS		Plot ID:	130	Waypoint #	4/34
	Species	DBH		Species	DBH	Species	DBH
1	HAN	5.9	31			61	
2	SM	14.0	32			62	
3	Be	10,0	33			63	
4	BC	10.7	34		-	64	
5	SM	23./	35			65	
6	BC	13.7	36			56	
7	RM	15.5	37		8	67	
8	RM	10.2	38			68	
9	NA	16.4	39			69	
10	BG	25.2	40			70	
11	BC	37.5	41			71	
12			42			72	
13			43			73	
14		1.1	44		1-m	74	
15			45		2	75	
16			46		1	76	
17			47			77	
18			48			78	
19			49			79	
20			50			80	
21			51			81	
22			52		land - read	82	
23			53			83	
24			54			84	
25			55			85	
26			56		1	86	
27			57	in the second second	have see	87	
28			58			88	
19			59			89	

	Parcel:	Campus		Plot ID:	132	Wa	aypoint #	944
	Species	DBH		Species	DBH		Species	DBH
1	REP	11.1	31	WA	3.9	61		
2	REP	12.7	32	WA	3.5	62		
3	REP	125	33	KEP	10.6	63		
4	REP	10,3	34	WA	5.3	64		
5	REP	9.9	35	REP	10.3	65		
6	REP	13.3	36	REP	10.7	66		
7	REP	9.4	37	WA	3.5	67		
8	REP	11.2	38	REP	10.4	68		
9	REP	11.3	39	WA	3.1	69		
10	REP	14,0	40	REP	10.5	70		
11	REP	16,0	41	REP	12,6	71		
12	NS	11.6	42	WA	3.8	72		
13	WA	45	43	WA	4.5	73		
14	WA	1.8	44	WA	3,8	74		
15	WA	3.0	45	REP	-10.7	75		
16	WA	5.0	46	REP	12.9	76		
17	WA	3.7	47	WA	3.0	77		
18	WA	4.9	48	REP	15.0	78		
19	with	5.6	49	WA	4.8	79		
20	NA	4.2	50	WA	4.4	80		
21	REP	10.3	51	REP	10.5	81		
22	REP	10.7	52	REP	11.4	82		
23	REP	11.7	53			83		
24	REP	12.5	54			84	· · · · · · · · · · · · · · · · · · ·	
25	REP	8,6	55			85		
26	REP	10,2	56			86		
27	wa	4.1	57			87		
28	WA	4.7	58			88		
29	WA	4.7	59			89		
30	WA	5.0	60			90		

Parcel:	Campus	1	Plot ID:	none	Waypoir	t# 938
Species	DBH	1	Species	DBH	Speci	es DBH
1	- Participation	31			61	
2		32	100		62	
3		33			63	
4		34	0.00		64	
5		35			65	
6		36		1	66	
7		37			67	
8	1	38	5		68	
9		39	and a second		69	
0		40		·	70	
1		41			71	
2		42			72	
3	Sec	43			73	
4	100000000	44			74	
5	Locase -	45			75	
16		46	in a second	Thu the state	76	
17	Colore March	47			77	
18		48	1		78	
19	1	49		W. Contractor	79	
20	in the second	50	in a second		80	un lana
21		51	and second as		81	
22		52			82	
23	1000	53			83	
24	1.0.52	54			. 84	
25	1	55			85	
26		56	5	2	86	
27		57			87	
28		58			88	
29		59		1	89	
30		60)		90	

		ampu		Plot ID:	128] Waypoint #	
1	Species	DBH	31	Species	DBH	Species	DBI
2	WA	5.1				61	
3	SCP	14.2	32			62	-
4	BC	13.2	34			63	
5	BC	12,4	100		-		
6	BC	12,4	35 36			65	
7	WA	35	37	0002-000		66	-
8	Sce	183	38		111116-72	63	
9	WA	5.4	39			69	
10	SCP	12.0 11.2	40			70	
11	BC	7.8	41		-	70	
12	BC	5.4	42			72	
13	BC	10.5	43			73	
14	SM	19.7	44			74	1.000
15	SM	4.1	45			75	
16		11	46			76	
17			47			77	
18	-	-	48			78	
19			49			79	
20			50			80	-
21			51			81	
22			52			82	
23			53			83	
24			54			34	
25			55			85	
26			56			86	
27			57			87	
28			58			88	
29	- a source and s		59			89	
30	11-12/210-1		60			90	1.000
tes: _							
		niversity Fo	prest	Plot ID:	131	Date: Waypoint #	
	Species	DBH		Species	DBH	Species	DBH
	FH	12.8	31			61	director.

	Parcel:	Cumpus		Plot ID:	131	W	aypoint #	937
	Species	DBH		Species	DBH		Species	DBH
ı[FH	12.8	31			61		
2[SM	20.8	32			62	1	
۶Ĺ	OST	3.7	33			63	1	
1	SM	9.9	34			64		
6	EH	5.7	35			65		
[WA	19.1	36			66		
Ĺ	AB	4.2	37			67		
3[BC	15.2	38			68		
1	Sm	20,5	39			69	2	
۶[48	5,9	40			70	1	
l	Shy	18.5	41		1.1	1/1		
Ł	AB	6,5	42			72	Second Second	
2	EH	7,2	43			73		
ł	WA	10.8	44			74	S	
1			45			75	S	
5			46			76	1	
1			47		1	77		
3			48			78		
1			49	Second Second	1	79		
۶[50			80		
l			51			81		
2			52			82		
3[53			83	George and	
1			54			84	9	-
5			55		Service and	85	Sectore 1	
5[56		-	86	for an and	
2			57			87	S	
8[• • •		58			88	1	
•			59		2	89	1	
ρ[Sty.		60			90		





. ' P





	Parcel:	Campis	1	Plot ID:	126	7 W	/aypoint #[817
	Species	DBH		Species	DBH	-	Species	DBH
1	SM	233	31			61		and the set
2	BC	9.3	32			62		
3	WA	8.2	33			63		
4	AP	5.4	34			64		
5	SCP	12.1	35			65		
5	AP	5.6	36			66		
7	Ap	8.8	37			67		
3	AP	9.2	38			68	*	
)	AP	8.5	39			69		
	BC	24.8	40			70		
1	Ar	10.2	41			71		
	HAN	7,2	42			72		
L	AP	11.8	43			73		1000
L	AP	5.2	44			74	1.00	
	AP	6.6	45			75		
L	AP	6.2	46			76		725155-0
L	Ser	13,0	47			77		
L	wf	5.6	48	F		78		
L	Scl	11.8	49			79		117.00
	SCP	15.7	50		10.00	80		
L			51	1.		81		
_			52		Sec	82		
			53		100	83		
			54			84		2011/201
0			55			85	1	
2			56	1	- 38	86		
1			57			87		1576/13
			58			88		
2			59			89	1000	
			60			90		

	Parcel:	Campus		Plot ID:	168	W	Date:	915
	Species	DBH		Species	DBH		Species	DBH
1	SM	15.7	31			61		
2	OST	7.0	32			62		
3	OST	6.5	33			63		
4	SM	14.6	34			64		
5	OST	4.6	35			65		
6	OST	4.8	36			66		
7	BA	74	37			67		
8	WA	15.2	38			68		
9	SM	17.2	39			69		
10	SM	13.5	40			70		1
11	OST	5.6	41			71		
12	SM	16.8	42			72		
13	SM	3.4	43			73		5
14	OST	6.7	44			74		
15	OST	4.5	45			75		1
16	SM	49	46			76		
17	SM	6.9	47			77		
18	0.51	75	48			78		1
19	OST	6.2	49			79		
20	051	47	50			80		
21	OST	5.7	51			81		
22	OST	4.3	52			82		
23	OST	5.4	53			83		
24	SM	17.8	54		1.	84		
25	SM	12.7	55			85		
26			56			86		
27			57			87		
28	10000		58			88		
29			59			89		

	Parcel:	Cample.	2	Plot ID:	127	t Date:	
	Species	DBH	-	Species	DBH	Species	DBI
1	WA	3.4	31			61	-
2	WH	3.0	32			62	
3	SCP	11.6	33			63	
4	SCP	14.1	34			64	
5	Sep	14.9	35			65	
6	SCP	17.4	36			66	-
7	SCP	12.5	37			67	-
8	inn	9.7	38			68	1.1.1
9	SCP	11.0	39			69	
10	WA	3.0	40			70	
11	Sep	12.4	41		200	71	
12	SCP	17.5	42			72	
13	Scp	15,6	43			73	1.1
14	SCP	11.1	44			74	10.1
15	BT	4.0	45			75	
16	Scr	10.2	46	1		76	
17	SCP	11.0	47			77	1001
18	WA	3.9	48			78	
19			49			79	
20			50			80	
21			51			81	1777
22			52			82	-
23			53			83	
24			54			84	-
25			55	1		85	373
26			56			86	
27			57			87	
28			58			88	
29			59			89	-
30			60	-		90	

Parcel:	Campus		Plot ID:	169	7 w	aypoint #	935
Species	DBH		Species	DBH		Species	DBH
SM	4.5	31			61		
SM	5.2	32			62		
SM	3.5	33		· · · · · · · · · · · · · · · · · · ·	63		
BC	11.2	34			64	Success	
SVB	5.6	35			65		
SM	6.4	36			66		
WA	6.0	37			67		
SM	7.8	38			68		
WA	18.8	39		2	69		
SM	5.8	40			70		
WA	9.9	41		1	71		100
SM	3.2	42			72		
SM	10.3	43			73		
WA	15.9	44			74		
SM	4.2	45			75	1 2 2 2 2	
SM	5.7	46			76		
SM	4.8	47			77		
SM	4.8	48			78		
SM	3.6	49		and the state	79		
IN/A	10.1	50			80		
SM	3.7	51			81		
WA	7.3	52		- maria	82		
SM	3.8	53			83		
WA	119	54			84		
SM	5.5	55			85		
		56			86		
		57		ann Si	87		
		58			88		
		59		-	89		1999
		60			90		

	Parcel:	Campo	1	Plot ID:	125] w	/aypoint #	896
	Species	DBH	-	Species	DBH	- C	Species	DBH
1	WA	4.0	31			61		
z	WA	3.7	32			62	1	
3	WA	3.5	33			63		
4	WA	4.1	34			64	-	1
5	m	4.0	35			65		_
6			36			66		
7			37			67		
8			38			68		
9			39			69		
10			40			70		
11			41			71		
12			42			72		
13			43			73		
14			44			74		
15			45			75		
16			46	4		76		-
17			47			77		
18			,48			78		
19			49			79		
20			50			80		
21			51			81		
22			52			82		
23			53			83		
24			54			84		
25			55			85		
26			56			86		
27			57			87	-	
28	6	1.1	58			88		
29			59			89		
30		-	60			90		

	Parcel:	HSN]	Plot ID:	067	W	aypoint #	000
	Species	DBH		Species	DBH		Species	DBH
1	SM	17.3	31			61		
2	SM	63	32			62		
3	AB	52	33			63		
4	544	12.8	34			64		
5	AB	3.2	35			65		
6	AB	3.8	36			66		
7	AB	33	37			67		
8	AB	8.3	38			68		
9	AB	7.3	39			69		
0	AB	5.0	40			70		
1	NA	235	41			71		
2	AB	4.3	42			72		
3	AB	3.0	43			73		
4	STM	5,5	44			74		
5	SM	15,3	45			75		
6	AB	3.9	46			76		
7	SM	8.9	47			77		
8	AB	4.1	48			78		
9	AB	6.0	49			79		
0	Sig	7.3	50			80		
1	WA	16.2	51			81		
2	SM	15.1	52	and the		82		
3			53			83		
4	193		54			84		
5			55			85		
6			56			86		
7			57			87		
8			58			88		
9			59			89		
0			60			90		











	Parcel:	HSN	Plot ID:	068	Waypoint #	885
	Species	DBH	Species	DBH	Species	DBH
1	AB	85	31		61	
2	EH	4.9	32	2	62	
3	EH	11.6	33		63	
4	EH	8,6	34		64	
5	AB	7.4	35	í	65	
6	EH	6.0	36		66	
7	EH	63	37		67	
8	EH	9.0	38		68	
9	ĒH	33	39		69	
10	AB	3.6	40		70	
11	SM	34.4	41		71	
2	EH	7.8	42		72	
13	OST	9.2	43		73	
14	AB	6.0	44		74	
15	AB	37	45		75	
16	AB	13,1	46		76	
17	AB	14.9	47		77	
18	EH/	7.5	48		78	
19	EH	9.9	49		79	
20	SM	22,0	50		80	
21	EH	8.6	51		81	
22			52		82	
23	in second		53		83	
24	0.000-5		54		84	
25			55		85	-
26			56		86	
27	- and the second		57		87	
28		den an	58		88	
29			59	last in	89	
30			60		90	

	Parcel:	HSN	1	Plot ID:	080	Wa	ypoint #	BEY
	Species	DBH	•	Species	DBH		Species	DBH
1	SM	6.7	31			61		
2	SM	15.4	32			62		
3	EH	10.6	33			63		
4	SM	17.1	34			64		
5	547	12,4	35			65		
6	AB	3.1	36			66		
7	SHI	9./	37			67		
8	SHI	15.B	38			68		
9	OST	3.7	39			69		
10	5.00	143	40			70		
1	SM	12.1	41			71		
12	3 14	16.5	42			72		
13	Sm	13.9	43			73		
4	Suy	13.5	44			74		
15	SM	11.0	45			75		
6	EH	9.9	46			76		
17	AB	5.1	47			77		
8	SM	7.6	48			78		
19			49			79		
20			50			80		
1			51			81		
22			52		1	82		
23			53			83		
4			54			84		
25			55			85		
26	1.11		56			86	4	
27			57			87		
28			58			88		
29			59			89	1	-
30			60			90		

	Parcel:	HSN		Plot ID:	078	N	/aypoint #	881
	Species	DBH		Species	DBH		Species	DBH
1	5M	12.6	31			61		
2	AB	5.2	32			62		
3	NA	22.6	33			63		
4	AB	8.0	34			64		
5	AB	95	35			65		
6	AB	3.4	36			66		1
7	AB	11.7	37			67		
8	AB	5.1	38			68	·	
9	Sm	181	39			69		
10	HI	37	40			70		
11	SM	153	41			71		
12	EH	5.0	42		2	72		
13	SM	6,5	43			73		
14	FH	8.7	44			74		
15	EH	7.9	45			75		
16	Sm	10.9	46			76		
17	BC	43	47			77		
18	EH	123	48			78		
19	SM	15.9	49			79		
20	RM	13,2	50		1	80		
21			51		1	81		
22			52		C. Startes	82		
23			53			83		
24			54			84		
25			55		1	85		
26			56			86		
27			57			87		
28		0	58			88		
29			59			89		
30			60			90		
es:								

	Parcel:	HSN		Plot ID:	100	Waypoint #	
	Species	DBH	1.2	Species	DBH	Species	DBH
1	SCP	9.3	31			61	
2	SCP	5.3	32			62	1
3	SCP	14.2	33			63	
4	SM	12.0	34		1	64	11. J.
5	BC	31.5	35		in a second	65	
6	Sm	17.5	36			66	
7	SM	11.1	37			67	1.
8	NS	5,2	38			68	1
9	SCP	13.7	39			69	
10	NS	13.6	40			70	
11	NS	11.0	41			71	
12	NS	13,8	42			72	
13	NS	14.2	43		1.	73	
14	SCP	12.4	44			74	
s	BK	5.6	45			75	
1.5	Scp	10.7	46			76	
17	BX	6.3	47		in a second	77	
18	NS	4.6	48			78	
19	NS	7.6	49	- Martine M	C	75	
20	Bx	9.7	50			80	1
21	Bx	10,0	51			81	1
22	NS	47	52			82	-
23	NS	29	53			83	
24	Ser	8.4	54			84	
25	Connes	in a stranger	55		1	85	
26		22252222	56			86	
27			57	1995.0000	1.	87	
28	0.000	1	58	1.00		88	-
29	Section 1	lesson and	59			89	
30			60			90	in and the

	Parcel:	HEN		Plot ID:	079	W	aypoint #	88 2
	Species	DBH	١.,	Species	DBH		Species	DBH
1	AB	3.6	31			61		
2	SM	228	32			62		
3	FH	8.6	33			63		
4	EH	7.8	34			64		
5	Ett	8.6	35			65		
6	SM	25,8	36			66		
7	SM	89	37	ac man		67		1
8	E+1	6.7	38			68		ē.,
9	EH	9.7	39			69		-
0	SM	191	40		12-22-22-22	70		
1	Suy	18.3	41			71		£
2	EH	10,1	42	1.1.1		72		
3	SM	21.0	43	10	1107	73		
4	EH	8.7	44			74		
5	544	11.0	45			75		
6	Sizy	7.5	46			76		
17	SM	24.0	47		-	77		
18	FH	4.1	48			78		
19	as7	9.7	49			79		
20			50			80		
21			51			81		
22			52			82		
23			53			83		
24			54		Sec	84		
25			55			85		
26			56			86		
27	_		57			87		
28			58			88		
29			59			89		
30			60	· · · · · · ·		90		

Parcel:	HSN	7	Plot ID:	134	٦ v	/aypoint #	861
Species	DBH	_	Species	DBH		Species	DBH
REP	9.3	31	BC	13, 1	61		
REP	10,2	32	wn	4.0	62		_
REP	10.2	33	SM	6.1	63		
REP	9.3	34	WA	42	64		
REP	9.5	35	REP	10,6	65		
REP	9.3	36	KEP	9.2	66		
REP	8.6	37	REP	8.4	67		
REP	9.6	38	REP	10.1	68		
REP	11.0	39	BC	12,6	69		
REP	9.2	40	REP	83	70		
REP	10.1	41	KEP	11.3	71		
REP	10.6	42			72		
REP	8.0	43			73		_
REP	10.1	44			74		
REP	95	45			75		
REP	10.3	46			76		
REP	10.0	47			77		
KEP	9.7	48			78		-
KEP	10.7	49			79		
REP	88	50			80		
REP	9.9	51			81		
REP	8.0	52			82		
REP	8.1	53			83		-
REP	10.4	54			84		
REP	8.7	55			85		
REP	9.9	56			86		
REP	8.6	57			87		-
REP	6,2	58			88		-
REP	8.9	59			89		
REP	BO	60			90		











	Parcel:	HSN	1	Plot ID:	135	7 w	aypoint #	862
	Species	DBH		Species	DBH	1	Species	DBH
1	RM	13.5	31	SM	6.9	61		0011
2	544	\$5	32	54	3.3	62		
3	WA	4.0	33	WH	6.8	63		
4	WA	4.0	34	WA	3,4	64		
5	SM	4.6	35	Sm	83	65		
6	WH	10.5	36	SM	3.7	66		
7	Sty	36	37	SM	3.7	67		
8	WA	84	38	SM	8.9	68		
9	WM	4.7	39			69		
0	hyp.	7.2	40			70		
1	SM	3,3	41			71		
12	WH	5.8	42			72		
3	Su	4.2	43			73		
4	MA	6.8	44			74		
5	WH	34	45	1. S. J		75		
6	WA	3,5	46	1		76		
7	W41	5.5	47			77		
8	WA	8.3	48			78		
9	WA	7.9	49			79		
0	WA	3.7	50			80		
1	WA	3.7	51			81		
2	WA	7.8	52			82		
3	WA	4.1	53			83		
4	WA	5.8	54		1	84		
5	WA	7,1	55			85		
6	WA	5.8	56			86		
7	WA	4.3	57		in the second	87		
8	SM	4,6	58			88		
		36	59					
- L.	WA					89		
0	SM	6.7 bortelity	60			90		
0	SM es4 m Colgate Ur	6.7 nectality	60	P322 - 4		90	Date:	4/3/14
0	SM es4 m Colgate Ur Parcel:	6.7 hiversity F	60	Plot ID:	142	90	aypoint #[887
0	SM est n Colgate Un Parcel: <u>Species</u>	6.7 hiversity F HSN DBH	60	P322 - 4] oe]		
1	SM es4 m Colgate Ur Parcel:	6.7 nertelity HSN DBH IS2	60[Plot ID:	142	90] w] 61[aypoint #[887
0 5: 1 2	SM est n Colgate Un Parcel: <u>Species</u>	6.7 hiversity F HSN DBH	60 orest	Plot ID:	142	90 90 61 62	aypoint #[887
0 5: 1 2 3	SM est m Colgate Un Parcel: Species & c	6.7 nertelity HSN DBH IS2	60 orest 31 32 33	Plot ID:	142	90 90 61 62 63	aypoint #[887
1 2 3 4	SM es4 Parcel: Species & c SM SM SM SM SM SM SM SM SM SM	6.7 niversity F HSN DBH ISZ 10.6	60 orest	Plot ID:	142	90 90 61 62 63 64	aypoint #[887
1 2 3 4 5	SM es4 Parcel: Species & c SM JM JM SM	6.7 hiversity F HSN DBH 162 10.6 13.8 16.4 7.8	60 	Plot ID:	142	90 61 62 63 64 65	aypoint #[887 <u>DBH</u>
1 2 3 4 5 6	SM es4 Parcel: Species & c SM SM SM SM SM SM SM SM SM SM	6.7 hiversity F HSN DBH 162 13.6 13.6 16.4 7.8 10.9	60 	Plot ID:	142	90 61 62 63 64 65 66	aypoint #[887 <u>DBH</u>
1 2 3 4 5 6 7	SM est m Colgate Ur Parcel: <u>Species</u> <u>B</u> c <u>SM</u> <u>JW</u> <u>JW</u> <u>SM</u> <u>SM</u> <u>SM</u>	6.7 hiversity F HSN DBH 162 10.6 13.8 16.4 7.8	60 	·Plot ID: Speciés	142	90 90 61 62 63 64 65 66 67	aypoint #[887 <u>DBH</u>
1 2 3 4 5 6 7 8	SM est provided for the second secon	6.7 hiversity F HSN DBH 162 13.6 13.6 16.4 7.8 10.9	60 31 32 33 34 35 36 37 38	·Plot ID: Speciés	142	90 61 62 63 64 65 66 67 68	aypoint #[887 <u>DBH</u>
1 2 3 4 5 6 7 8 9	SM est m Colgate Ur Parcel: <u>Species</u> <u>B</u> c <u>SM</u> <u>JW</u> <u>JW</u> <u>SM</u> <u>SM</u> <u>SM</u>	6.7 hiversity F HSN DBH 162 10.6 13.8 16.4 7.8 10.9 8.8 15.4 12.1	60 31 32 33 34 35 36 37 38 39	·Plot ID: Speciés	142	90 61 62 63 64 65 66 67 68 69	aypoint #[887 <u>DBH</u>
1 2 3 4 5 6 7 8 9 0	SM est m Colgate Ur Parcel: <u>Species</u> <u>B</u> c <u>SM</u> <u>SM</u> <u>SM</u> <u>SM</u> <u>SM</u>	6.7 Hiversity F HSN DBH 162 10.6 13.8 16.4 7.8 10.9 8.8 15.4	60 31 32 33 34 35 36 37 38 39 40	·Plot ID: Speciés	142	90 61 62 63 64 65 66 67 68 69 70	aypoint #[887 <u>DBH</u>
1 2 3 4 5 6 7 8 9 0 1	SM est parcel: Species esc SM SM SM SM SM SM SM SM SM SM	6.7 hiversity F HSN DBH 162 10.6 13.8 16.4 7.8 10.9 8.8 15.4 12.1	60 31 32 33 34 35 36 37 38 39	·Plot ID: Speciés	142	90 61 62 63 64 65 66 67 68 69	aypoint #[887 <u>DBH</u>
1 2 3 4 5 6 7 8 9 0 1 2	SM est of Parcel: Speces SM SM SM SM SM SM SM SM SM SM	6.7 Hiversity F HSN DBH 16.6 13.8 16.4 7.8 16.4 7.8 16.7 8.8 15.7 18.1 18.1 18.1 18.1 18.1 18.1 18.1 18.1 19.1	60 orest 31 32 33 34 35 36 37 38 39 40 41 42	·Plot ID: Speciés	142	90 61 62 63 64 65 66 67 68 69 70 71 72	aypoint #[887 <u>DBH</u>
1 2 3 4 5 6 7 8 9 0 1 2 3	SM est m Parcel: Species Bec SM SM SM SM SM SM SM SM SM SM	6.7 hiversity F HSN DBH 162 10.6 13.8 16.4 7.6 10.9 8.8 15.4 15.4 15.4 15.4 12.3 25	60 00 31 32 33 34 35 36 37 38 39 40 41 42 43	·Plot ID: Speciés	142	90 61 62 63 64 65 66 67 68 69 70 71 72 73	aypoint #[887 <u>DBH</u>
12345678901234	SM est process Species SC SM SM SM SM SM SM SM SM SM SM	6.7 hiversity F HSN DBH 162 10.6 13.8 16.4 7.6 16.4 7.6 8.8 15.4 16.7 8.8 15.4 16.7 8.8 15.4 16.7 5.5 5.0	60 00 31 32 33 34 35 36 37 38 39 40 41 42 43 44	·Plot ID: Speciés	142	90 61 62 63 64 65 66 67 68 69 70 71 72 73 74	aypoint #[887 <u>DBH</u>
123456789012345	SM est provide Un Parcel: Species BC SM SM SM SM SM SM SM SM SM SM	6.7 hiversity F HSN DBH 162 16.4 16.4 16.4 16.4 16.4 16.4 16.4 16.4 16.4 16.5 16.5 16.5 16.5 15.5 16.	60 31 32 33 34 35 36 37 38 39 40 41 42 43 44 45	Plot ID: Species	142	90 61 62 63 64 65 66 67 68 69 70 71 72 73 74 75	aypoint #[887 <u>DBH</u>
1234567890123456	SM est p Parcel: Species B c SM SM SM SM SM SM SM SM SM SM	6.7 hiversity F HSN DBH 16.6 13.8 16.4 7.8 16.4 15.4 15.4 15.4 15.4 15.4 15.4 15.4 15.4 15.5 5.8	60 31 32 33 34 35 36 37 38 39 40 41 42 43 44 45 46	·Plot ID: Speciés	142 <u>DBH</u>	90 61 62 63 64 65 66 67 68 69 70 71 72 73 74 75 76	aypoint #[887 <u>DBH</u>
9 0 s 1 2 3 4 5 6 7 8 9 0 1 2 3 4 5 6 7 8	SM est provide Un Parcel: Species BC SM SM SM SM SM SM SM SM SM SM	6.7 hiversity F HSN DBH 162 16.4 16.4 16.4 16.4 16.4 16.4 16.4 16.4 16.4 16.5 16.5 16.5 16.5 15.5 16.	60 31 32 33 34 35 36 37 38 39 40 41 42 43 44 45	Plot ID: Species	142 <u>DBH</u>	90 61 62 63 64 65 66 67 68 69 70 71 72 73 74 75	aypoint #[887 <u>DBH</u>

84

87

89 90

60

Notes: Stake pressing - replaced.

	Parcel: Species	HSN DBH		Plot ID: Species	136 <u>DBH</u>	W	aypoint #	B63 DBH
1	SM	22.5	31	species	DDH	61	species	DBH
2	SM	14.3	32			62		
3			33			63		
4	SM	13.6	34			64		
5	SM	3.3	35					
6	OST	3.1	36			65		-
7	AB	3,1	30			66		1000
8	AB	3.6	1			67		
	AB	3.0	38			68	Sec. 1997	
9	Smy	9.8	39			69		
io	SHY	180	40			70		
11	54	14.6	41			71		10-002
12	Sty	15.6	42			72	2000 C	
13	SAY	8.2	43			73		
14	SKY	13.6	44			74		
15	SM	16.0	45			75		
16	AB	3,4	46			76		
17	544	16.2	47			77		-
18	WA	18,2	48			78		-
19	Sny	38	49			79		-
20			50			80		
21			51			81		
22			52			82		
23			53			83		_
24			54					
25			55			84		
25			56			85		
20						86		
			57			87	-	
28			58			88		
29			59			89		1
30			60			90		
Notes:	<u>SZEZE</u> Colgate U	niversity I		r esey	ata Shee	t	Date:	4/2
Notes:	Colgate U	Iniversity I		t Carbon D				
Notes:	Colgate U Parcel:	Iniversity I		: Carbon D Plot ID:	140		aypoint #	4/2
	Colgate U Parcel: Species	Iniversity I HSN DBH	Forest	t Carbon D] w		
1	Colgate U Parcel: Species 514	Iniversity I HSN DBH 17.4	Forest	: Carbon D Plot ID:	140] W	aypoint #	200
1	Colgate U Parcel: <u>Species</u> Sm Sm	Iniversity I HSN DBH 17.4 6.6	Forest	: Carbon D Plot ID:	140	W 61 62	aypoint #	200
1 2 3	Colgate U Parcel: Species Sm Sm Sm	Iniversity I HSN DBH 17.4 6.4 5.3	Forest	: Carbon D Plot ID:	140	01 61 62 63	aypoint #	200
1 2 3 4	Colgate U Parcel: <u>Species</u> Sm Sm Sm Sm	Iniversity I HSN DBH 17.4 6.6 5.3 12.8	orest	: Carbon D Plot ID:	140	01 61 62 63 64	aypoint #	200
1 2 3 4 5	Colgate U Parcel: Species Sm Sm Sm Sm Ag	Iniversity I HSN DBH 17.4 6.4 5.3 12.8 14.3	orest 31 32 33 34 35	: Carbon D Plot ID:	140	01 61 62 63 64 65	aypoint #	200
1 2 3 4 4 5 6	Colgate U Parcel: <u>Species</u> Sm Sm Sm Sm	Iniversity I HSN DBH 17.4 6.6 5.3 12.8 12.8 14.5	orest 31 32 33 34 35 36	: Carbon D Plot ID:	140	01 61 62 63 64 65 65	aypoint #	200
1 2 3 4 5 5 7 7	Colgate U Parcel: Species Sm Sm Sm Sm Ag	Iniversity I HSN DBH 17.4 5.3 12.8 14.3 11.5 13.8	orest 31 32 33 34 35 36 37	: Carbon D Plot ID:	140	0 W 61 62 63 64 65 66 66 67	aypoint #	200
1 2 3 4 5 6 7 8	Colgate U Parcel: Species Sm Sm Sm Sm Sm Sm AB AB Sm AB	Iniversity I HSN DBH 17.4 6.6 5.3 12.8 12.8 14.5	orest 31 32 33 34 35 36 37 38	: Carbon D Plot ID:	140	01 61 62 63 64 65 65	aypoint #	200
1 2 3 4 5 6 7	Colgate U Parcel: Species Sim Sim Sim AB AB AB Sim Sim Sim BC	Iniversity I HSN DBH 17.4 5.3 12.8 14.3 1.5 13.8 15.3	orest 31 32 33 34 35 36 37	: Carbon D Plot ID:	140	0 W 61 62 63 64 65 66 66 67	aypoint #	200
1 2 3 4 5 6 7 8	Colgate U Parcel: Species Sim Sim Sim AB AB AB Sim Sim Sim BC	Iniversity I HSN DBH 17.4 5.3 12.8 14.3 11.5 13.8	orest 31 32 33 34 35 36 37 38	: Carbon D Plot ID:	140	01 61 62 63 64 65 66 67 68	aypoint #	200
1 2 3 4 5 6 7 7 8 9	Colgate U Parcel: Species Sm Sm Sm Sm AB AB AB SM Sm Sm Sm Sm Sm Sm Sm Sm Sm Sm Sm Sm Sm	Iniversity I HSN DBH 17.4 5.3 12.8 14.5 13.8 15.3 22.0	orest 31 32 33 34 35 36 37 38 39	: Carbon D Plot ID:	140	01 61 62 63 64 65 66 67 68 69	aypoint #	200
1 2 3 3 5 6 7 7 8 9 9 10	Colgate U Parcel: Sim Sim Sim Sim All All Sim BC Sim Sim Sim Sim Sim Sim Sim Sim Sim Sim	11/25- 12.0 12.0 12.0 12.0 12.0 12.0 12.0 12.0 12.0 12.2 12.2	31 32 33 34 35 36 37 38 39 40 41	: Carbon D Plot ID:	140	0 W 61 62 63 64 65 66 67 68 69 70 71	aypoint #	200
1 2 3 4 4 5 6 6 7 7 8 9 9 10 11	Colgate U Parcel: Strin Strin Strin Strin Strin Strin BC Strin Str	Iniversity 1 HSN DBH 17.4 6.6 5.3 12.8 17.5 13.8 15.3 22.0 12.2 12.2 12.2 12.2 12.2	31 32 33 34 35 36 37 38 39 40 41 42	: Carbon D Plot ID:	140	W 61 62 63 64 65 66 67 68 69 70 71 72	aypoint #	200
1 2 3 4 5 6 7 7 8 9 10 11 12 13	Colgate U Parcel: Sim Sim Sim Sim All Sim Sim BC Sim Sim Sim Sim Sim Sim Sim Sim Sim Sim	Iniversity I HSN DBH 17.4 5.3 12.8 14.3 15.3 22.0 12.5 13.8 15.3 22.0 12.5 12.2 10.2 2.2.7	31 32 33 34 35 36 37 38 39 40 41 42 43	: Carbon D Plot ID:	140	W 61 62 63 64 65 66 67 68 69 70 71 72 73	aypoint #	200
1 2 3 4 5 6 6 7 7 8 9 9 10 11 11 2 13 14 4	Colgate U Parcel: Strin Strin Strin Strin Strin Strin BC Strin Str	Iniversity 1 HSN DBH 17.4 6.6 5.3 12.8 17.5 13.8 15.3 22.0 12.2 12.2 12.2 12.2 12.2	31 32 33 34 35 36 37 38 39 40 41 42 43 44	: Carbon D Plot ID:	140	W 61 62 63 64 65 66 67 68 69 70 71 72 73 74	aypoint #	200
1 2 3 4 5 6 6 7 7 8 9 9 10 11 12 12 13 14 15	Colgate U Parcel: Sim Sim Sim Sim All Sim Sim BC Sim Sim Sim Sim Sim Sim Sim Sim Sim Sim	Iniversity I HSN DBH 17.4 5.3 12.8 14.3 15.3 22.0 12.5 13.8 15.3 22.0 12.5 12.2 10.2 2.2.7	31 32 33 34 35 36 37 38 39 40 41 42 43 44 45	: Carbon D Plot ID:	140	W 61 62 63 64 65 66 67 68 69 70 71 72 73 74 75	aypoint #	200
1 3 4 5 6 7 8 9 9 10 11 11 12 13 14 15 16 6	Colgate U Parcel: Sim Sim Sim Sim All Sim Sim BC Sim Sim Sim Sim Sim Sim Sim Sim Sim Sim	Iniversity I HSN DBH 17.4 5.3 12.8 14.3 15.3 22.0 12.5 13.8 15.3 22.0 12.5 12.2 10.2 2.2.7	31 32 33 34 35 36 37 38 39 40 41 42 43 44 45 46	: Carbon D Plot ID:	140	W 61 62 63 64 65 66 67 68 69 70 71 72 73 74 75 76	aypoint #	200
1 2 3 4 5 6 6 7 8 9 9 10 11 12 13 13 14 15 16 16 17 17	Colgate U Parcel: Sim Sim Sim Sim All Sim Sim BC Sim Sim Sim Sim Sim Sim Sim Sim Sim Sim	Iniversity I HSN DBH 17.4 5.3 12.8 14.3 15.3 22.0 12.5 13.8 15.3 22.0 12.5 12.2 10.2 2.2.7	31 32 33 34 35 36 37 38 39 40 41 42 43 44 45 46 47	: Carbon D Plot ID:	140	W 61 62 63 64 65 66 67 68 69 70 71 72 73 74 75 76 77	aypoint #	200
1 3 4 5 6 7 8 9 9 10 11 12 13 13 14 15 16 17 7 7 18	Colgate U Parcel: Sim Sim Sim Sim All Sim Sim BC Sim Sim Sim Sim Sim Sim Sim Sim Sim Sim	Iniversity I HSN DBH 17.4 5.3 12.8 14.3 15.3 22.0 12.5 13.8 15.3 22.0 12.5 12.2 10.2 2.2.7	31 32 33 34 35 36 37 38 39 40 41 42 43 44 45 46 47 48	: Carbon D Plot ID:	140	W 61 62 63 64 65 66 67 68 69 70 71 72 73 74 75 76 77 78	aypoint #	200
1 2 3 4 5 6 7 7 8 9 9 10 11 12 13 13 14 15 15 16 17 17 18 19	Colgate U Parcel: Sim Sim Sim Sim All Sim Sim BC Sim Sim Sim Sim Sim Sim Sim Sim Sim Sim	Iniversity I HSN DBH 17.4 5.3 12.8 14.3 15.3 22.0 12.5 13.8 15.3 22.0 12.5 12.2 10.2 2.2.7	31 32 33 34 35 36 37 38 39 40 41 42 43 44 45 46 47 48 49	: Carbon D Plot ID:	140	W 61 62 63 64 65 66 66 66 70 71 72 73 74 75 76 77 78 79	aypoint #	200
1 2 3 4 4 5 6 7 7 8 9 9 10 11 12 13 14 15 16 17 7 18 19 19 200	Colgate U Parcel: Sim Sim Sim Sim All Sim Sim BC Sim Sim Sim Sim Sim Sim Sim Sim Sim Sim	Iniversity I HSN DBH 17.4 5.3 12.8 14.3 15.3 22.0 12.5 13.8 15.3 22.0 12.5 12.2 10.2 2.2.7	31 32 33 34 35 36 37 38 39 40 41 42 43 44 45 46 47 48 49 50	: Carbon D Plot ID:	140	W 61 62 63 64 65 66 66 70 71 72 73 74 75 76 77 78 80	aypoint #	200
1 2 3 4 5 6 7 7 8 9 9 9 10 11 12 13 13 14 15 16 15 16 17 7 18 19 20 20 21 21	Colgate U Parcel: Sim Sim Sim Sim All Sim Sim BC Sim Sim Sim Sim Sim Sim Sim Sim Sim Sim	Iniversity I HSN DBH 17.4 5.3 12.8 14.3 15.3 22.0 12.5 13.8 15.3 22.0 12.5 12.2 10.2 2.2.7	31 32 33 34 35 36 37 38 39 40 41 42 43 44 45 46 47 48 49 50 51	: Carbon D Plot ID:	140	W 61 62 63 64 65 66 67 68 69 70 71 72 73 74 75 75 77 77 78 80 81	aypoint #	200
1 2 3 4 5 6 7 7 8 9 9 10 11 11 13 13 14 15 16 17 7 18 19 9 20 0 21 21 22 22	Colgate U Parcel: Sim Sim Sim Sim All Sim Sim BC Sim Sim Sim Sim Sim Sim Sim Sim Sim Sim	Iniversity I HSN DBH 17.4 5.3 12.8 14.3 15.3 22.0 12.5 13.8 15.3 22.0 12.5 12.2 10.2 2.2.7	31 32 33 34 35 36 37 38 39 40 41 42 43 44 45 46 47 48 49 50 51 52	: Carbon D Plot ID:	140	W 61 62 63 64 65 66 67 68 69 70 71 72 73 74 75 76 77 77 78 80 81 82	aypoint #	200
1 3 4 5 6 7 7 8 9 9 10 11 12 13 14 15 15 16 17 7 7 7 7 9 9 20 21 22 22 23	Colgate U Parcel: Sim Sim Sim Sim All Sim Sim BC Sim Sim Sim Sim Sim Sim Sim Sim Sim Sim	Iniversity I HSN DBH 17.4 5.3 12.8 14.3 15.3 22.0 12.5 13.8 15.3 22.0 12.5 12.2 10.2 2.2.7	31 32 33 34 35 36 37 38 39 40 41 42 43 44 44 45 46 47 48 49 50 51 52 53	: Carbon D Plot ID:	140	W 61 62 63 64 65 66 67 68 69 70 71 72 73 74 75 75 77 77 78 80 81	aypoint #	200
1 2 3 4 5 6 7 7 8 9 9 10 11 11 12 12 13 13 14 15 16 17 7 18 19 9 20 0 21 21 22	Colgate U Parcel: Sim Sim Sim Sim All Sim Sim BC Sim Sim Sim Sim Sim Sim Sim Sim Sim Sim	Iniversity I HSN DBH 17.4 5.3 12.8 14.3 15.3 22.0 12.5 13.8 15.3 22.0 12.5 12.2 10.2 2.2.7	31 32 33 34 35 36 37 38 39 40 41 42 43 44 45 46 47 48 49 50 51 52	: Carbon D Plot ID:	140	W 61 62 63 64 65 66 67 68 69 70 71 72 73 74 75 76 77 77 78 80 81 82	aypoint #	200
1 3 4 5 6 7 8 9 9 10 11 12 13 14 15 16 15 16 17 7 7 19 20 20 21 22 22 23	Colgate U Parcel: Sim Sim Sim Sim All Sim Sim BC Sim Sim Sim Sim Sim Sim Sim Sim Sim Sim	Iniversity I HSN DBH 17.4 5.3 12.8 14.3 15.3 22.0 12.5 13.8 15.3 22.0 12.5 12.2 10.2 2.2.7	31 32 33 34 35 36 37 38 39 40 41 42 43 44 45 46 47 48 49 50 51 52 53 53 54	: Carbon D Plot ID:	140	W 61 62 63 64 65 66 67 68 69 71 72 73 74 75 76 77 78 79 80 81 82 83 84	aypoint #	200
1 2 3 4 5 6 6 7 7 8 9 9 10 11 12 13 14 15 16 17 7 18 19 9 20 20 21 22 3 24 4	Colgate U Parcel: Sim Sim Sim Sim All Sim Sim BC Sim Sim Sim Sim Sim Sim Sim Sim Sim Sim	Iniversity I HSN DBH 17.4 5.3 12.8 14.3 15.3 22.0 12.5 13.8 15.3 22.0 12.5 12.2 10.2 2.2.7	311 323 334 35 36 37 38 39 40 41 42 43 44 45 46 46 46 46 45 45 50 51 52 53 54 55	: Carbon D Plot ID:	140	W 61 62 63 64 65 66 67 67 70 71 72 73 74 77 75 75 75 75 77 78 79 80 81 82 83 84 83	aypoint #	200
1 2 3 4 5 6 6 7 7 8 9 9 10 11 12 13 13 14 15 16 17 17 18 19 20 22 23 3 24 25 26 2 2 2 2 2 2 2 2 2 2 2 2 2 2 2 2 2	Colgate U Parcel: Sim Sim Sim Sim All Sim Sim BC Sim Sim Sim Sim Sim Sim Sim Sim Sim Sim	Iniversity I HSN DBH 17.4 5.3 12.8 14.3 15.3 22.0 12.5 13.8 15.3 22.0 12.5 12.2 10.2 2.2.7	311 323 334 35 36 37 38 39 41 42 43 44 45 46 47 44 45 46 47 48 49 50 51 52 53 54 55 55 56	: Carbon D Plot ID:	140	W 61 62 63 64 65 66 67 68 69 70 71 72 73 74 72 73 74 75 76 77 78 79 80 81 82 83 84 85 86	aypoint #	200
1 3 3 4 5 6 7 8 9 9 10 11 11 12 13 13 14 15 16 15 16 17 17 18 19 20 21 22 23 24 22 24 22 24 25 26 27 27	Colgate U Parcel: Sim Sim Sim Sim All Sim Sim BC Sim Sim Sim Sim Sim Sim Sim Sim Sim Sim	Iniversity I HSN DBH 17.4 5.3 12.8 14.3 15.3 22.0 12.5 13.8 15.3 22.0 12.5 12.2 10.2 2.2.7	31 32 33 34 35 36 37 38 39 40 41 42 43 40 41 42 43 44 45 46 47 48 49 50 51 52 53 54 55 55 55	: Carbon D Plot ID:	140	W 61 62 63 64 65 66 76 76 76 77 73 74 75 76 77 78 78 80 81 82 83 84 85 86 87	aypoint #	200
1 2 3 4 5 6 7 8 8 9 9 9 10 11 12 13 14 15 16 17 18 19 20 21 22 23 24 22 24 25 26 26 27 28 26 27 28	Colgate U Parcel: Sim Sim Sim Sim All Sim Sim BC Sim Sim Sim Sim Sim Sim Sim Sim Sim Sim	Iniversity I HSN DBH 17.4 5.3 12.8 14.3 15.3 22.0 12.5 13.8 15.3 22.0 12.5 12.2 10.2 2.2.7	31 32 33 34 35 36 37 38 39 40 40 42 43 44 45 44 45 44 45 44 45 44 50 51 52 53 54 55 55 57 58	: Carbon D Plot ID:	140	W 61 62 63 64 65 66 67 68 69 70 71 72 73 74 75 76 77 78 79 80 81 82 83 84 85 86 87 88	aypoint #	200
1 3 3 4 5 6 7 8 9 9 10 11 11 12 13 13 14 15 16 15 16 17 17 18 19 20 21 22 23 24 22 24 22 24 25 26 27 27	Colgate U Parcel: Sim Sim Sim Sim All Sim Sim BC Sim Sim Sim Sim Sim Sim Sim Sim Sim Sim	Iniversity I HSN DBH 17.4 5.3 12.8 14.3 15.3 22.0 12.5 13.8 15.3 22.0 12.5 12.2 10.2 2.2.7	31 32 33 34 35 36 37 38 39 40 41 42 43 40 41 42 43 44 45 46 47 48 49 50 51 52 53 54 55 55 55	: Carbon D Plot ID:	140	W 61 62 63 64 65 66 76 76 76 77 73 74 75 76 77 78 78 80 81 82 83 84 85 86 87	aypoint #	200

	Parcel:	HEN	7	Plot ID:	141	1.14	avpoint #	¥/3)
	Species	DBH	1	Species	DBH	N N	Species	DB
1	SM	24,4	31	opecies	DBM	61	species	
2	SM	9.3	32			62		-
3	RM	22.9	33		111-0-010-0	63		-
4	AB	6.6	34			64		
5	SM	5.1	35			65		-
6	AB	11.8	36			66		
7	AB	4.7	37			67		
8	AB	4.4	38			68		
9	AB	5.8	39			69		
10	AB	6.0	40			70		
11	AB	14.1	41			71		
12	SM	3.5	42			72	1.1	
13	SUY	6,2	43			73		
14	AB	12.7	44			74		
15	AB	4.5	45			75		
16 17		1/12	46			76		
	AB	4,6	47			77		
18 19	AB	11.3	48			78	-	
20		5,2	49			79 80	-	
21	AB	8,/	51			80		
22	5.1	18,0	52			81	-	
23			53			83	-	
24			54			84		
25			55			85		
26			56	_		86		
27		1	57			87		
28			58			88		
29			59			89		
30			60			90		
tes:_	Colgate Ui	niversity F	Forest	Carbon D	ata Sheet		Date:	4/3
			Forest				1.	1/3
	Parcel:	HSN	Forest	Plot ID:	138	w	aypoint #	890
	Parcel: Species	HSN DBH]				1.	
1[Parcel: Species SM	HSN <u>DBH</u> 29.5]] 31[Plot ID:	138	61	aypoint #	890
1	Parcel: Species SM SM	HSN <u>DBH</u> 29.5 27.8]] 31] 32	Plot ID:	138	61 62	aypoint #	890
1[Parcel: Species SM	HSN DBH 29.5 27.8 21.3]] 31[Plot ID:	138	61	aypoint #	890
1	Parcel: Species SM SM SM SM	HSN <u>DBH</u> 29.5 27.8 21.3 18.5] 31 32 33	Plot ID:	138	61 62 63	aypoint #	890
1 2 3 4	Parcel: Species SM SM SM SM SM SM	HSN <u>DBH</u> 29.5 27.8 21.3 18.5 22.0	31 32 33 34	Plot ID:	138	61 62 63 64	aypoint #	890
1 2 3 4 5 6 7	Parcel: Species SM SM SM SM	HSN <u>DBH</u> 29.5 27.8 21.3 18.5	31 32 33 34 35	Plot ID:	138	61 62 63 64 65	aypoint #	890
1 2 3 4 5 6 7 8	Parcel: <u>Species</u> SM SM SM SM SM SM SM	HSN <u>DBH</u> 29.5 27.8 21.3 18.5 22.0	31 32 33 34 35 36	Plot ID:	138	61 62 63 64 65 66	aypoint #	890
1 2 3 4 5 6 7 8 9	Parcel: <u>Species</u> SM SM SM SM SM SM SM	HSN <u>DBH</u> 29.5 27.8 21.3 18.5 22.0	31 32 33 34 35 36 37 38 39	Plot ID:	138	61 62 63 64 65 66 67	aypoint #	890
1 2 3 4 5 6 7 8 9	Parcel: <u>Species</u> SM SM SM SM SM SM SM	HSN <u>DBH</u> 29.5 27.8 21.3 18.5 22.0	31 32 33 34 35 36 37 38 39 40	Plot ID:	138	61 62 63 64 65 66 67 68 69 70	aypoint #	890
1 2 3 4 5 6 7 8 9 10	Parcel: <u>Species</u> SM SM SM SM SM SM SM	HSN <u>DBH</u> 29.5 27.8 21.3 18.5 22.0	31 32 33 34 35 36 37 38 39 40 41	Plot ID:	138	61 62 63 64 65 66 67 68 69 70 71	aypoint #	890
1 2 3 4 5 6 7 8 9 10 11 12	Parcel: <u>Species</u> SM SM SM SM SM SM SM	HSN <u>DBH</u> 29.5 27.8 21.3 18.5 22.0	31 32 33 34 35 36 37 38 39 40 41 42	Plot ID:	138	61 62 63 64 65 66 67 68 69 70 71 72	aypoint #	890
1 2 3 4 5 6 7 8 9 10 11 12 13	Parcel: <u>Species</u> SM SM SM SM SM SM SM	HSN <u>DBH</u> 29.5 27.8 21.3 18.5 22.0	31 32 33 34 35 36 37 38 39 40 41 42 43	Plot ID:	138	61 62 63 64 65 66 67 68 69 70 71 72 73	aypoint #	890
1 2 3 4 5 6 7 8 9 10 11 12 13 14	Parcel: <u>Species</u> SM SM SM SM SM SM SM	HSN <u>DBH</u> 29.5 27.8 21.3 18.5 22.0	31 32 33 34 35 36 37 38 39 40 41 42 43 44	Plot ID:	138	61 62 63 64 65 66 67 68 69 70 71 72 73 74	aypoint #	890
1 2 3 4 5 6 7 8 9 10 11 12 13 14	Parcel: <u>Species</u> SM SM SM SM SM SM SM	HSN <u>DBH</u> 29.5 27.8 21.3 18.5 22.0	31 32 33 34 35 36 37 38 39 40 41 41 42 43 44 45	Plot ID:	138	61 62 63 64 65 66 67 68 69 70 71 72 73 74 75	aypoint #	890
1 2 3 4 5 6 7 8 9 10 11 12 13 14 15 16	Parcel: <u>Species</u> SM SM SM SM SM SM SM	HSN <u>DBH</u> 29.5 27.8 21.3 18.5 22.0	31 32 33 34 35 36 37 38 39 40 41 42 43 44 45 46	Plot ID:	138	61 62 63 64 65 66 67 68 69 70 71 72 73 74 75 76	aypoint #	890
1 2 3 4 5 6 7 8 9 10 11 12 13 14 15 16 17	Parcel: <u>Species</u> SM SM SM SM SM SM SM	HSN <u>DBH</u> 29.5 27.8 21.3 18.5 22.0	31 32 33 34 35 36 37 38 39 40 41 42 43 44 45 46 47	Plot ID:	138	61 62 63 64 65 66 67 68 69 70 71 72 73 74 75 76 77	aypoint #	890
1 2 3 4 5 6 7 8 9 10 11 12 13 14 15 16 17 18	Parcel: <u>Species</u> SM SM SM SM SM SM SM	HSN <u>DBH</u> 29.5 27.8 21.3 18.5 22.0	31 32 33 34 35 36 37 38 39 40 41 42 43 44 45 46 47 48	Plot ID:	138	61 62 63 64 65 66 67 68 69 70 71 72 73 74 75 76 77 78	aypoint #	890
1 2 3 4 5 6 7 8 9 10 11 12 13 14 15 16 17 18 19	Parcel: <u>Species</u> SM SM SM SM SM SM SM	HSN <u>DBH</u> 29.5 27.8 21.3 18.5 22.0	31 32 33 34 35 36 37 38 39 40 41 42 43 44 45 46 47 48 49	Plot ID:	138	61 62 63 64 65 66 67 68 69 70 71 72 73 74 75 76 77 78 79	aypoint #	890
1 2 3 4 5 6 7 8 9 10 11 12 13 14 15 16 17 18 19 20	Parcel: <u>Species</u> SM SM SM SM SM SM SM	HSN <u>DBH</u> 29.5 27.8 21.3 18.5 22.0	31 32 33 34 35 36 37 38 39 40 41 41 42 43 44 44 45 46 47 48 49 50	Plot ID:	138	61 62 63 64 65 66 67 68 69 70 71 72 73 74 75 76 77 78 79 80	aypoint #	890
1 2 3 4 5 6 7 8 9 10 11 12 13 14 15 16 17 18 19 20 21	Parcel: <u>Species</u> <u>SM</u> <u>SM</u> <u>SM</u> <u>SM</u> <u>SM</u> <u>SM</u>	HSN <u>DBH</u> 29.5 27.8 21.3 18.5 22.0	31 32 33 34 35 36 37 38 39 40 41 42 43 44 45 46 47 48 49 50 51	Plot ID:	138	61 62 63 64 65 66 67 68 69 70 71 72 73 74 75 76 77 78 79 80 81	aypoint #	890
1 2 3 4 5 6 7 8 9 10 11 12 13 14 15 16 17 18 19 20 21 22	Parcel: <u>Species</u> <u>SM</u> <u>SM</u> <u>SM</u> <u>SM</u> <u>SM</u> <u>SM</u>	HSN <u>DBH</u> 29.5 27.8 21.3 18.5 22.0	31 32 33 34 35 36 37 38 39 40 41 42 43 44 45 45 47 48 49 50 51 52	Plot ID:	138	61 62 63 64 65 66 67 68 69 70 71 72 73 74 75 76 77 78 9 80 81 82	aypoint #	890
1 2 3 4 5 6 7 8 9 10 11 12 13 14 15 16 17 18 19 20 21 22 23	Parcel: <u>Species</u> <u>SM</u> <u>SM</u> <u>SM</u> <u>SM</u> <u>SM</u> <u>SM</u>	HSN <u>DBH</u> 29.5 27.8 21.3 18.5 22.0	31 32 33 34 35 36 37 38 39 40 41 42 43 44 45 44 45 44 45 50 51 52 53	Plot ID:	138	61 62 63 64 65 66 67 68 69 70 71 72 73 74 75 76 77 78 79 80 81 82 83	aypoint #	890
1 2 3 4 5 6 7 7 8 9 10 11 12 13 14 15 16 17 18 9 20 21 22 23 24	Parcel: <u>Species</u> <u>SM</u> <u>SM</u> <u>SM</u> <u>SM</u> <u>SM</u> <u>SM</u>	HSN <u>DBH</u> 29.5 27.8 21.3 18.5 22.0	31 32 33 34 35 36 37 38 39 40 41 42 43 44 44 45 46 47 48 49 50 51 52 53 53 54	Plot ID:	138	61 62 63 64 65 66 67 68 69 70 71 72 73 74 75 76 77 78 79 80 81 82 83 84	aypoint #	890
1 2 3 4 5 6 7 8 9 10 11 12 13 14 15 16 17 18 19 20 21 21 22 23 24 25	Parcel: <u>Species</u> <u>SM</u> <u>SM</u> <u>SM</u> <u>SM</u> <u>SM</u> <u>SM</u>	HSN <u>DBH</u> 29.5 27.8 21.3 18.5 22.0	31 32 33 34 35 36 37 38 39 40 41 42 43 44 45 46 47 48 49 50 51 52 53 54 55	Plot ID:	138	61 62 63 64 65 66 67 68 69 70 71 72 73 74 75 76 77 78 79 80 81 82 83 84 85	aypoint #	890
1 2 3 4 5 6 7 8 9 10 11 12 13 14 15 16 17 18 19 20 21 22 23 24 25 26	Parcel: <u>Species</u> <u>SM</u> <u>SM</u> <u>SM</u> <u>SM</u> <u>SM</u> <u>SM</u>	HSN <u>DBH</u> 29.5 27.8 21.3 18.5 22.0	31 32 33 34 35 36 37 38 39 40 41 42 43 44 45 46 47 48 49 50 51 52 53 54 55 55 56	Plot ID:	138	61 62 63 64 65 66 67 68 69 70 71 72 73 74 75 76 77 78 79 80 81 82 83 84 85 86	aypoint #	890
1 2 3 4 5 6 7 8 9 10 11 12 13 14 15 16 17 18 19 20 21 22 23 24 25 26 27	Parcel: <u>Species</u> SM SM SM SM SM SM SM	HSN <u>DBH</u> 29.5 27.8 21.3 18.5 22.0	31 32 33 34 35 36 37 38 39 40 41 42 43 44 44 45 46 47 48 49 50 51 52 53 54 55 56 55 57	Plot ID:	138	61 62 63 64 65 66 67 68 69 70 71 72 73 74 75 76 77 78 80 81 82 83 84 85 86 87	aypoint #	890
1 2 3 4 5 6 7 8 9 10 11 12 13 14 15 16 17 18 19 20 21 22 23 24 25 26 27 28	Parcel: <u>Species</u> SM SM SM SM SM SM SM	HSN <u>DBH</u> 29.5 27.8 21.3 18.5 22.0	31 32 33 34 35 36 37 38 39 40 41 42 43 44 44 45 46 47 48 49 50 51 52 53 54 55 55 57 58	Plot ID:	138	61 62 63 64 65 66 67 68 69 70 71 72 73 74 75 76 77 78 9 80 81 82 83 84 85 86 87 88	aypoint #	890
1 2 3 4 5 6 7 8 9 10 11 12 13 14 15 16 17 18 19 20 21 22 23 24 25 26 27	Parcel: <u>Species</u> SM SM SM SM SM SM SM	HSN <u>DBH</u> 29.5 27.8 21.3 18.5 22.0	31 32 33 34 35 36 37 38 39 40 41 42 43 44 44 45 46 47 48 49 50 51 52 53 54 55 56 55 57	Plot ID:	138	61 62 63 64 65 66 67 68 69 70 71 72 73 74 75 76 77 78 80 81 82 83 84 85 86 87	aypoint #	890











Parcel: HSN Plot ID: 137 Waypoint # Species DBH Species DBH Species	891
	DBH
Sm 10.9 31 RM 3,9 61	UBH
Sm 8.0 33 WA 7.7 63 Sm 2.4 34 Km 9.5 64	
Sm 7,2 35 RM 8,7 65	
SM 4.5 36 W4 5.7 66	
Km 9,6 37 WA 3,2 67	
Sm 5,0 38 5m 3 / 68	
RM 9.3 40 70	
Rny 8,9 41 71	
RM 12.0 42 72	
SM 5.2 43 73	
SMy 5.7 44 74	
24/ 210 10	
<u>JNJ 3,2</u> 47 77	
Shy 41,7 48 78	
514 7.9 49 79	
SW 3.7 50 80	
Sny 4.3 51 81	
RM 8.8 54 84	
Smy 4.6 55 85	
SM 6.8 56 86	
SH 57 87	
Sun 40 58 88	
Sing 40 58 88 Ring 3.2 59 89	
Str. 40 88 88 RM, 3,2 59 89 Style 50 90 Stake missing resoft	4/2/19
Str.p 40 52 59 88 89 90 90	<u>4/3/18</u>
Corp. # 0 58 88 88 RMI 3.2 59 89 89 SMI 5.0 60 90 90 Sfa/ke mussement Frescef Date: Date: Colgate University Forest Carbon Carta Sheet Date: Date: Date: Parcel: Hox N Pilot ID: 144 Waypoint #	896
Gray 40 58 88 88 RMJ 37.2 59 69 59 59 59 59 50 <td< td=""><td></td></td<>	
Strip 40 58 88 88 RMJ 37.2 59 89 90 State midsawd 1050d 90 0 State midsawd 1050d 90 0 Colgate University Forest Carbon Data Sheet Data: Data: Parcel: ASA/ Plot ID: 114 Wavpoint # Species DBH Species DBH Species Gran 7.5 31 Gr 52 1	896
Grup 40 58 88 88 RMI 37.2 59 69 50 <td< td=""><td>896</td></td<>	896
Gray 4/Q 5/8 88 88 RMI 3.2 5/9 8/9 9/9 Style 5.0 6/0 90 90 Style musseed 11/2/2 9 90 Style musseed 11/2/2 9 90 Space: Parcel: Address Plot ID: 144 Spacint # Space: DBH Species DBH Species 51 - Stru 12.2 31 5 52 - - - Stru 12.2 32 stru 1.0 62 - -	896
Gray 4/0 5/8 88 88 RM1 37.2 59 89 90 Sty 5.0 60 300 300 State missing Missing Missing Date: Parcel: ASA/ Plot ID: 114 Species Date: Species DBH Species DBH Species DBH Species String 1.2,7 3 Spin 5,2 61 - String 1.2,7 3 Ref. 9,3 65 -	896
Grave 4/0 5/8 88 88 RMI 3.2 5.9 89 89 Sry 5.0 60 90 90 Srave 5.0 60 90 90 Srave 7.5 60 90 90 State mussee Prescet Date: Date: Parcel: DBH Species DBH Species: Coligant 1.2 State 7.1 31 Species: DBH Species: 5.4 State 7.1 32 State 7.6 63 5.2 63 State 7.4 33 Att 7.2 64 65 65 65 65 65 65 65 65 65 65 65	896
Gray 40 58 88 88 RMI 37.2 59 89 90 Style 5.0 60 90 90 State missing Mission 910 910 Species DBH Species DBH Species State 12.9 2 style 10 12 State 12.9 3 State 92 12 State 12.9 3 State 92 12 State 12.9 3 State 92 12 12 State 12.9 3 State 12 12 12 12 12 12 12 12 12 12 12 12 12 12 12 <	896
Grave 4/0 5/8 6/8 6/8 6/8 RMr 3.2 5.9 6/9 90 90 State mussion Mascal 90 90 90 State Mascal 90 90 90 90 State 90 90 90 90 90 90 State 90 90 90 90 90 90 90 State 90 90 90 90 90 90 90 90 90<	896
Corr 4 0 88 88 88 88 RM1 37.2 59 89 90 300 State missing 118.04 300 300 300 State missing 118.04 300 300 300 300 State missing 118.04 Waypoint # Date:: Date:: Species DBH Species DBH Species DBH Species DBH Species DBH Species DBH Species DBH Species DBH Species DBH Species DBH Species DBH Species DBH Species DBH Species DBH Species DBH Species Sp	896
Corr 4 0 88 88 88 88 RM1 37.2 59 89 90 300 State missing 118.04 300 300 300 State missing 118.04 300 300 300 300 State missing 118.04 Waypoint # Date:: Date:: Species DBH Species DBH Species DBH Species DBH Species DBH Species DBH Species DBH Species DBH Species DBH Species DBH Species DBH Species DBH Species DBH Species DBH Species DBH Species Sp	896
Circy 4 O 5 B 8 B 8 B RM1 37.2 59 59 59 59 Sry 5.0 60 300 30 30 State missing Missing Missing 105 cfr 300 State missing Missing 105 cfr 300 30 30 State missing Missing 105 cfr 300 30 30 Species DBH Species DBH Species 30 50 <	896
Char 4 O 5 B 8 B <td>896</td>	896
City 40 58 88 88 88 RM1 37.2 59 69 300 300 State missing Missing Missing District District Parcet: HS/H Single University Forest Carbon Data Sheet District District Parcet: HS/H Single University Forest Carbon Data Sheet District District Species DBH Species DBH Species DBH Species DBH Species DBH Species DBH Strut 12,1 33 Art 52 61 Strut 12,1 33 Species DBH Species 64 Strut 12,1 33 Species 64 Strut 12,1 33 Species 64 Strut 12,1 38 Strut Stru	896
$\begin{array}{c c c c c c c c c c c c c c c c c c c $	896
$\begin{array}{c ccccccccccccccccccccccccccccccccccc$	896
$\begin{array}{c c c c c c c c c c c c c c c c c c c $	896
$\begin{array}{c c c c c c c c c c c c c c c c c c c $	896
$ \begin{array}{c c c c c c c c c c c c c c c c c c c $	896
$\begin{array}{c c c c c c c c c c c c c c c c c c c $	896
$ \begin{array}{c c c c c c c c c c c c c c c c c c c $	896
$\begin{array}{c c c c c c c c c c c c c c c c c c c $	896
$\begin{array}{c c c c c c c c c c c c c c c c c c c $	896
$\begin{array}{c c c c c c c c c c c c c c c c c c c $	896
$\begin{array}{c c c c c c c c c c c c c c c c c c c $	896
$ \begin{array}{c c c c c c c c c c c c c c c c c c c $	896
$ \begin{array}{c c c c c c c c c c c c c c c c c c c $	896
$ \begin{array}{c c c c c c c c c c c c c c c c c c c $	896
$ \begin{array}{c c c c c c c c c c c c c c c c c c c $	896
$ \begin{array}{c c c c c c c c c c c c c c c c c c c $	896
$ \begin{array}{c c c c c c c c c c c c c c c c c c c $	896
$ \begin{array}{c c c c c c c c c c c c c c c c c c c $	896
$ \begin{array}{c c c c c c c c c c c c c c c c c c c $	896
$\begin{array}{c c c c c c c c c c c c c c c c c c c $	896

Species DBH Species DBH Species DBH 1 Mdl N/d $Sdecies$ DBH Species DBH 3 $Sdecies$ $Sdecies$ DBH Species DBH Species DBH 3 $Sdecies$ $Sdecies$ $Sdecies$ DBH Species DBH 3 $Sdecies$ $Sdecies$ $Sdecies$ DBH Species DBH 4 $ddecies$ $Sdecies$ $Sdecies$ DBH Species DBH 5 $Symithingle Sdecies$ $Sdecies$ $Sdecies$ DBH Species DBH 5 $Symithingle Sdecies$ $Sdecies$ $Sdecies$ DBH Sdecies DBH 5 $Sdecies$ $Sdecies$ $Sdecies$ DBH Sdecies DBH 10 $Sdecies$ $Sdecies$ $Sdecies$ $Sdecies$ Date: Sdecies 11 $Sdecies$ $Sdecies$ $Sdecies$ DBH Sdecies		Parcel:	HSW	1	Plot ID:	145] W	avpoint #	892
1 ydf yfd ydf $ydff$				2			_ ••		
$\begin{array}{c c c c c c c c c c c c c c c c c c c $	1			1 21			1 ~ [species	UBR
$\begin{array}{c c c c c c c c c c c c c c c c c c c $			4.1		SB	8.3	1		
$\begin{array}{c c c c c c c c c c c c c c c c c c c $				1		1.9		-	2
						3.4			
$ \begin{array}{c c c c c c c c c c c c c c c c c c c $						33			
$\begin{array}{c c c c c c c c c c c c c c c c c c c $					SM	85			- L
$ \begin{array}{c c c c c c c c c c c c c c c c c c c $			4.2		SM	7.2	66		
8 S^{eff} 4^{eff} 38^{eff} 7.9 68^{eff} 10 56^{eff} 7.6^{eff} 40^{eff} 32^{eff} 69^{eff} 11 56^{eff} 7.6^{eff} 40^{eff} 32^{eff} 71^{eff} 10^{eff} 12 58^{eff} 6.4^{eff} 41^{eff} 52^{eff} 71^{eff} 10^{eff} 13 82^{eff} 6.4^{eff} 42^{eff} 32^{eff} 72^{eff} 10^{eff} 13 $Seff$ 52^{eff} 43^{eff} 58^{eff} 72^{eff} 10^{eff} 14 $Seff$ 52^{eff} 44^{eff} 10^{eff} 72^{eff} 10^{eff} 15 58^{eff} 52^{eff} 51^{eff} 88^{eff} 78^{eff} 10^{eff} 16 59^{eff} 53^{eff} 53^{eff} 88^{eff} 10^{eff} 10^{eff} 18 59^{eff} 55^{eff} 56^{eff} 88^{eff} 10^{eff} 10^{eff} 10^{eff} 20 50^{eff} 56^{eff} 88^{eff} 10^{eff}		AR	7,2	37	SM	6.3	67		
9 $\frac{9}{M}$ $\frac{9}{M}$ $\frac{3}{2}$ $\frac{39}{M}$ $\frac{WA}{M}$ $\frac{3}{2}$ $\frac{69}{M}$ 11 $5g$ $6.4'$ 41 $5u$ $4'_{12}$ 71 1 1 1 1 1 1 1 1 1		SM		38	514		68		1
$ \begin{array}{c c c c c c c c c c c c c c c c c c c $	9	WA	BD	39			69		
11 5gl 6.4' 41 Sut 4'1 71 13 BC 8.4' 41 Sel 73 71 13 BC 8.4' 43 Sel 7.8' 73 74 14 OST 4.3' Sel 7.8' 73 74 74 15 Sel 5.2' 45 C.2' 46 76 75 77 16 Swit S.2' 46 C.7' 74 77 77 77 18 Swit S.1' 48 78 78 79 79 79 79 79 79 79 79 79 79 79 79 74 74 74 74 74 74 74 74 74 75 77 77 77 77 77 77 77 74 74 74 74 74 74 74 74 74 74 74 74 74 74 74 74 74 75 75 75 75	10			40			70		1.
12 Sm. f_{+} <th< td=""><td>11</td><td></td><td></td><td>41</td><td></td><td>47</td><td></td><td></td><td></td></th<>	11			41		47			
13 \underline{GC} $\underline{I_1}$ \underline{SB} \underline{IB}	12			42				-	-
14 OST H_3^2 44 SR 70° 74° 15 Sya Sya 45° $G_{2}A^{\circ}$ 70° 76° 15 Sya Sya 46° 75° 76° 76° 16 Sya 32° 47° 77° 76° 76° 18 Sya 32° 47° 78° 78° 78° 19 $4M^{\circ}$ 22° 49° 78° 80° 78° 23 Syc 52° 53° 83° 83° 16° 23 Syc° 53° 53° 83° 16° 16° 24 Syc° 55° 58° 88° 16° 16° 25 Syc° 55° 88° 16° 16° 16° 25 Syc° 55° 15° 16° 16° 16° 16° 16° 16°			01						-
15 5g. $\zeta \ge 45$ ζ_3A $(0, p)$ 75 17 5y. ζ_4 47 77 76 18 5y. ζ_4 47 77 76 19 5y. ζ_4 47 77 76 19 5y. ζ_4 47 77 76 19 5y. ζ_4 47 77 78 19 5y. ζ_4 48 78 78 19 5y. ζ_4 80 78 78 10 5y. 53 88 81 78 22 5y. 54 84 78 78 23 5y. 556 86 88 79 24 5y. 5y. 58 88 79 79 28 5y. 56 86 88 79 79 28 5y. 59 89 88 79 79 28 5y. 59 89 89 79 79			8.4			7.8			-
10 $\frac{5}{24}$ $\frac{5}{24}$ $\frac{4}{25}$ $\frac{7}{16}$ 18 $\frac{5}{24}$ $\frac{5}{24}$ $\frac{7}{16}$ $\frac{7}{16}$ 18 $\frac{5}{24}$ $\frac{5}{25}$ $\frac{5}{25}$ $\frac{7}{16}$ $\frac{7}{16}$ 19 $\frac{6}{47}$ $\frac{7}{25}$ $\frac{5}{26}$ $\frac{8}{26}$ $\frac{7}{16}$ 20 $\frac{5}{27}$ $\frac{6}{27}$ $\frac{5}{25}$ $\frac{8}{26}$ $\frac{7}{16}$ 21 $\frac{6}{16}$ $\frac{6}{27}$ $\frac{8}{28}$ $\frac{7}{16}$ $\frac{8}{28}$ $\frac{7}{16}$ 23 $\frac{6}{27}$ $\frac{7}{2}$ $\frac{3}{2}$ $\frac{5}{26}$ $\frac{8}{2}$ $\frac{7}{16}$ 24 $\frac{6}{27}$ $\frac{5}{2}$ $\frac{8}{2}$ $\frac{7}{16}$ $\frac{8}{2}$ $\frac{7}{16}$ 25 $\frac{6}{27}$ $\frac{5}{2}$ $\frac{8}{2}$ $\frac{7}{16}$ $\frac{7}{2}$ 26 $\frac{5}{26}$ $\frac{5}{2}$ $\frac{6}{2}$ $\frac{7}{2}$ $\frac{8}{2}$ $\frac{7}{16}$ 26 $\frac{1}{2}$ $\frac{5}{2}$ $\frac{1}{2}$ $\frac{5}{2}$ $\frac{5}{2}$ $\frac{5}{2}$ 26 $\frac{5}{2}$ $\frac{5}{2}$ $\frac{5}{2}$ $\frac{5}{2}$			4,5						-
17 54 3.1 47 77 18 54 47 77 78 18 54 47 77 78 18 54 53 88 78 19 647 72 48 78 19 647 72 48 78 10 647 75 53 88 78 12 57 84 78 52 82 12 577 84 84 78 52 12 577 54 84 78 55 12 577 55 88 84 78 12 577 87 87 88 78 12 577 87 88 78 78 13 56 56 86 88 78 14 58 88 78 78 78 15 58 88 78 78 78 16 76 78 87 78			5.2		(PA	10.D		-	
18 341 5.3 48 78 19 447 5.3 48 78 19 447 2.5 49 79 79 10 552 50 80 78 78 10 552 52 50 80 1 11 552 53 83 81 1 12 574 75 84 1 1 12 574 75 84 1 1 12 574 75 84 1 1 23 567 53 83 1 1 1 24 574 75 55 85 85 1 1 26 574 55 85 85 1 <			3.5						
$\begin{array}{c c c c c c c c c c c c c c c c c c c $								Se	2
$\begin{array}{c c c c c c c c c c c c c c c c c c c $								124	
$\begin{array}{c c c c c c c c c c c c c c c c c c c $									a star
21 \mathbb{C}^{N_H} $\mathbb{B}[\mathcal{E}]$ \mathbb{S}_1 \mathbb{S}_1 \mathbb{S}_1 23 \mathbb{S}^{M_H} \mathbb{S}^{J_H} \mathbb{S}_2 \mathbb{S}_3 \mathbb{B}_3 \mathbb{B}_2 23 \mathbb{S}^{M_H} \mathbb{S}^{J_H} \mathbb{S}_2 \mathbb{S}_3 \mathbb{B}_3 \mathbb{B}_4 \mathbb{P}_4 24 \mathbb{S}^{M_H} \mathbb{S}_2 \mathbb{S}_3 \mathbb{B}_3 \mathbb{B}_4 \mathbb{P}_4 25 \mathbb{S}^{M_H} \mathbb{S}_4 \mathbb{S}_5 \mathbb{B}_8 \mathbb{B}_4 \mathbb{P}_4 28 \mathbb{S}^{M_H} \mathbb{S}_4 \mathbb{S}_5 \mathbb{B}_8 \mathbb{B}_4 \mathbb{P}_4 <td< td=""><td></td><td>SVC</td><td></td><td></td><td></td><td></td><td>80</td><td></td><td></td></td<>		SVC					80		
$\begin{array}{c ccccccccccccccccccccccccccccccccccc$	21			51					2
$\begin{array}{c ccccccccccccccccccccccccccccccccccc$						-			5
$\begin{array}{c c c c c c c c c c c c c c c c c c c $			3.5					0	0 V
$\begin{array}{c c c c c c c c c c c c c c c c c c c $			4.7				1 L	- 8	1
$\begin{array}{c c c c c c c c c c c c c c c c c c c $			3.2				1 mil		1 1
$\begin{array}{c c c c c c c c c c c c c c c c c c c $			26			1.		-24)	
28 50 62 56 88 7 28 50 58 58 58 58 58 29 62 4,0 59 58 58 58 29 56 4,0 59 58 58 59 58 20 56 4,0 59 58 58 59 58 20 56 4,0 59 58 </td <td></td> <td></td> <td>2.0</td> <td></td> <td></td> <td></td> <td></td> <td>5</td> <td>-</td>			2.0					5	-
$\begin{array}{c c c c c c c c c c c c c c c c c c c $	~ L							0	-
$\begin{array}{c c c c c c c c c c c c c c c c c c c $	28	SM	6.2	58			88		S
tep lined Colgate University Forest Carbon Data Sheet Date: $\frac{1}{\sqrt{2}}$ Parcel: $\frac{1}{\sqrt{2}}$ Parcel: $\frac{1}{\sqrt{2}}$ Waypoint # Det Species DBH									
$\begin{array}{c c c c c c c c c c c c c c c c c c c $	30	SB	4.0 9.5	60	+ 12 p. 1 e	ud			
$\begin{array}{c c c c c c c c c c c c c c c c c c c $	30 tes:	SB Stak	4.0 9.5 	60)			90	Date:	4/30
$\begin{array}{c ccccccccccccccccccccccccccccccccccc$	30 tes:	SØ Stak Coigate U	4.0 9.5 * wissiv	60)	Carbon D	ata Sheet	90		
$\begin{array}{c ccccccccccccccccccccccccccccccccccc$	30 tes:	SB Stak Coigate U Parcel:	4.0 9.5 	60)	Carbon D Plot ID:	ata Sheet	90	aypoint #	88
$\begin{array}{c ccccccccccccccccccccccccccccccccccc$	30 tes:	Sø Stat Coigate U Parcel: Species	4.0 9.5 *	60 orest	Carbon D Plot ID:	ata Sheet] 90] w	aypoint #	
$\begin{array}{c ccccccccccccccccccccccccccccccccccc$	30 tes:	SB State Coigate U Parcel: Species SM	4.0 9.5 4.0 1.5 4.5 1.5 1.5 1.5 1.5 1.5 1.5 1.5 1	60[Carbon D Plot ID:	ata Sheet	90] w] 61	aypoint #	88
$ \begin{array}{c ccccccccccccccccccccccccccccccccccc$	30 tes:	Sø Stat Coigate U Parcel: <u>Species</u> Sm Sm	4.0 9.5 4.0 1.5 4.5 1.5 1.5 1.5 1.5 1.5 1.5 1.5 1	60 orest 31 32	Carbon D Plot ID:	ata Sheet	90 W 61 62	aypoint #	88
$ \begin{array}{c ccccccccccccccccccccccccccccccccccc$	30 tes:	SB State Coigate U Parcel: Species SM SM SM	4.0 9.5 	60 orest	Carbon D Plot ID:	ata Sheet	90 0 0 0 0 0 0 0 0 0	aypoint #	88
$\begin{array}{c ccccccccccccccccccccccccccccccccccc$	30 tes: 1 2 3 4	SB State Coigate U Parcel: Species SM SM SM SM	4.0 9.5 miversity F HSN DBH 10, 7 9, 6 4.2 9, 7	60 orest 31 32 33 34	Carbon D Plot ID:	ata Sheet	90 90 61 62 63 64	aypoint #	88
	30 tes:	SB Stak Coigate U Parcel: Species SM SM SM SM SM	4.0 9.5 miversity F. HSN DBH 70, 7 9, 6 4.2 9, 7 11, 7	60 00 00 00 00 00 00 00 00 00	Carbon D Plot ID:	ata Sheet	90 01 01 02 03 04 05	aypoint #	88
	30 tes:	SB State Coigate U Parcel: Species SM SM SM SM SM	4.0 9.5 	60 00 00 00 00 00 00 00 00 00	Carbon D Plot ID:	ata Sheet	90 01 01 02 03 03 04 05 06	aypoint #	88
$\begin{array}{c c c c c c c c c c c c c c c c c c c $	30 tes: 1 2 3 4 5 6 7	SB State Coigate U Parcel: SP SM SM SM SM SM SM SM	4.0 9.5 	60 31 32 33 34 35 36 37	Carbon D Plot ID:	ata Sheet	90 61 62 63 64 65 66 66 67	aypoint #	88
$\begin{array}{c ccccccccccccccccccccccccccccccccccc$	30 1 2 3 4 5 6 7 8	SB State Coigate U Parcel: Species SM SM SM SM SM SM SM	4.0 9.5 - wiss - wi	60 00 00 00 00 00 00 00 00 00	Carbon D Plot ID:	ata Sheet	90 0 61 62 63 64 65 66 67 68	aypoint #	88
$\begin{array}{c ccccccccccccccccccccccccccccccccccc$	30 1 2 3 4 5 6 7 8 9	SB State Coigate U Parcel: Species SM SM SM SM SM SM SM	4.0 9.5 - wiss - wi	60 00rest 31 32 33 34 35 36 37 38 39	Carbon D Plot ID:	ata Sheet	90 0 61 62 63 64 65 66 67 68	aypoint #	88
$\begin{array}{c ccccccccccccccccccccccccccccccccccc$	30 1 2 3 4 5 6 7 8 9	SB State Coigate U Parcel: Species SM SM SM SM SM SM SM SM SM RM	4.0 9.5 	60 00rest 31 32 33 34 35 36 37 38 39	Carbon D Plot ID:	ata Sheet	90 01 02 03 04 05 06 05 06 06 07 08 09 09 00 00 00 00 00 00 00 00	aypoint #	88
$\begin{array}{c ccccccccccccccccccccccccccccccccccc$	30 1 2 3 4 5 6 7 8 9 10	SB State Coigate U Parcel: Species SM SM SM SM SM SM SM SM SM NM NM	4.0 9.5 	60 01 31 32 33 34 35 36 37 38 39 40	Carbon D Plot ID:	ata Sheet	90 W 61 62 63 64 65 66 67 68 69 70	aypoint #	88
$ \begin{array}{c ccccccccccccccccccccccccccccccccccc$	30 1 2 3 4 5 6 7 8 9 10 11	SB State Colgate U Parcel: Species SM SM SM SM SM SM SM SM SM SM M M M M	4.0 9.5 	60 31 32 33 34 35 36 37 38 39 40 41	Carbon D Plot ID:	ata Sheet	90 W 61 62 63 64 65 66 67 68 69 70 71	aypoint #	88
$\begin{array}{c ccccccccccccccccccccccccccccccccccc$	30 1 2 3 4 5 6 7 8 9 10 11 12	SB State Parcel: Specel: SM SM SM SM SM SM SM SM SM SM SM SM SM	4.0 9.5 miversity F. <u>HSN</u> <u>DBH</u> 10,7 9.6 4.7 11.7 3.8 11.7 3.8 11.7 3.8 11.7 3.8 11.7 3.8 11.7 1.5 1.5 1.5 1.5 1.5 1.5 1.5 1.5	60 31 32 33 34 35 36 37 38 39 40 41 42	Carbon D Plot ID:	ata Sheet	90 W 61 62 63 64 65 66 67 68 69 70 71 72	aypoint #	88
16 \mathcal{R}_{M1} $172, \beta$ 46 76 17 \mathcal{S}_{M1} \mathcal{Z}_{L} 47 77 18 \mathcal{S}_{M1} \mathcal{S}_{L} 48 78 19 \mathcal{S}_{M1} \mathcal{S}_{L} 48 78 20 \mathcal{S}_{M1} \mathcal{S}_{L} 51 81 22 \mathcal{S}_{M1} \mathcal{S}_{L} 51 81 23 \mathcal{S}_{M2} \mathcal{S}_{L} 53 83 24 \mathcal{S}_{M2} \mathcal{S}_{L} 54 84 25 \mathcal{T}_{M1} \mathcal{S}_{L} 55 85 26 \mathcal{T}_{M2} \mathcal{S}_{L} 56 86	30 1 2 3 4 5 6 7 8 9 10 11 12 13	SB Stake Coigate U Parcel: Species SM SM SM SM SM SM SM SM SM SM SM SM SM	4.0 9.5 7.8 1.0 1.0 9.2 1.0 9.2 1.0 9.2 1.0 9.8 1.0 9.8 1.0 9.8 1.0 9.8 1.0 9.8 1.0 9.8 1.0 9.8 1.0 1.0 1.0 1.0 1.0 1.0 1.0 1.0	60 31 32 33 34 35 36 37 38 39 40 41 42 43	Carbon D Plot ID:	ata Sheet	90 W 61 62 63 64 65 66 67 68 69 70 71 72 73	aypoint #	88
$\begin{array}{c ccccccccccccccccccccccccccccccccccc$	30 1 2 3 4 5 6 7 8 9 10 11 12 13 14	SB State Parcel: SPM SM SM SM SM SM SM SM SM SM SM SM SM SM	4.0 9.5 miversity F. HLSN DBH 70, 7 9,2 4,2 4,2 4,2 11.0 9,2 11.0 9,2 11.0 9,2 11.0 9,2 11.0 9,2 11.0 9,2 11.5 12.5 14.5	60 31 32 33 34 35 36 37 38 39 40 41 42 43 44	Carbon D Plot ID:	ata Sheet	90 W 61 62 63 64 65 66 67 68 70 71 72 73 74	aypoint #	88
$\begin{array}{c ccccccccccccccccccccccccccccccccccc$	30 tes: 1 2 3 4 5 6 7 8 9 10 11 12 13 14 15	SB State Colgate U Parcel: SPECIES SM SM SM SM SM SM SM SM SM SM SM SM SM	4.0 9.5 - wisser HSN DBH 19.2 4.7 11.7 9.2 4.7 11.0 9.2 9.4 11.0 9.8 11.0 9.8 11.0 9.8 11.0 9.8 11.0 9.8 11.0 14.5	60 31 32 33 34 35 36 37 38 39 40 41 42 43 44 45	Carbon D Plot ID:	ata Sheet	90 W 61 62 63 64 65 66 67 68 69 70 71 72 73 74 75	aypoint #	88
	30 tes: 1 2 3 4 5 6 7 8 9 10 11 12 13 14 15 16	SB State Colgate U Parcel: Species Sm Sm Sm Sm Sm Sm Sm Sm Sm Sm Sm Sm Sm	4.0 9.5 2 missing HSN DBH 10,7 9.6 4.2 11.0 9.2 11.0 9.2 11.0 9.2 11.0 9.8 11.0 9.8 11.0 9.8 11.5 14.5 1	60 31 32 33 34 35 36 37 38 39 40 41 42 43 44 45 46	Carbon D Plot ID:	ata Sheet	90 W 61 62 63 64 65 66 67 68 69 70 71 72 73 74 75 76	aypoint #	88
20 Set QU S0 80 21 Set QU S0 80 22 Set S1 81 81 22 Set QU S2 82 23 Set Z4 S40 S4 24 Set X2 S4 83 25 Set 82 83 26 Set X2 S4 84 25 Set 85 85 85 26 Set R2 55 85 26 Set R2 56 86	30 tes: 1 2 3 4 5 6 7 8 9 10 11 12 13 14 15 16 17	SB Stable Coligate U Parcel: Smetics Sm Sm Sm Sm Sm Sm Sm Sm Sm Sm Sm Sm Sm	4.0 9.5 - wisser HSN DBH 10,7 9,7 4,7 11,7 11,7 3.8 11,0 9,2- 11,8 11,8 9,2- 11,8 11,8 9,2- 11,8 14,5 14,	60 31 32 33 34 35 36 37 38 39 40 41 42 43 44 45 46 47	Carbon D Plot ID:	ata Sheet	90 W 61 62 63 64 65 66 66 67 68 69 70 71 72 73 74 75 76 77	aypoint #	88
$\begin{array}{c ccccccccccccccccccccccccccccccccccc$	30 tes: 1 2 3 4 5 6 7 8 9 10 11 12 13 14 15 16 17 18	SB Stable Coligate U Parcel: Smetics Sm Sm Sm Sm Sm Sm Sm Sm Sm Sm Sm Sm Sm	4.0 9.5 - wisser HSN DBH 10,7 9,7 4,7 11,7 11,7 3.8 11,0 9,2- 11,8 11,8 9,2- 11,8 11,8 9,2- 11,8 14,5 14,	60 31 32 33 34 35 36 37 38 39 40 41 42 43 44 45 46 47 48	Carbon D Plot ID:	ata Sheet	90 W 61 62 63 64 65 66 67 70 71 72 73 74 75 76 77 78	aypoint #	88
21 SM &ST 51 81 22 SM &S0 52 82 23 SM ZY 53 83 24 SM XY 54 64 25 FM XY.2 54 54 25 SM XY.2 55 85 26 SM RA 56 86	30 tes: 1 2 3 4 5 6 7 8 9 10 11 12 13 14 15 16 17 18 19	SB State Species SM SM SM SM SM SM SM SM SM SM SM SM SM	4.0 4.5 4.5 4.5 4.5 4.5 4.5 4.5 4.5	60 31 32 33 34 35 36 37 38 39 40 41 42 43 44 45 46 47 48 49	Carbon D Plot ID:	ata Sheet	90 61 62 63 64 65 66 66 67 68 69 70 71 72 73 74 75 76 77 77 78 79	aypoint #	88
22 Sriv & ℓ u 52 & 82 23 Sriv X f 53 & 83 24 Sriv X f 53 & 83 25 Sriv X f 55 & 85 26 Sriv X f 55 & 85 25 Sriv X f 56 & 86	30 tes: 1 2 3 4 5 6 7 8 9 10 11 12 13 14 15 16 17 18 19 20	SB State Secies SM SM SM SM SM SM SM SM SM SM SM SM SM	4.0 9.5 1.5 1.5 1.5 1.5 1.5 1.5 1.5 1	60 31 32 33 34 35 36 37 38 39 40 41 42 43 44 43 44 45 46 47 48 49 50	Carbon D Plot ID:	ata Sheet	90 61 62 63 64 65 66 66 67 68 69 70 71 72 73 74 75 76 77 77 78 79	aypoint #	88
23 54y ZY 53 83 24 54y Y,Z 54 64 25 54y 9,Z 55 85 26 54y 7,Z 55 85 26 54y 7,Z 56 86	30 tes: 1 2 3 4 5 6 7 8 9 10 11 12 13 14 5 16 7 8 9 10 11 12 13 14 5 16 7 8 9 10 11 12 13 14 5 16 7 17 10 10 10 10 10 10 10 10 10 10 10 10 10	SB State Parcelis SSM SM SM SM SM SM SM SM SM SM SM SM SM	4.0 9.5 9.5 1.5 1.5 1.5 1.5 1.5 1.5 1.5 1	60 31 32 33 34 35 36 37 38 39 40 41 42 43 44 43 44 45 46 47 48 49 50	Carbon D Plot ID:	ata Sheet	90 0 0 0 0 0 0 0 0 0 0 0 0 0	aypoint #	88
24 Stag ¥2 54 84 25 Sty 10,3 55 85 26 Sty R2 56 86	30 tes: 1 2 3 4 5 6 7 8 9 10 11 12 13 14 5 16 7 8 9 10 11 12 13 14 5 16 7 8 9 10 11 12 13 14 5 16 7 17 10 10 10 10 10 10 10 10 10 10 10 10 10	SB State Species Sm Sm Sm Sm Sm Sm Sm Sm WA Sm WA Sm WA Sm Sm Sm Sm Sm Sm Sm Sm Sm Sm Sm Sm Sm	4.0 9.5 9.5 1.5 1.5 1.5 1.5 1.5 1.5 1.5 1	60 31 32 33 34 35 36 37 38 39 40 41 42 43 44 44 45 46 47 48 49 50 51	Carbon D Plot ID:	ata Sheet	90 01 02 02 02 02 02 02 02 02 02 02	aypoint #	88
25 5m 10.3 55 85 26 5m 12.3 56 86	30 tes: 1 2 3 4 5 6 7 8 9 10 11 12 13 14 15 16 7 18 19 20 21 22	Se stati Species Sm Sm Sm Sm Sm Sm Sm Sm Sm Sm Sm Sm Sm	4.0 9.5 1.5 1.5 1.5 1.5 1.5 1.5 1.5 1	60 31 32 33 34 35 36 37 38 39 40 41 42 43 44 45 46 47 48 49 50 51 52	Carbon D Plot ID:	ata Sheet	90 WW 61 62 63 64 65 66 66 67 68 69 70 71 72 73 74 75 76 77 78 79 80 81 82	aypoint #	88
26 Smg 12 3 56 86	30 tes: 1 2 3 4 5 6 7 8 9 0 10 11 12 13 14 15 16 17 18 19 20 20 21 22 23	Se state Species Second Sm Sm Sm Sm Sm Sm Sm Sm Sm Sm Sm Sm Sm	4.0 9.5 9.5 9.5 9.5 9.5 9.6 9.7 9.6 9.7 9.6 9.7 9.6 9.7 9.7 9.6 9.7 9.7 9.7 9.6 9.7 9.7 9.7 9.6 9.7 9.6 9.7 9.6 9.6 9.6 9.6 9.6 9.6 9.6 9.6	60 31 32 33 34 35 36 37 38 39 40 41 42 43 44 45 46 47 48 90 51 52 53	Carbon D Plot ID:	ata Sheet	90 WW 61 62 63 64 65 66 67 68 69 70 71 72 73 74 75 77 77 78 79 80 81 82 83	aypoint #	88
	30 tes: 1 2 3 4 5 6 7 8 9 10 11 12 13 14 15 16 17 18 19 20 21 22 22 24	State State Sincelis Som Som Som Som Som Som Som Som	4.0 9.5 1.5 1.5 1.5 1.5 1.5 1.5 1.5 1	60 31 32 33 34 35 36 37 38 39 40 41 42 43 36 47 48 49 50 51 52 53 54	Carbon D Plot ID:	ata Sheet	90 W 61 62 63 64 65 66 67 68 69 70 71 72 73 74 75 76 77 77 87 9 30 81 82 83 84	aypoint #	88
	30 tes: 1 2 3 4 5 6 7 8 9 10 11 12 13 14 15 16 17 18 19 20 21 22 23 24 25	Se colgote U Parcel: Species Sm Sm Sm Sm Sm Sm Sm Sm Sm Sm Sm Sm Sm	4.0 9.5 9.5 9.5 9.5 9.5 9.5 9.4 9.4 9.4 9.4 9.4 9.4 9.4 9.4	60 31 32 33 33 34 35 36 37 38 39 40 41 42 43 44 45 46 47 48 49 50 51 52 53 54 55	Carbon D Plot ID:	ata Sheet	90 WW 61 62 63 64 65 66 66 67 68 66 67 68 67 70 71 72 73 74 75 76 77 78 80 81 82 83 84 85	aypoint #	88
	30 tes: 1 2 3 4 5 6 7 8 9 10 11 12 13 14 15 16 17 18 19 20 21 22 23 24 25	Se colgote U Parcel: Species Sm Sm Sm Sm Sm Sm Sm Sm Sm Sm Sm Sm Sm	4.0 9.5 9.5 9.5 9.5 9.5 9.5 9.4 9.4 9.4 9.4 9.4 9.4 9.4 9.4	60 31 32 33 33 34 35 36 37 38 39 40 41 42 43 44 45 46 47 48 49 50 51 52 53 54 55	Carbon D Plot ID:	ata Sheet	90 WW 61 62 63 64 65 66 66 67 68 66 67 68 67 70 71 72 73 74 75 76 77 78 80 81 82 83 84 85	aypoint #	88

	Colgate U		Forest					Y/s/n
	Parcel:	HSN	٦.	Plot ID:	`133	7 W	aypoint #	893
	Species	DBH	-	Species	DBH	-	Species	DBH
1	QA	12.6	31	BC	11.7	61		
2	JM	4.1	32	wan	9.3	62		1
3	SH	3.5	33	WA	80	63		
4	SM	5.2	34	SM		64		
5	SM		35		5.7	65		
6		5.8		WA	11.5			
	SM	35	36	WA	4.5	66	-	
7	SM	6.5	37	QA	14.4	67		
8	541	3,3	38	SM	19.5	68		
9	SHA	4.3	39	SM	3,2	69		
10	Suy	6.8	40	OST	3.5	70		1.
11	SM	3.9	41			71		
12	514	5.8	42			72		
13	Sm	11.5	43			73		
14		9.2	44			74		
15	WA	10,0	45	-		75		
16	WA	6.1	46			76		-
17			47	1		77		
	NA	56						
18	SM	4.1	48			78		
19	SM	5,3	49			79		
20	SAM	4.3	50			80		
21	SM	4.2	51			81		1
22	544	5.8	52			82		
23	WA	9.7	53	-		83		
24	WA	197	54			84		
25	- OH		55	()		85		
26	Shy Shy	6.1	56					
		4.5	1			86	-	
27	Suy	7.4	57			87		
28	SM	5.0	58			88		
29		12.3	59			89		
	WA							
30 es:	NA	9.4] 60[] 90[dala
30 es:	к/д Colgate Un	9,4					Date:	11-1-
30 es:	к/д Colgate Un Parcel:[9,4 iversity Fi	orest (Plot ID:	143	Wa	ypoint #	895
30 es:	к/д Colgate Un	9,4	orest (Wa		11-1-
30 es:	к/д Colgate Un Parcel:[9,4 iversity Fi HSN DBH	orest (Plot ID:	143	Wa 61	ypoint #	895
30 es:	Colgate Un Parcel: Species 5M	9,4 iversity Fi HSN DBH 4,4	orest (Plot ID:	<u>/43</u> <u>DBH</u> £.3	Wa	ypoint #	895
30 es: 1	Colgate Un Parcel: Species Sm Sm	9,4 iversity Fi <u>HSN</u> <u>DBH</u> <u>4,4</u> 5,6 9,2	orest (Plot ID:	<u>/43</u> <u>DBH</u> Е.з 6.2	Wa 61	ypoint #	895
30 es: 1 2 3	Colgate Un Parcel: Species SM SM SM	9,4 iversity Fi <u>HSN</u> <u>DBH</u> <u>4,4</u> 5,6 9,2	31 32 33	Plot ID: Species 3M SM SM	/43 DBH &.3 6,2 7,2	Wa 61 62 63	ypoint #	895
30 es: 1 2 3 4	NA Colgate Un Parcel: Species SM SM SM SM	9.4 iversity Fi HSN DBH 4.4 5.6 7.2 6.4	31 32 33 34	Plot ID: Species 514 S14 S14 S14 S14	/43 DBH &.3 6,2 7,2 4,7	Wa 61 62 63 64	ypoint #	895
30 es: 1 2 3 4 5	Colgate Un Parcel: Sim Sim Sim Sim Sim Sim Sim	9.4 iversity Fi HSN DBH 4.4 5.6 7.2 6.4 6.6	31 32 33 34 35	Plot ID: <u>Species</u> SM SM SM SM SM	/43 <u>DBH</u> £.3 6.2 7.2 4.7 39	Wa 61 62 63 64 65	ypoint #	895
30 201 234 56	Colgate Un Parcel: SIM SIM SIM SIM SIM SIM SIM	9.4 iversity Fi HSW DBH 4.4 SSG 7.2 6.4 6.6 7.1	31 32 33 34 35 36	Plot ID: <u>Species</u> <u>SM</u> <u>SM</u> <u>SM</u> <u>SM</u> <u>SM</u>	143 <u>DBH</u> <u>2.3</u> <u>6.2</u> 7.2 <u>4.7</u> <u>3.9</u> <u>6.4</u>	Wa 61 62 63 64 65 66	ypoint #	895
30 es: 1 2 3 4 5 6 7	Colgate Un Parcel: Sth Sth Sth Sth Sth Sth Sth	9.4 iversity Fl HSN DBH 4,4 556 9.2 6.4 6.6 7,1 6.3	31 32 33 34 35 36 37	Plot ID: Species SM SM SM SM SM SM SM	143 <u>DBH</u> <u>2.3</u> <u>6.2</u> 7.2 <u>4.7</u> <u>3.9</u> <u>6.4</u>	Wa 61 62 63 64 65 66 67	ypoint #	895
30 es: 1 2 3 4 5 6 7 8	Colgate Un Parcel: Species SM SM SM SM SM SM SM	9.4 iversity Fi HJSN DBH 4.4 5.6 7.2 6.4 6.4 6.6 7.1 6.3 5.3	31 32 33 34 35 36 37 38	Plot ID: Species SM SM SM SM SM SM SM	193 DBH &.3 6,2 7,2 4,7 3,9 6,4 7,5 7,5	Wa 61 62 63 64 65 66 67 68	ypoint #	895
30 es: 1 2 3 4 5 6 7 8 9	NA Colgate Un Parcel: Sta Sta Sta Sta Sta Sta Sta Sta	9.4 iversity Fi HSW DBH 4.4 556 7.2 6.4 6.6 7.1 6.3 5.3 3.4	31 32 33 34 35 36 37 38 39	Plot ID: Species SM SM SM SM SM SM SM SM	/43 DBH &.3 6.2 7.2- 4.7 3.9 6.4 7.5 7.5 7.5 4.3	Wa 61 62 63 64 65 66 67 68 69	ypoint #	895
1 2 3 4 5 6 7 8 9 10	Colgate Un Parcel: Species SM SM SM SM SM SM SM	9.4 iversity Fi <u>H5W</u> <u>DBH</u> <u>4,4</u> 556 7.2 6.4 <u>6.6</u> 7.1 6.3 5.3 5.3 5.3 5.9 6.9	31 32 33 34 35 36 37 38 39 40	Plot ID: <u>Species</u> SM SM SM SM SM SM SM SM SM SM	/43 DBH & 3 6,2 7,2 4,7 3,9 6,4 7,5 7,5 4,3 5,4	Wa 61 62 63 64 65 66 67 68 69 70	ypoint #	895
30 es: 1 2 3 4 5 6 7 8 9 10	NA Colgate Un Parcel: Sta Sta Sta Sta Sta Sta Sta Sta	9.4 iversity Fi HSW DBH 4.4 556 7.2 6.4 6.6 7.1 6.3 5.3 3.4	31 32 33 34 35 36 37 38 39 40 41	Plot ID: <u>Species</u> <u>SM</u> <u>SM</u> <u>SM</u> <u>SM</u> <u>SM</u> <u>SM</u> <u>SM</u> <u>SM</u> <u>SM</u> <u>SM</u> <u>SM</u> <u>SM</u> <u>SM</u>	/43 DBH & 3 6,2 7,2 4,7 3,9 6,4 7,5 7,5 4,3 5,4 7,9	Wa 61 62 63 64 65 66 67 68 69 70 71	ypoint #	895
1 2 3 4 5 6 7 8 9 10	olgate Un Parcel: Species Sm Sm Sm Sm Sm Sm Sm Sm Sm Sm Sm Sm Sm	9.4 iversity Fi HSN DBH 4.4 556 7.2 6.4 6.6 7.1 6.4 6.6 7.1 6.3 5.3 3.9 6.9 5.8	31 32 33 34 35 36 37 38 39 40 41 42	Plot ID: <u>Species</u> SM SM SM SM SM SM SM SM SM SM	/43 DBH &.3 6.2 7.2 4.7 3.6 4.7 7.5 4.3 5.4 7.9 8.8	Wa 61 62 63 64 65 66 67 68 69 70 71 72	ypoint #	895
30 es: 1 2 3 4 5 6 7 8 9 10	Colgate Un Parcel: Ste Stm Stm Stm Stm Stm Stm Stm Stm Stm Stm	9.4 iversity Fi H/SN DBH 4,4 5.6 7.2 6.4 6.5 5.3 3.9 6.9 3.8 6.7	31 32 33 34 35 36 37 38 39 40 41	Plot ID: <u>Species</u> <u>SM</u> <u>SM</u> <u>SM</u> <u>SM</u> <u>SM</u> <u>SM</u> <u>SM</u> <u>SM</u> <u>SM</u> <u>SM</u> <u>SM</u> <u>SM</u> <u>SM</u> <u>SM</u> <u>SM</u> <u>SM</u> <u>SM</u> <u>SM</u> <u>SM</u> <u>SM</u> <u>SM</u> <u>SM</u> <u>SM</u> <u>SM</u> <u>SM</u> <u>SM</u> <u>SM</u> <u>SM</u> <u>SM</u> <u>SM</u> <u>SM</u> <u>SM</u> <u>SM</u> <u>SM</u> <u>SM</u> <u>SM</u> <u>SM</u> <u>SM</u> <u>SM</u> <u>SM</u> <u>SM</u> <u>SM</u> <u>SM</u> <u>SM</u> <u>SM</u> <u>SM</u> <u>SM</u> <u>SM</u> <u>SM</u> <u>SM</u> <u>SM</u> <u>SM</u> <u>SM</u> <u>SM</u> <u>SM</u> <u>SM</u> <u>SM</u> <u>SM</u> <u>SM</u> <u>SM</u> <u>SM</u> <u>SM</u> <u>SM</u> <u>SM</u> <u>SM</u> <u>SM</u> <u>SM</u> <u>SM</u> <u>SM</u> <u>SM</u> <u>SM</u> <u>SM</u> <u>SM</u> <u>SM</u> <u>SM</u> <u>SM</u> <u>SM</u> <u>SM</u> <u>SM</u> <u>SM</u> <u>SM</u> <u>SM</u> <u>SM</u> <u>SM</u> <u>SM</u> <u>SM</u> <u>SM</u> <u>SM</u> <u>SM</u> <u>SM</u> <u>SM</u> <u>SM</u> <u>SM</u> <u>SM</u> <u>SM</u> <u>SM</u> <u>SM</u> <u>SM</u> <u>SM</u> <u>SM</u> <u>SM</u> <u>SM</u> <u>SM</u> <u>SM</u> <u>SM</u> <u>SM</u> <u>SM</u> <u>SM</u> <u>SM</u> <u>SM</u> <u>SM</u> <u>SM</u> <u>SM</u> <u>SM</u> <u>SM</u> <u>SM</u> <u>SM</u> <u>SM</u> <u>SM</u> <u>SM</u> <u>SM</u> <u>SM</u> <u>SM</u> <u>SM</u> <u>SM</u> <u>SM</u> <u>SM</u> <u>SM</u> <u>SM</u> <u>SM</u> <u>SM</u> <u>SM</u> <u>SM</u> <u>SM</u> <u>SM</u> <u>SM</u> <u>SM</u> <u>SM</u> <u>SM</u> <u>SM</u> <u>SM</u> <u>SM</u> <u>SM</u> <u>SM</u> <u>SM</u> <u>SM</u> <u>SM</u> <u>SM</u> <u>SM</u> <u>SM</u> <u>SM</u> <u>SM</u> <u>SM</u> <u>SM</u> <u>SM</u> <u>SM</u> <u>SM</u> <u>SM</u> <u>SM</u> <u>SM</u> <u>SM</u> <u>SM</u> <u>SM</u> <u>SM</u> <u>SM</u> <u>SM</u> <u>SM</u> <u>SM</u> <u>SM</u> <u>SM</u> <u>SM</u> <u>SM</u> <u>SM</u> <u>SM</u> <u>SM</u> <u>SM</u> <u>SM</u> <u>SM</u> <u>SM</u> <u>SM</u> <u>SM</u> <u>SM</u> <u>SM</u> <u>SM</u> <u>SM</u> <u>SM</u> <u>SM</u> <u>SM</u> <u>SM</u> <u>SM</u> <u>SM</u> <u>SM</u> <u>SM</u> <u>SM</u> <u>SM</u> <u>SM</u> <u>SM</u> <u>SM</u> <u>SM</u> <u>SM</u> <u>SM</u> <u>SM</u> <u>SM</u> <u>SM</u> <u>SM</u> <u>SM</u> <u>SM</u> <u>SM</u> <u>SM</u> <u>SM</u> <u>SM</u> <u>SM</u> <u>SM</u> <u>SM</u> <u>SM</u> <u>SM</u> <u>SM</u> <u>SM</u> <u>SM</u> <u>SM</u> <u>SM</u> <u>SM</u> <u>SM</u> <u>SM</u> <u>SM</u> <u>SM</u> <u>SM</u> <u>SM</u> <u>SM</u> <u>SM</u> <u>SM</u> <u>SM</u> <u>SM</u> <u>SM</u> <u>SM</u> <u>SM</u> <u>SM</u> <u>SM</u> <u>SM</u> <u>SM</u> <u>SM</u> <u>SM</u> <u>SM</u> <u>SM</u> <u>SM</u> <u>SM</u> <u>SM</u> <u>SM</u> <u>SM</u> <u>SM</u> <u>SM</u> <u>SM</u> <u>SM</u> <u>SM</u> <u>SM</u> <u>SM</u> <u>SM</u> <u>SM</u> <u>SM</u> <u>SM</u> <u>SM</u> <u>SM</u> <u>SM</u> <u>SM</u> <u>SM</u> <u>SM</u> <u>SM</u> <u>SM</u> <u>SM</u> <u>SM</u> <u>SM</u> <u>SM</u> <u>SM</u> <u>SM</u> <u>SM</u> <u>SM</u> <u>SM</u> <u>SM</u> <u>SM</u> <u>SM</u> <u>SM</u> <u>SM</u> <u>SM</u> <u>SM</u> <u>SM</u> <u>SM</u> <u>SM</u> <u>SM</u> <u>SM</u> <u>SM</u> <u>SM</u> <u>SM</u> <u>SM</u> <u>SM</u> <u>SM</u> <u>SM</u> <u>SM</u> <u>SM</u> <u>SM</u> <u>SM</u> <u>SM</u> <u>SM</u> <u>SM</u> <u>SM</u> <u>SM</u> <u>SM</u> <u>SM</u> <u>SM</u> <u>SM</u> <u>SM</u> <u>SM</u> <u>SM</u> <u>SM</u> <u>SM</u> <u>SM</u> <u>SM</u> <u>SM</u> <u>SM</u> <u>SM</u> <u>SM</u> <u>SM</u> <u>SM</u> <u>SM</u> <u>SM</u> <u>SM</u> <u>SM</u> <u>SM</u> <u>SM</u> <u>SM</u> <u>SM</u> <u>SM</u> <u>SM</u> <u>SM</u> <u>SM</u> <u>SM</u> <u>SM</u> <u>SM</u> <u>SM</u>	/43 DBH &.3 6.2 7.2 4.7 3.9 6.4 7.5 7.5 4.3 554 7.9 8.8 8.3	Wa 61 62 63 64 65 66 67 68 69 70 71	ypoint #	895
30 1 2 3 4 5 6 7 8 9 10 11 12	Colgate Un Parcel: Species SM SM SM SM SM SM SM SM SM SM SM SM SM	9.4 iversity Fl H/SN DBH 4.4 SiG 9.2 9.2 6.4 6.6 7.1 6.6 7.1 6.9 5.3 3.9 6.9 3.9 6.7 8.9	31 32 33 34 35 36 37 38 39 40 41 42	Plot ID: <u>Species</u> <u>Sm</u> <u>Sm</u> <u>Sm</u> <u>Sm</u> <u>Sm</u> <u>Sm</u> <u>Sm</u> <u>Sm</u> <u>Sm</u> <u>Sm</u> <u>Sm</u> <u>Sm</u> <u>Sm</u> <u>Sm</u> <u>Sm</u> <u>Sm</u> <u>Sm</u> <u>Sm</u> <u>Sm</u> <u>Sm</u> <u>Sm</u> <u>Sm</u> <u>Sm</u> <u>Sm</u> <u>Sm</u> <u>Sm</u> <u>Sm</u> <u>Sm</u> <u>Sm</u> <u>Sm</u> <u>Sm</u> <u>Sm</u> <u>Sm</u> <u>Sm</u> <u>Sm</u> <u>Sm</u> <u>Sm</u> <u>Sm</u> <u>Sm</u> <u>Sm</u> <u>Sm</u> <u>Sm</u> <u>Sm</u> <u>Sm</u> <u>Sm</u> <u>Sm</u> <u>Sm</u> <u>Sm</u> <u>Sm</u> <u>Sm</u> <u>Sm</u> <u>Sm</u> <u>Sm</u> <u>Sm</u> <u>Sm</u> <u>Sm</u> <u>Sm</u> <u>Sm</u> <u>Sm</u> <u>Sm</u> <u>Sm</u> <u>Sm</u> <u>Sm</u> <u>Sm</u> <u>Sm</u> <u>Sm</u> <u>Sm</u> <u>Sm</u> <u>Sm</u> <u>Sm</u> <u>Sm</u> <u>Sm</u> <u>Sm</u> <u>Sm</u> <u>Sm</u> <u>Sm</u> <u>Sm</u> <u>Sm</u> <u>Sm</u> <u>Sm</u> <u>Sm</u> <u>Sm</u> <u>Sm</u> <u>Sm</u> <u>Sm</u> <u>Sm</u> <u>Sm</u> <u>Sm</u> <u>Sm</u> <u>Sm</u> <u>Sm</u> <u>Sm</u> <u>Sm</u> <u>Sm</u> <u>Sm</u> <u>Sm</u> <u>Sm</u> <u>Sm</u> <u>Sm</u> <u>Sm</u> <u>Sm</u> <u>Sm</u> <u>Sm</u> <u>Sm</u> <u>Sm</u> <u>Sm</u> <u>Sm</u> <u>Sm</u> <u>Sm</u> <u>Sm</u> <u>Sm</u> <u>Sm</u> <u>Sm</u> <u>Sm</u> <u>Sm</u> <u>Sm</u> <u>Sm</u> <u>Sm</u> <u>Sm</u> <u>Sm</u> <u>Sm</u> <u>Sm</u> <u>Sm</u> <u>Sm</u> <u>Sm</u> <u>Sm</u> <u>Sm</u> <u>Sm</u> <u>Sm</u> <u>Sm</u> <u>Sm</u> <u>Sm</u> <u>Sm</u> <u>Sm</u> <u>Sm</u> <u>Sm</u> <u>Sm</u> <u>Sm</u> <u>Sm</u> <u>Sm</u> <u>Sm</u> <u>Sm</u> <u>Sm</u> <u>Sm</u> <u>Sm</u> <u>Sm</u> <u>Sm</u> <u>Sm</u> <u>Sm</u> <u>Sm</u> <u>Sm</u> <u>Sm</u> <u>Sm</u> <u>Sm</u> <u>Sm</u> <u>Sm</u> <u>Sm</u> <u>Sm</u> <u>Sm</u> <u>Sm</u> <u>Sm</u> <u>Sm</u> <u>Sm</u> <u>Sm</u> <u>Sm</u> <u>Sm</u> <u>Sm</u> <u>Sm</u> <u>Sm</u> <u>Sm</u> <u>Sm</u> <u>Sm</u> <u>Sm</u> <u>Sm</u> <u>Sm</u> <u>Sm</u> <u>Sm</u> <u>Sm</u> <u>Sm</u> <u>Sm</u> <u>Sm</u> <u>Sm</u> <u>Sm</u> <u>Sm</u> <u>Sm</u> <u>Sm</u> <u>Sm</u> <u>Sm</u> <u>Sm</u> <u>Sm</u> <u>Sm</u> <u>Sm</u> <u>Sm</u> <u>Sm</u> <u>Sm</u> <u>Sm</u> <u>Sm</u> <u>Sm</u> <u>Sm</u> <u>Sm</u> <u>Sm</u> <u>Sm</u> <u>Sm</u> <u>Sm</u> <u>Sm</u> <u>Sm</u> <u>Sm</u> <u>Sm</u> <u>Sm</u> <u>Sm</u> <u>Sm</u> <u>Sm</u> <u>Sm</u> <u>Sm</u> <u>Sm</u> <u>Sm</u> <u>Sm</u> <u>Sm</u> <u>Sm</u> <u>Sm</u> <u>Sm</u> <u>Sm</u> <u>Sm</u> <u>Sm</u> <u>Sm</u> <u>Sm</u> <u>Sm</u> <u>Sm</u> <u>Sm</u> <u>Sm</u> <u>Sm</u> <u>Sm</u> <u>Sm</u> <u>Sm</u> <u>Sm</u> <u>Sm</u> <u>Sm</u> <u>Sm</u> <u>Sm</u> <u>Sm</u> <u>Sm</u> <u>Sm</u> <u>Sm</u> <u>Sm</u> <u>Sm</u> <u>Sm</u> <u>Sm</u> <u>Sm</u> <u>Sm</u> <u>Sm</u> <u>Sm</u> <u>Sm</u> <u>Sm</u> <u>Sm</u> <u>Sm</u> <u>Sm</u> <u>Sm</u> <u>Sm</u> <u>Sm</u> <u>Sm</u> <u>Sm</u> <u>Sm</u> <u>Sm</u> <u>Sm</u> <u>Sm</u> <u>Sm</u> <u>Sm</u> <u>Sm</u> <u>Sm</u> <u>Sm</u> <u>Sm</u> <u>Sm</u> <u>Sm</u> <u>Sm</u> <u>Sm</u> <u>Sm</u> <u>Sm</u> <u>Sm</u> <u>Sm</u> <u>Sm</u> <u>Sm</u> <u>Sm</u> <u>Sm</u> <u>Sm</u> <u>Sm</u> <u>Sm</u> <u>Sm</u> <u>Sm</u> <u>Sm</u> <u>Sm</u> <u>Sm</u> <u>Sm</u> <u>Sm</u> <u>Sm</u> <u>Sm</u> <u>Sm</u> <u>Sm</u> <u>Sm</u> <u>Sm</u> <u>Sm</u> <u>Sm</u> <u>Sm</u> <u>Sm</u> <u>Sm</u> <u>Sm</u> <u>Sm</u> <u>Sm</u> <u>Sm</u> <u>Sm</u> <u>Sm</u> <u>Sm</u> <u>Sm</u> <u>Sm</u> <u>Sm</u> <u>Sm</u> <u>Sm</u> <u>Sm</u> <u>Sm</u> <u>Sm</u> <u>Sm</u> <u>Sm</u> <u>Sm</u> <u>Sm</u> <u>Sm</u> <u>Sm</u> <u>Sm</u> <u>Sm</u> <u>Sm</u> <u>Sm</u> <u>Sm</u> <u>Sm</u> <u>Sm</u> <u>Sm</u> <u>Sm</u> <u>Sm</u> <u>Sm</u> <u>Sm</u> <u>Sm</u>	/43 DBH &.3 6.2 7.2 4.7 3.9 6.4 7.5 7.5 4.3 554 7.9 8.8 8.3	Wa 61 62 63 64 65 66 67 68 69 70 71 72	ypoint #	895
30 1 2 3 4 5 6 7 8 9 10 11 12 13 13 13 13 13 13 13 14 10 10 10 10 10 10 10 10 10 10	In the second se	9.4 Wersity Fi HSN DBH 4.4 5.7 6.4 7.1 6.3 5.7 6.4 7.1 6.3 5.7 6.9 5.8 6.9 5.8 6.9 5.8 6.9 5.8 6.9 5.8 6.9 5.1	31 32 33 34 35 36 37 38 39 40 41 42 43	Plot ID: <u>Species</u> <u>Sm</u> <u>Sm</u> <u>Sm</u> <u>Sm</u> <u>Sm</u> <u>Sm</u> <u>Sm</u> <u>Sm</u> <u>Sm</u> <u>Sm</u> <u>Sm</u> <u>Sm</u> <u>Sm</u> <u>Sm</u> <u>Sm</u> <u>Sm</u> <u>Sm</u> <u>Sm</u> <u>Sm</u> <u>Sm</u> <u>Sm</u> <u>Sm</u> <u>Sm</u> <u>Sm</u> <u>Sm</u> <u>Sm</u> <u>Sm</u> <u>Sm</u> <u>Sm</u> <u>Sm</u> <u>Sm</u> <u>Sm</u> <u>Sm</u> <u>Sm</u> <u>Sm</u> <u>Sm</u> <u>Sm</u> <u>Sm</u> <u>Sm</u> <u>Sm</u> <u>Sm</u> <u>Sm</u> <u>Sm</u> <u>Sm</u> <u>Sm</u> <u>Sm</u> <u>Sm</u> <u>Sm</u> <u>Sm</u> <u>Sm</u> <u>Sm</u> <u>Sm</u> <u>Sm</u> <u>Sm</u> <u>Sm</u> <u>Sm</u> <u>Sm</u> <u>Sm</u> <u>Sm</u> <u>Sm</u> <u>Sm</u> <u>Sm</u> <u>Sm</u> <u>Sm</u> <u>Sm</u> <u>Sm</u> <u>Sm</u> <u>Sm</u> <u>Sm</u> <u>Sm</u> <u>Sm</u> <u>Sm</u> <u>Sm</u> <u>Sm</u> <u>Sm</u> <u>Sm</u> <u>Sm</u> <u>Sm</u> <u>Sm</u> <u>Sm</u> <u>Sm</u> <u>Sm</u> <u>Sm</u> <u>Sm</u> <u>Sm</u> <u>Sm</u> <u>Sm</u> <u>Sm</u> <u>Sm</u> <u>Sm</u> <u>Sm</u> <u>Sm</u> <u>Sm</u> <u>Sm</u> <u>Sm</u> <u>Sm</u> <u>Sm</u> <u>Sm</u> <u>Sm</u> <u>Sm</u> <u>Sm</u> <u>Sm</u> <u>Sm</u> <u>Sm</u> <u>Sm</u> <u>Sm</u> <u>Sm</u> <u>Sm</u> <u>Sm</u> <u>Sm</u> <u>Sm</u> <u>Sm</u> <u>Sm</u> <u>Sm</u> <u>Sm</u> <u>Sm</u> <u>Sm</u> <u>Sm</u> <u>Sm</u> <u>Sm</u> <u>Sm</u> <u>Sm</u> <u>Sm</u> <u>Sm</u> <u>Sm</u> <u>Sm</u> <u>Sm</u> <u>Sm</u> <u>Sm</u> <u>Sm</u> <u>Sm</u> <u>Sm</u> <u>Sm</u> <u>Sm</u> <u>Sm</u> <u>Sm</u> <u>Sm</u> <u>Sm</u> <u>Sm</u> <u>Sm</u> <u>Sm</u> <u>Sm</u> <u>Sm</u> <u>Sm</u> <u>Sm</u> <u>Sm</u> <u>Sm</u> <u>Sm</u> <u>Sm</u> <u>Sm</u> <u>Sm</u> <u>Sm</u> <u>Sm</u> <u>Sm</u> <u>Sm</u> <u>Sm</u> <u>Sm</u> <u>Sm</u> <u>Sm</u> <u>Sm</u> <u>Sm</u> <u>Sm</u> <u>Sm</u> <u>Sm</u> <u>Sm</u> <u>Sm</u> <u>Sm</u> <u>Sm</u> <u>Sm</u> <u>Sm</u> <u>Sm</u> <u>Sm</u> <u>Sm</u> <u>Sm</u> <u>Sm</u> <u>Sm</u> <u>Sm</u> <u>Sm</u> <u>Sm</u> <u>Sm</u> <u>Sm</u> <u>Sm</u> <u>Sm</u> <u>Sm</u> <u>Sm</u> <u>Sm</u> <u>Sm</u> <u>Sm</u> <u>Sm</u> <u>Sm</u> <u>Sm</u> <u>Sm</u> <u>Sm</u> <u>Sm</u> <u>Sm</u> <u>Sm</u> <u>Sm</u> <u>Sm</u> <u>Sm</u> <u>Sm</u> <u>Sm</u> <u>Sm</u> <u>Sm</u> <u>Sm</u> <u>Sm</u> <u>Sm</u> <u>Sm</u> <u>Sm</u> <u>Sm</u> <u>Sm</u> <u>Sm</u> <u>Sm</u> <u>Sm</u> <u>Sm</u> <u>Sm</u> <u>Sm</u> <u>Sm</u> <u>Sm</u> <u>Sm</u> <u>Sm</u> <u>Sm</u> <u>Sm</u> <u>Sm</u> <u>Sm</u> <u>Sm</u> <u>Sm</u> <u>Sm</u> <u>Sm</u> <u>Sm</u> <u>Sm</u> <u>Sm</u> <u>Sm</u> <u>Sm</u> <u>Sm</u> <u>Sm</u> <u>Sm</u> <u>Sm</u> <u>Sm</u> <u>Sm</u> <u>Sm</u> <u>Sm</u> <u>Sm</u> <u>Sm</u> <u>Sm</u> <u>Sm</u> <u>Sm</u> <u>Sm</u> <u>Sm</u> <u>Sm</u> <u>Sm</u> <u>Sm</u> <u>Sm</u> <u>Sm</u> <u>Sm</u> <u>Sm</u> <u>Sm</u> <u>Sm</u> <u>Sm</u> <u>Sm</u> <u>Sm</u> <u>Sm</u> <u>Sm</u> <u>Sm</u> <u>Sm</u> <u>Sm</u> <u>Sm</u> <u>Sm</u> <u>Sm</u> <u>Sm</u> <u>Sm</u> <u>Sm</u> <u>Sm</u> <u>Sm</u> <u>Sm</u> <u>Sm</u> <u>Sm</u> <u>Sm</u> <u>Sm</u> <u>Sm</u> <u>Sm</u> <u>Sm</u> <u>Sm</u> <u>Sm</u> <u>Sm</u> <u>Sm</u> <u>Sm</u> <u>Sm</u> <u>Sm</u> <u>Sm</u> <u>Sm</u> <u>Sm</u> <u>Sm</u> <u>Sm</u> <u>Sm</u> <u>Sm</u> <u>Sm</u> <u>Sm</u> <u>Sm</u> <u>Sm</u> <u>Sm</u> <u>Sm</u> <u>Sm</u> <u>Sm</u> <u>Sm</u> <u>Sm</u> <u>Sm</u> <u>Sm</u> <u>Sm</u> <u>Sm</u> <u>Sm</u> <u>Sm</u> <u>Sm</u> <u>Sm</u> <u>Sm</u> <u>Sm</u> <u>Sm</u> <u>Sm</u> <u>Sm</u> <u>Sm</u> <u>Sm</u> <u>Sm</u> <u>Sm</u> <u>Sm</u> <u>Sm</u> <u>Sm</u> <u>Sm</u> <u>Sm</u> <u>Sm</u> <u>Sm</u> <u>Sm</u> <u>Sm</u> <u>Sm</u> <u>Sm</u> <u>Sm</u> <u>Sm</u> <u>Sm</u> <u>Sm</u> <u>Sm</u>	/ 93 DBH &.3 6.2 7.2 4.7 39 6.4 7.5 7.5 7.5 7.5 7.9 8.8 8.3 4.3 5.4 7.9 8.8 8.3 4.1	Wa 61 62 63 64 65 66 67 68 69 70 71 72 73	ypoint #	895
30 1 2 3 4 5 6 7 8 9 10 11 12 13 14 15	olgate Un Parcel: Species SM SM SM SM SM SM SM SM SM SM SM SM SM	9.4 IVERSITY FO H/SN/ DBH 4/4 556 6.4 7.1 6.4 5.3 5.3 5.3 5.3 5.3 5.3 5.3 5.3	31 32 33 34 35 36 37 38 39 40 41 42 43 44	Plot ID: Species Sm Sm Sm Sm Sm Sm Sm Sm Sm Sm	/ 43 DBH & 3 6.2 7.2 4.7 39 6.4 7.5 7.5 4.3 5.4 7.9 8.8 8.3 4.1 4.0	Wa 61 62 63 64 65 66 67 68 69 70 71 72 73 74	ypoint #	895
30 1 2 3 4 5 6 7 8 9 10 11 12 13 14 15 16	NA Colgate Un Parcel: Sth Sth Sth Sth Sth Sth Sth Sth	9.4 iversity Fi HSN DBH 4.4 5.6 7.1 6.5 5.3 5.3 5.3 4.9 6.9 5.4 6.7 6.9 5.3 5.3 5.3 9.2 6.9 5.4 6.7 8.7 8.7 8.7 8.7 8.7 8.7 8.7 8	31 32 33 34 35 36 37 38 39 40 41 42 43 44 45	Plot ID: Species SM SM SM SM SM SM SM SM SM SM	193 DBH & 3 6.2 7.2 4.7 34 6.4 7.5 7.5 4.3 5.4 7.9 8.8 8.3 9.1 4.0 7.7	Wa 61 62 63 64 65 66 67 68 69 70 71 72 73 74 75 76	ypoint #	895
30 1 2 3 4 5 6 7 8 9 10 11 12 13 14 15 16 17 17 16 17 17 10 10 11 12 13 14 15 16 17 16 16 16 16 16 16 16 16 16 16	Ard Colgate Un Parcel: Species SM SM SM SM SM SM SM SM SM SM	9.4 1.4 1.4 1.4 1.4 1.4 1.4 1.4 1	31 32 33 34 35 36 37 38 39 39 40 40 41 42 43 44 45 46 47	Plot ID: Species SM SM SM SM SM SM SM SM SM SM	193 DBH & 3 6,2 7,2 4,7 7,5 7,5 4,3 5,4 7,5 4,3 5,4 7,9 8,8 8,3 4,1 4,0 7,7 5,0	Wa 61 62 63 64 65 66 67 68 69 70 71 72 73 74 75 76 77	ypoint #	895
30 es: 1 2 3 4 5 6 7 8 9 10 11 12 13 14 15 16 17 18	NA Colgate Un Parcel: Sta Sta Sta Sta Sta Sta Sta Sta	9.4 144 150 144 156 144 156 144 144 144 144 144 144 144 14	31 32 33 33 34 35 36 37 38 39 40 41 42 43 44 45 46 47 48	Plot ID: Species SM SM SM SM SM SM SM SM SM SM	193 DBH & 3 6,2 7,2 4,7 7,5 7,5 4,3 5,7 7,5 4,3 5,7 7,5 8,8 8,3 4,1 4,0 7,7 7,7 5,0 4,9	Wa 61 62 63 64 65 66 67 68 69 70 71 72 73 74 75 76 77 78	ypoint #	895
30 es: 1 2 3 4 5 6 7 8 9 10 11 12 13 14 15 16 7 18 9 10 11 12 13 14 15 16 7 18 9 10 11 12 13 14 15 16 16 16 17 17 18 19 19 19 10 19 10 10 10 10 10 10 10 10 10 10 10 10 10	KA Colgate Un Parcel: Sth Sth Sth Sth Sth Sth Sth Sth	9.4 iversity Fi H5N H5N H5N H5N H5N H5N H5N H5N	31 32 33 33 34 35 36 37 38 39 40 41 42 43 44 44 45 46 47 48 49	Plot ID: Species 3M SM SM SM SM SM SM SM SM SM S	193 DBH 2.3 6.2 7.2 9.7 3.4 7.5 7.5 7.5 7.5 7.5 7.5 8.8 8.3 8.7 7.9 8.8 8.3 4.1 4.0 7.7 5.9 7.7 5.9 7.7 7.7 5.7 7.2 7.2 7.2 7.2 7.2 7.2 7.2 7.2 7.2 7	Wa 61 62 63 64 65 66 67 67 67 70 71 72 73 74 75 77 77 78 79	ypoint #	895
30 es: 1 2 3 4 5 6 7 8 9 10 11 12 13 14 15 16 17 18 19 20	KA Solgate University of the second	9.4 Iversity Fi HSW DBH 4.4 5.6 6.7 6.4 6.7 6.7 6.7 6.7 6.7 6.7 6.7 6.7	31 32 33 34 35 36 37 38 39 40 41 42 43 44 45 46 45 46 50	Plot ID: Species SM SM SM SM SM SM SM SM SM SM	193 DBH & 3 & 2 72 97 39 64 75 7,5 94 39 8,8 8,3 4,1 4,0 7,7 5,0 9,4,0 7,7 5,0 9,4,0 7,7 5,0 9,4,0 7,7 5,0 9,4,0 9,7,7 5,0 9,7,7 5,0 9,7,7 5,0 9,7,7 7,7 7,7 7,7 7,7 7,7 7,7 7,7 7,7 7	Wa 61 62 63 64 65 66 67 68 69 70 71 72 73 74 75 76 77 78 79 80	ypoint #	895
30 1 2 3 4 5 6 7 8 9 10 11 12 13 14 15 16 17 18 19 20 21	KA Colgate Un Parcel: Sth Sth Sth Sth Sth Sth Sth Sth	9.4 iversity FI HSN DBH 4.4 5.6 6.7 6.7 6.9 5.3 5.3 5.3 6.7 6.9 5.3 5.3 5.3 5.3 5.3 5.3 5.3 5.4 6.9 5.6 7.1 6.9 5.6 6.7 6.9 5.6 7.1 6.9 5.6 7.2 6.9 5.6 7.2 6.9 5.6 7.2 6.9 5.6 7.2 6.9 5.6 7.2 6.9 5.6 7.2 6.9 5.6 7.2 6.9 5.6 7.2 6.9 5.6 7.2 6.9 5.3 3.9 7.2 6.9 5.6 7.2 6.9 5.6 7.2 6.9 5.6 7.2 6.9 5.3 3.9 7.2 6.9 5.6 7.2 6.9 5.3 3.9 7.2 6.9 5.6 7.2 6.9 5.6 7.2 6.9 5.3 3.9 7.2 6.9 5.3 3.9 7.2 6.7 6.7 6.7 6.7 6.7 6.7 6.7 6.7	31 32 33 34 35 36 37 38 39 40 41 42 43 44 45 46 47 47 49 50 51	Plot ID: <u>Species</u> <u>Sm</u> <u>Sm</u> <u>Sm</u> <u>Sm</u> <u>Sm</u> <u>Sm</u> <u>Sm</u> <u>Sm</u> <u>Sm</u> <u>Sm</u> <u>Sm</u> <u>Sm</u> <u>Sm</u> <u>Sm</u> <u>Sm</u> <u>Sm</u> <u>Sm</u> <u>Sm</u> <u>Sm</u> <u>Sm</u> <u>Sm</u> <u>Sm</u> <u>Sm</u> <u>Sm</u> <u>Sm</u> <u>Sm</u> <u>Sm</u> <u>Sm</u> <u>Sm</u> <u>Sm</u> <u>Sm</u> <u>Sm</u> <u>Sm</u> <u>Sm</u> <u>Sm</u> <u>Sm</u> <u>Sm</u> <u>Sm</u> <u>Sm</u> <u>Sm</u> <u>Sm</u> <u>Sm</u> <u>Sm</u> <u>Sm</u> <u>Sm</u> <u>Sm</u> <u>Sm</u> <u>Sm</u> <u>Sm</u> <u>Sm</u> <u>Sm</u> <u>Sm</u> <u>Sm</u> <u>Sm</u> <u>Sm</u> <u>Sm</u> <u>Sm</u> <u>Sm</u> <u>Sm</u> <u>Sm</u> <u>Sm</u> <u>Sm</u> <u>Sm</u> <u>Sm</u> <u>Sm</u> <u>Sm</u> <u>Sm</u> <u>Sm</u> <u>Sm</u> <u>Sm</u> <u>Sm</u> <u>Sm</u> <u>Sm</u> <u>Sm</u> <u>Sm</u> <u>Sm</u> <u>Sm</u> <u>Sm</u> <u>Sm</u> <u>Sm</u> <u>Sm</u> <u>Sm</u> <u>Sm</u> <u>Sm</u> <u>Sm</u> <u>Sm</u> <u>Sm</u> <u>Sm</u> <u>Sm</u> <u>Sm</u> <u>Sm</u> <u>Sm</u> <u>Sm</u> <u>Sm</u> <u>Sm</u> <u>Sm</u> <u>Sm</u> <u>Sm</u> <u>Sm</u> <u>Sm</u> <u>Sm</u> <u>Sm</u> <u>Sm</u> <u>Sm</u> <u>Sm</u> <u>Sm</u> <u>Sm</u> <u>Sm</u> <u>Sm</u> <u>Sm</u> <u>Sm</u> <u>Sm</u> <u>Sm</u> <u>Sm</u> <u>Sm</u> <u>Sm</u> <u>Sm</u> <u>Sm</u> <u>Sm</u> <u>Sm</u> <u>Sm</u> <u>Sm</u> <u>Sm</u> <u>Sm</u> <u>Sm</u> <u>Sm</u> <u>Sm</u> <u>Sm</u> <u>Sm</u> <u>Sm</u> <u>Sm</u> <u>Sm</u> <u>Sm</u> <u>Sm</u> <u>Sm</u> <u>Sm</u> <u>Sm</u> <u>Sm</u> <u>Sm</u> <u>Sm</u> <u>Sm</u> <u>Sm</u> <u>Sm</u> <u>Sm</u> <u>Sm</u> <u>Sm</u> <u>Sm</u> <u>Sm</u> <u>Sm</u> <u>Sm</u> <u>Sm</u> <u>Sm</u> <u>Sm</u> <u>Sm</u> <u>Sm</u> <u>Sm</u> <u>Sm</u> <u>Sm</u> <u>Sm</u> <u>Sm</u> <u>Sm</u> <u>Sm</u> <u>Sm</u> <u>Sm</u> <u>Sm</u> <u>Sm</u> <u>Sm</u> <u>Sm</u> <u>Sm</u> <u>Sm</u> <u>Sm</u> <u>Sm</u> <u>Sm</u> <u>Sm</u> <u>Sm</u> <u>Sm</u> <u>Sm</u> <u>Sm</u> <u>Sm</u> <u>Sm</u> <u>Sm</u> <u>Sm</u> <u>Sm</u> <u>Sm</u> <u>Sm</u> <u>Sm</u> <u>Sm</u> <u>Sm</u> <u>Sm</u> <u>Sm</u> <u>Sm</u> <u>Sm</u> <u>Sm</u> <u>Sm</u> <u>Sm</u> <u>Sm</u> <u>Sm</u> <u>Sm</u> <u>Sm</u> <u>Sm</u> <u>Sm</u> <u>Sm</u> <u>Sm</u> <u>Sm</u> <u>Sm</u> <u>Sm</u> <u>Sm</u> <u>Sm</u> <u>Sm</u> <u>Sm</u> <u>Sm</u> <u>Sm</u> <u>Sm</u> <u>Sm</u> <u>Sm</u> <u>Sm</u> <u>Sm</u> <u>Sm</u> <u>Sm</u> <u>Sm</u> <u>Sm</u> <u>Sm</u> <u>Sm</u> <u>Sm</u> <u>Sm</u> <u>Sm</u> <u>Sm</u> <u>Sm</u> <u>Sm</u> <u>Sm</u> <u>Sm</u> <u>Sm</u> <u>Sm</u> <u>Sm</u> <u>Sm</u> <u>Sm</u> <u>Sm</u> <u>Sm</u> <u>Sm</u> <u>Sm</u> <u>Sm</u> <u>Sm</u> <u>Sm</u> <u>Sm</u> <u>Sm</u> <u>Sm</u> <u>Sm</u> <u>Sm</u> <u>Sm</u> <u>Sm</u> <u>Sm</u> <u>Sm</u> <u>Sm</u> <u>Sm</u> <u>Sm</u> <u>Sm</u> <u>Sm</u> <u>Sm</u> <u>Sm</u> <u>Sm</u> <u>Sm</u> <u>Sm</u> <u>Sm</u> <u>Sm</u> <u>Sm</u> <u>Sm</u> <u>Sm</u> <u>Sm</u> <u>Sm</u> <u>Sm</u> <u>Sm</u> <u>Sm</u> <u>Sm</u> <u>Sm</u> <u>Sm</u> <u>Sm</u> <u>Sm</u> <u>Sm</u> <u>Sm</u> <u>Sm</u> <u>Sm</u> <u>Sm</u> <u>Sm</u> <u>Sm</u> <u>Sm</u> <u>Sm</u> <u>Sm</u> <u>Sm</u> <u>Sm</u> <u>Sm</u> <u>Sm</u> <u>Sm</u> <u>Sm</u> <u>Sm</u> <u>Sm</u> <u>Sm</u> <u>Sm</u> <u>Sm</u> <u>Sm</u> <u>Sm</u> <u>Sm</u> <u>Sm</u> <u>Sm</u> <u>Sm</u> <u>Sm</u> <u>Sm</u> <u>Sm</u> <u>Sm</u> <u>Sm</u> <u>Sm</u> <u>Sm</u> <u>Sm</u> <u>Sm</u> <u>Sm</u> <u>Sm</u> <u>Sm</u> <u>Sm</u> <u>Sm</u> <u>Sm</u> <u>Sm</u> <u>Sm</u> <u>Sm</u> <u>Sm</u> <u>Sm</u> <u>Sm</u> <u>Sm</u> <u>Sm</u> <u>Sm</u> <u>Sm</u> <u>Sm</u> <u>Sm</u> <u>Sm</u> <u>Sm</u> <u>Sm</u> <u>Sm</u> <u>Sm</u> <u>Sm</u> <u>Sm</u>	193 DBH 2.3 6.2 72 39 6.4 7.5 9.3 5.9 7.5 9.3 5.9 7.5 8.8 8.3 9.1 4.0 7.7 5.0 9.7 7.7 5.0 9.7 7.7 5.0 9.3 6.5	Wa 61 62 63 64 65 66 67 68 69 70 71 71 72 73 74 75 76 77 78 80 81	ypoint #	895
30 1 2 3 4 5 6 7 8 9 10 11 12 13 14 15 16 17 18 19 20 21 22	NA Colgate University of the second	9.4 Iversity Fi HSW DBH 4.4 5.6 6.7 6.4 6.7 6.7 6.7 6.7 6.7 6.7 6.7 6.7	31 32 33 34 35 36 37 38 39 40 41 42 43 44 44 45 46 47 48 49 50 51 52	Plot ID: <u>Species</u> <u>Sm</u> <u>Sm</u> <u>Sm</u> <u>Sm</u> <u>Sm</u> <u>Sm</u> <u>Sm</u> <u>Sm</u> <u>Sm</u> <u>Sm</u> <u>Sm</u> <u>Sm</u> <u>Sm</u> <u>Sm</u> <u>Sm</u> <u>Sm</u> <u>Sm</u> <u>Sm</u> <u>Sm</u> <u>Sm</u> <u>Sm</u> <u>Sm</u> <u>Sm</u> <u>Sm</u> <u>Sm</u> <u>Sm</u> <u>Sm</u> <u>Sm</u> <u>Sm</u> <u>Sm</u> <u>Sm</u> <u>Sm</u> <u>Sm</u> <u>Sm</u> <u>Sm</u> <u>Sm</u> <u>Sm</u> <u>Sm</u> <u>Sm</u> <u>Sm</u> <u>Sm</u> <u>Sm</u> <u>Sm</u> <u>Sm</u> <u>Sm</u> <u>Sm</u> <u>Sm</u> <u>Sm</u> <u>Sm</u> <u>Sm</u> <u>Sm</u> <u>Sm</u> <u>Sm</u> <u>Sm</u> <u>Sm</u> <u>Sm</u> <u>Sm</u> <u>Sm</u> <u>Sm</u> <u>Sm</u> <u>Sm</u> <u>Sm</u> <u>Sm</u> <u>Sm</u> <u>Sm</u> <u>Sm</u> <u>Sm</u> <u>Sm</u> <u>Sm</u> <u>Sm</u> <u>Sm</u> <u>Sm</u> <u>Sm</u> <u>Sm</u> <u>Sm</u> <u>Sm</u> <u>Sm</u> <u>Sm</u> <u>Sm</u> <u>Sm</u> <u>Sm</u> <u>Sm</u> <u>Sm</u> <u>Sm</u> <u>Sm</u> <u>Sm</u> <u>Sm</u> <u>Sm</u> <u>Sm</u> <u>Sm</u> <u>Sm</u> <u>Sm</u> <u>Sm</u> <u>Sm</u> <u>Sm</u> <u>Sm</u> <u>Sm</u> <u>Sm</u> <u>Sm</u> <u>Sm</u> <u>Sm</u> <u>Sm</u> <u>Sm</u> <u>Sm</u> <u>Sm</u> <u>Sm</u> <u>Sm</u> <u>Sm</u> <u>Sm</u> <u>Sm</u> <u>Sm</u> <u>Sm</u> <u>Sm</u> <u>Sm</u> <u>Sm</u> <u>Sm</u> <u>Sm</u> <u>Sm</u> <u>Sm</u> <u>Sm</u> <u>Sm</u> <u>Sm</u> <u>Sm</u> <u>Sm</u> <u>Sm</u> <u>Sm</u> <u>Sm</u> <u>Sm</u> <u>Sm</u> <u>Sm</u> <u>Sm</u> <u>Sm</u> <u>Sm</u> <u>Sm</u> <u>Sm</u> <u>Sm</u> <u>Sm</u> <u>Sm</u> <u>Sm</u> <u>Sm</u> <u>Sm</u> <u>Sm</u> <u>Sm</u> <u>Sm</u> <u>Sm</u> <u>Sm</u> <u>Sm</u> <u>Sm</u> <u>Sm</u> <u>Sm</u> <u>Sm</u> <u>Sm</u> <u>Sm</u> <u>Sm</u> <u>Sm</u> <u>Sm</u> <u>Sm</u> <u>Sm</u> <u>Sm</u> <u>Sm</u> <u>Sm</u> <u>Sm</u> <u>Sm</u> <u>Sm</u> <u>Sm</u> <u>Sm</u> <u>Sm</u> <u>Sm</u> <u>Sm</u> <u>Sm</u> <u>Sm</u> <u>Sm</u> <u>Sm</u> <u>Sm</u> <u>Sm</u> <u>Sm</u> <u>Sm</u> <u>Sm</u> <u>Sm</u> <u>Sm</u> <u>Sm</u> <u>Sm</u> <u>Sm</u> <u>Sm</u> <u>Sm</u> <u>Sm</u> <u>Sm</u> <u>Sm</u> <u>Sm</u> <u>Sm</u> <u>Sm</u> <u>Sm</u> <u>Sm</u> <u>Sm</u> <u>Sm</u> <u>Sm</u> <u>Sm</u> <u>Sm</u> <u>Sm</u> <u>Sm</u> <u>Sm</u> <u>Sm</u> <u>Sm</u> <u>Sm</u> <u>Sm</u> <u>Sm</u> <u>Sm</u> <u>Sm</u> <u>Sm</u> <u>Sm</u> <u>Sm</u> <u>Sm</u> <u>Sm</u> <u>Sm</u> <u>Sm</u> <u>Sm</u> <u>Sm</u> <u>Sm</u> <u>Sm</u> <u>Sm</u> <u>Sm</u> <u>Sm</u> <u>Sm</u> <u>Sm</u> <u>Sm</u> <u>Sm</u> <u>Sm</u> <u>Sm</u> <u>Sm</u> <u>Sm</u> <u>Sm</u> <u>Sm</u> <u>Sm</u> <u>Sm</u> <u>Sm</u> <u>Sm</u> <u>Sm</u> <u>Sm</u> <u>Sm</u> <u>Sm</u> <u>Sm</u> <u>Sm</u> <u>Sm</u> <u>Sm</u> <u>Sm</u> <u>Sm</u> <u>Sm</u> <u>Sm</u> <u>Sm</u> <u>Sm</u> <u>Sm</u> <u>Sm</u> <u>Sm</u> <u>Sm</u> <u>Sm</u> <u>Sm</u> <u>Sm</u> <u>Sm</u> <u>Sm</u> <u>Sm</u> <u>Sm</u> <u>Sm</u> <u>Sm</u> <u>Sm</u> <u>Sm</u> <u>Sm</u> <u>Sm</u> <u>Sm</u> <u>Sm</u> <u>Sm</u> <u>Sm</u> <u>Sm</u> <u>Sm</u> <u>Sm</u> <u>Sm</u> <u>Sm</u> <u>Sm</u> <u>Sm</u> <u>Sm</u> <u>Sm</u> <u>Sm</u> <u>Sm</u> <u>Sm</u> <u>Sm</u> <u>Sm</u> <u>Sm</u> <u>Sm</u> <u>Sm</u> <u>Sm</u> <u>Sm</u> <u>Sm</u> <u>Sm</u> <u>Sm</u> <u>Sm</u> <u>Sm</u> <u>Sm</u> <u>Sm</u> <u>Sm</u> <u>Sm</u> <u>Sm</u> <u>Sm</u> <u>Sm</u> <u>Sm</u> <u>Sm</u> <u>Sm</u> <u>Sm</u> <u>Sm</u> <u>Sm</u> <u>Sm</u> <u>Sm</u> <u>Sm</u> <u>Sm</u> <u>Sm</u> <u>Sm</u> <u>Sm</u> <u>Sm</u> <u>Sm</u> <u>Sm</u> <u>Sm</u> <u>Sm</u> <u>Sm</u> <u>Sm</u> <u>Sm</u> <u>Sm</u> <u>Sm</u> <u>Sm</u> <u>Sm</u> <u>Sm</u> <u>Sm</u> <u>Sm</u> <u>Sm</u> <u>Sm</u> <u>Sm</u> <u>Sm</u> <u>Sm</u> <u>Sm</u> <u>Sm</u> <u>Sm</u>	193 DBH & 3 & 2 72 97 39 64 75 7,5 94 39 8,8 8,3 4,1 4,0 7,7 5,0 9,4,0 7,7 5,0 9,4,0 7,7 5,0 9,4,0 7,7 5,0 9,4,0 9,7,7 5,0 9,7,7 5,0 9,7,7 5,0 9,7,7 7,7 7,7 7,7 7,7 7,7 7,7 7,7 7,7 7	Wa 61 62 63 64 65 66 67 68 67 70 71 72 73 74 75 76 77 78 79 80 81 82	ypoint #	895
30 1 2 3 4 5 6 7 8 9 10 11 12 13 14 15 16 17 18 19 20 21	NA NA Solgate Un Parcel: Species Sh Sh Sh Sh Sh Sh Sh Sh Sh Sh	9.4 IVERSITY F HSN DBH 444 546 546 546 546 547 667 667 67 687 687 687 687 687	31 32 33 34 35 36 37 38 39 40 41 42 43 44 45 46 47 47 49 50 51	Plot ID: Species SM SM SM SM SM SM SM SM SM SM	193 DBH 2.3 6.2 72 39 6.4 7.5 9.3 5.9 7.5 9.3 5.9 7.5 8.8 8.3 9.1 4.0 7.7 5.0 9.7 7.7 5.0 9.7 7.7 5.0 9.3 6.5	Wa 61 62 63 64 65 66 67 68 99 70 71 72 73 74 75 76 77 78 79 80 81 82 83	ypoint #	895
30 1 2 3 4 5 6 7 8 9 10 11 12 13 14 15 16 17 18 19 20 21 22	KA olgate Un Parcel: Strin	9.4 Wersity Fi HSW DBH 4.4 5.6 7.1 6.6 7.1 6.7 6.7 6.7 6.7 6.7 6.7 6.7 6.7	31 32 33 34 35 36 37 38 39 40 41 42 43 44 44 45 46 47 48 49 50 51 52	Plot ID: <u>Species</u> <u>Sm</u> <u>Sm</u> <u>Sm</u> <u>Sm</u> <u>Sm</u> <u>Sm</u> <u>Sm</u> <u>Sm</u> <u>Sm</u> <u>Sm</u> <u>Sm</u> <u>Sm</u> <u>Sm</u> <u>Sm</u> <u>Sm</u> <u>Sm</u> <u>Sm</u> <u>Sm</u> <u>Sm</u> <u>Sm</u> <u>Sm</u> <u>Sm</u> <u>Sm</u> <u>Sm</u> <u>Sm</u> <u>Sm</u> <u>Sm</u> <u>Sm</u> <u>Sm</u> <u>Sm</u> <u>Sm</u> <u>Sm</u> <u>Sm</u> <u>Sm</u> <u>Sm</u> <u>Sm</u> <u>Sm</u> <u>Sm</u> <u>Sm</u> <u>Sm</u> <u>Sm</u> <u>Sm</u> <u>Sm</u> <u>Sm</u> <u>Sm</u> <u>Sm</u> <u>Sm</u> <u>Sm</u> <u>Sm</u> <u>Sm</u> <u>Sm</u> <u>Sm</u> <u>Sm</u> <u>Sm</u> <u>Sm</u> <u>Sm</u> <u>Sm</u> <u>Sm</u> <u>Sm</u> <u>Sm</u> <u>Sm</u> <u>Sm</u> <u>Sm</u> <u>Sm</u> <u>Sm</u> <u>Sm</u> <u>Sm</u> <u>Sm</u> <u>Sm</u> <u>Sm</u> <u>Sm</u> <u>Sm</u> <u>Sm</u> <u>Sm</u> <u>Sm</u> <u>Sm</u> <u>Sm</u> <u>Sm</u> <u>Sm</u> <u>Sm</u> <u>Sm</u> <u>Sm</u> <u>Sm</u> <u>Sm</u> <u>Sm</u> <u>Sm</u> <u>Sm</u> <u>Sm</u> <u>Sm</u> <u>Sm</u> <u>Sm</u> <u>Sm</u> <u>Sm</u> <u>Sm</u> <u>Sm</u> <u>Sm</u> <u>Sm</u> <u>Sm</u> <u>Sm</u> <u>Sm</u> <u>Sm</u> <u>Sm</u> <u>Sm</u> <u>Sm</u> <u>Sm</u> <u>Sm</u> <u>Sm</u> <u>Sm</u> <u>Sm</u> <u>Sm</u> <u>Sm</u> <u>Sm</u> <u>Sm</u> <u>Sm</u> <u>Sm</u> <u>Sm</u> <u>Sm</u> <u>Sm</u> <u>Sm</u> <u>Sm</u> <u>Sm</u> <u>Sm</u> <u>Sm</u> <u>Sm</u> <u>Sm</u> <u>Sm</u> <u>Sm</u> <u>Sm</u> <u>Sm</u> <u>Sm</u> <u>Sm</u> <u>Sm</u> <u>Sm</u> <u>Sm</u> <u>Sm</u> <u>Sm</u> <u>Sm</u> <u>Sm</u> <u>Sm</u> <u>Sm</u> <u>Sm</u> <u>Sm</u> <u>Sm</u> <u>Sm</u> <u>Sm</u> <u>Sm</u> <u>Sm</u> <u>Sm</u> <u>Sm</u> <u>Sm</u> <u>Sm</u> <u>Sm</u> <u>Sm</u> <u>Sm</u> <u>Sm</u> <u>Sm</u> <u>Sm</u> <u>Sm</u> <u>Sm</u> <u>Sm</u> <u>Sm</u> <u>Sm</u> <u>Sm</u> <u>Sm</u> <u>Sm</u> <u>Sm</u> <u>Sm</u> <u>Sm</u> <u>Sm</u> <u>Sm</u> <u>Sm</u> <u>Sm</u> <u>Sm</u> <u>Sm</u> <u>Sm</u> <u>Sm</u> <u>Sm</u> <u>Sm</u> <u>Sm</u> <u>Sm</u> <u>Sm</u> <u>Sm</u> <u>Sm</u> <u>Sm</u> <u>Sm</u> <u>Sm</u> <u>Sm</u> <u>Sm</u> <u>Sm</u> <u>Sm</u> <u>Sm</u> <u>Sm</u> <u>Sm</u> <u>Sm</u> <u>Sm</u> <u>Sm</u> <u>Sm</u> <u>Sm</u> <u>Sm</u> <u>Sm</u> <u>Sm</u> <u>Sm</u> <u>Sm</u> <u>Sm</u> <u>Sm</u> <u>Sm</u> <u>Sm</u> <u>Sm</u> <u>Sm</u> <u>Sm</u> <u>Sm</u> <u>Sm</u> <u>Sm</u> <u>Sm</u> <u>Sm</u> <u>Sm</u> <u>Sm</u> <u>Sm</u> <u>Sm</u> <u>Sm</u> <u>Sm</u> <u>Sm</u> <u>Sm</u> <u>Sm</u> <u>Sm</u> <u>Sm</u> <u>Sm</u> <u>Sm</u> <u>Sm</u> <u>Sm</u> <u>Sm</u> <u>Sm</u> <u>Sm</u> <u>Sm</u> <u>Sm</u> <u>Sm</u> <u>Sm</u> <u>Sm</u> <u>Sm</u> <u>Sm</u> <u>Sm</u> <u>Sm</u> <u>Sm</u> <u>Sm</u> <u>Sm</u> <u>Sm</u> <u>Sm</u> <u>Sm</u> <u>Sm</u> <u>Sm</u> <u>Sm</u> <u>Sm</u> <u>Sm</u> <u>Sm</u> <u>Sm</u> <u>Sm</u> <u>Sm</u> <u>Sm</u> <u>Sm</u> <u>Sm</u> <u>Sm</u> <u>Sm</u> <u>Sm</u> <u>Sm</u> <u>Sm</u> <u>Sm</u> <u>Sm</u> <u>Sm</u> <u>Sm</u> <u>Sm</u> <u>Sm</u> <u>Sm</u> <u>Sm</u> <u>Sm</u> <u>Sm</u> <u>Sm</u> <u>Sm</u> <u>Sm</u> <u>Sm</u> <u>Sm</u> <u>Sm</u> <u>Sm</u> <u>Sm</u> <u>Sm</u> <u>Sm</u> <u>Sm</u> <u>Sm</u> <u>Sm</u> <u>Sm</u> <u>Sm</u> <u>Sm</u> <u>Sm</u> <u>Sm</u> <u>Sm</u> <u>Sm</u> <u>Sm</u> <u>Sm</u> <u>Sm</u> <u>Sm</u> <u>Sm</u> <u>Sm</u> <u>Sm</u> <u>Sm</u> <u>Sm</u> <u>Sm</u> <u>Sm</u> <u>Sm</u> <u>Sm</u> <u>Sm</u> <u>Sm</u> <u>Sm</u> <u>Sm</u> <u>Sm</u> <u>Sm</u> <u>Sm</u> <u>Sm</u> <u>Sm</u> <u>Sm</u> <u>Sm</u> <u>Sm</u> <u>Sm</u> <u>Sm</u> <u>Sm</u> <u>Sm</u> <u>Sm</u> <u>Sm</u> <u>Sm</u> <u>Sm</u> <u>Sm</u> <u>Sm</u> <u>Sm</u> <u>Sm</u> <u>Sm</u> <u>Sm</u> <u>Sm</u> <u>Sm</u> <u>Sm</u> <u>Sm</u>	193 DBH 2.3 6.2 72 39 6.4 7.5 9.3 5.9 7.5 9.3 5.9 7.5 8.8 8.3 9.1 4.0 7.7 5.0 9.7 7.7 5.0 9.7 7.7 5.0 9.3 6.5	Wa 61 62 63 64 65 66 67 68 67 70 71 72 73 74 75 76 77 78 79 80 81 82	ypoint #	895
30 1 2 3 4 5 6 7 8 9 10 11 12 13 14 15 16 17 18 19 20 21 22 23	KA Colgate Un Parcel: Str Str Str Str Str Str Str Str	9.4 IVERSITY F HSN DBH 4.4 7.2 6.4 6.6 7.1 6.3 3.4 6.7 7.1 6.3 3.4 8.3 3.4 8.3 3.4 8.3 3.4 8.3 3.4 8.3 3.4 8.3 3.4 8.3 3.4 8.3 3.4 8.3 3.4 8.3 3.4 8.3 3.4 8.3 3.4 8.3 3.4 8.3 3.4 8.3 3.4 8.3 3.4 8.3 3.4 8.3 3.4 8.3 8.4 8.5 8.5 8.5 8.5 8.5 8.5 8.5 8.5	31 32 33 34 35 36 37 38 39 40 41 42 43 44 45 45 46 47 48 49 50 51 52 52 53	Plot ID: <u>Species</u> <u>Sm</u> <u>Sm</u> <u>Sm</u> <u>Sm</u> <u>Sm</u> <u>Sm</u> <u>Sm</u> <u>Sm</u> <u>Sm</u> <u>Sm</u> <u>Sm</u> <u>Sm</u> <u>Sm</u> <u>Sm</u> <u>Sm</u> <u>Sm</u> <u>Sm</u> <u>Sm</u> <u>Sm</u> <u>Sm</u> <u>Sm</u> <u>Sm</u> <u>Sm</u> <u>Sm</u> <u>Sm</u> <u>Sm</u> <u>Sm</u> <u>Sm</u> <u>Sm</u> <u>Sm</u> <u>Sm</u> <u>Sm</u> <u>Sm</u> <u>Sm</u> <u>Sm</u> <u>Sm</u> <u>Sm</u> <u>Sm</u> <u>Sm</u> <u>Sm</u> <u>Sm</u> <u>Sm</u> <u>Sm</u> <u>Sm</u> <u>Sm</u> <u>Sm</u> <u>Sm</u> <u>Sm</u> <u>Sm</u> <u>Sm</u> <u>Sm</u> <u>Sm</u> <u>Sm</u> <u>Sm</u> <u>Sm</u> <u>Sm</u> <u>Sm</u> <u>Sm</u> <u>Sm</u> <u>Sm</u> <u>Sm</u> <u>Sm</u> <u>Sm</u> <u>Sm</u> <u>Sm</u> <u>Sm</u> <u>Sm</u> <u>Sm</u> <u>Sm</u> <u>Sm</u> <u>Sm</u> <u>Sm</u> <u>Sm</u> <u>Sm</u> <u>Sm</u> <u>Sm</u> <u>Sm</u> <u>Sm</u> <u>Sm</u> <u>Sm</u> <u>Sm</u> <u>Sm</u> <u>Sm</u> <u>Sm</u> <u>Sm</u> <u>Sm</u> <u>Sm</u> <u>Sm</u> <u>Sm</u> <u>Sm</u> <u>Sm</u> <u>Sm</u> <u>Sm</u> <u>Sm</u> <u>Sm</u> <u>Sm</u> <u>Sm</u> <u>Sm</u> <u>Sm</u> <u>Sm</u> <u>Sm</u> <u>Sm</u> <u>Sm</u> <u>Sm</u> <u>Sm</u> <u>Sm</u> <u>Sm</u> <u>Sm</u> <u>Sm</u> <u>Sm</u> <u>Sm</u> <u>Sm</u> <u>Sm</u> <u>Sm</u> <u>Sm</u> <u>Sm</u> <u>Sm</u> <u>Sm</u> <u>Sm</u> <u>Sm</u> <u>Sm</u> <u>Sm</u> <u>Sm</u> <u>Sm</u> <u>Sm</u> <u>Sm</u> <u>Sm</u> <u>Sm</u> <u>Sm</u> <u>Sm</u> <u>Sm</u> <u>Sm</u> <u>Sm</u> <u>Sm</u> <u>Sm</u> <u>Sm</u> <u>Sm</u> <u>Sm</u> <u>Sm</u> <u>Sm</u> <u>Sm</u> <u>Sm</u> <u>Sm</u> <u>Sm</u> <u>Sm</u> <u>Sm</u> <u>Sm</u> <u>Sm</u> <u>Sm</u> <u>Sm</u> <u>Sm</u> <u>Sm</u> <u>Sm</u> <u>Sm</u> <u>Sm</u> <u>Sm</u> <u>Sm</u> <u>Sm</u> <u>Sm</u> <u>Sm</u> <u>Sm</u> <u>Sm</u> <u>Sm</u> <u>Sm</u> <u>Sm</u> <u>Sm</u> <u>Sm</u> <u>Sm</u> <u>Sm</u> <u>Sm</u> <u>Sm</u> <u>Sm</u> <u>Sm</u> <u>Sm</u> <u>Sm</u> <u>Sm</u> <u>Sm</u> <u>Sm</u> <u>Sm</u> <u>Sm</u> <u>Sm</u> <u>Sm</u> <u>Sm</u> <u>Sm</u> <u>Sm</u> <u>Sm</u> <u>Sm</u> <u>Sm</u> <u>Sm</u> <u>Sm</u> <u>Sm</u> <u>Sm</u> <u>Sm</u> <u>Sm</u> <u>Sm</u> <u>Sm</u> <u>Sm</u> <u>Sm</u> <u>Sm</u> <u>Sm</u> <u>Sm</u> <u>Sm</u> <u>Sm</u> <u>Sm</u> <u>Sm</u> <u>Sm</u> <u>Sm</u> <u>Sm</u> <u>Sm</u> <u>Sm</u> <u>Sm</u> <u>Sm</u> <u>Sm</u> <u>Sm</u> <u>Sm</u> <u>Sm</u> <u>Sm</u> <u>Sm</u> <u>Sm</u> <u>Sm</u> <u>Sm</u> <u>Sm</u> <u>Sm</u> <u>Sm</u> <u>Sm</u> <u>Sm</u> <u>Sm</u> <u>Sm</u> <u>Sm</u> <u>Sm</u> <u>Sm</u> <u>Sm</u> <u>Sm</u> <u>Sm</u> <u>Sm</u> <u>Sm</u> <u>Sm</u> <u>Sm</u> <u>Sm</u> <u>Sm</u> <u>Sm</u> <u>Sm</u> <u>Sm</u> <u>Sm</u> <u>Sm</u> <u>Sm</u> <u>Sm</u> <u>Sm</u> <u>Sm</u> <u>Sm</u> <u>Sm</u> <u>Sm</u> <u>Sm</u> <u>Sm</u> <u>Sm</u> <u>Sm</u> <u>Sm</u> <u>Sm</u> <u>Sm</u> <u>Sm</u> <u>Sm</u> <u>Sm</u> <u>Sm</u> <u>Sm</u> <u>Sm</u> <u>Sm</u> <u>Sm</u> <u>Sm</u> <u>Sm</u> <u>Sm</u> <u>Sm</u> <u>Sm</u> <u>Sm</u> <u>Sm</u> <u>Sm</u> <u>Sm</u> <u>Sm</u> <u>Sm</u> <u>Sm</u> <u>Sm</u> <u>Sm</u> <u>Sm</u> <u>Sm</u> <u>Sm</u> <u>Sm</u> <u>Sm</u> <u>Sm</u> <u>Sm</u> <u>Sm</u> <u>Sm</u> <u>Sm</u> <u>Sm</u> <u>Sm</u> <u>Sm</u> <u>Sm</u> <u>Sm</u> <u>Sm</u> <u>Sm</u> <u>Sm</u> <u>Sm</u> <u>Sm</u> <u>Sm</u> <u>Sm</u> <u>Sm</u> <u>Sm</u> <u>Sm</u> <u>Sm</u> <u>Sm</u> <u>Sm</u> <u>Sm</u> <u>Sm</u> <u>Sm</u> <u>Sm</u> <u>Sm</u> <u>Sm</u> <u>Sm</u> <u>Sm</u> <u>Sm</u> <u>Sm</u> <u>Sm</u> <u>Sm</u> <u>Sm</u> <u>Sm</u> <u>Sm</u> <u>Sm</u> <u>Sm</u> <u>Sm</u> <u>Sm</u> <u>Sm</u> <u>Sm</u> <u>Sm</u> <u>Sm</u> <u>Sm</u> <u>Sm</u> <u>Sm</u> <u>Sm</u> <u>Sm</u> <u>Sm</u>	193 DBH 2.3 6.2 72 39 6.4 7.5 9.3 5.9 7.5 9.3 5.9 7.5 8.8 8.3 9.1 4.0 7.7 5.0 9.7 7.7 5.0 9.7 7.7 5.0 9.3 6.5	Wa 61 62 63 64 65 66 67 68 99 70 71 72 73 74 75 76 77 78 79 80 81 82 83	yypoint #	895
1 2 3 4 5 6 7 8 9 10 11 12 13 14 15 16 17 18 19 20 21 22 23 24 25 25 26 20 20 20 20 20 20 20 20 20 20	NA Parcel: Species Sh Sh Sh Sh Sh Sh Sh Sh Sh Sh Sh Sh Sh	9.4 Wersity F. H5N DBH 4.4 9.2 5.6 7.1 6.6 7.1 6.5 6.7 6.7 6.7 6.7 6.7 6.7 6.7 6.7	31 32 33 34 35 36 37 37 38 39 40 41 42 43 40 41 42 43 40 41 42 50 51 52 55 54 55	Plot ID: <u>Species</u> <u>Sm</u> <u>Sm</u> <u>Sm</u> <u>Sm</u> <u>Sm</u> <u>Sm</u> <u>Sm</u> <u>Sm</u> <u>Sm</u> <u>Sm</u> <u>Sm</u> <u>Sm</u> <u>Sm</u> <u>Sm</u> <u>Sm</u> <u>Sm</u> <u>Sm</u> <u>Sm</u> <u>Sm</u> <u>Sm</u> <u>Sm</u> <u>Sm</u> <u>Sm</u> <u>Sm</u> <u>Sm</u> <u>Sm</u> <u>Sm</u> <u>Sm</u> <u>Sm</u> <u>Sm</u> <u>Sm</u> <u>Sm</u> <u>Sm</u> <u>Sm</u> <u>Sm</u> <u>Sm</u> <u>Sm</u> <u>Sm</u> <u>Sm</u> <u>Sm</u> <u>Sm</u> <u>Sm</u> <u>Sm</u> <u>Sm</u> <u>Sm</u> <u>Sm</u> <u>Sm</u> <u>Sm</u> <u>Sm</u> <u>Sm</u> <u>Sm</u> <u>Sm</u> <u>Sm</u> <u>Sm</u> <u>Sm</u> <u>Sm</u> <u>Sm</u> <u>Sm</u> <u>Sm</u> <u>Sm</u> <u>Sm</u> <u>Sm</u> <u>Sm</u> <u>Sm</u> <u>Sm</u> <u>Sm</u> <u>Sm</u> <u>Sm</u> <u>Sm</u> <u>Sm</u> <u>Sm</u> <u>Sm</u> <u>Sm</u> <u>Sm</u> <u>Sm</u> <u>Sm</u> <u>Sm</u> <u>Sm</u> <u>Sm</u> <u>Sm</u> <u>Sm</u> <u>Sm</u> <u>Sm</u> <u>Sm</u> <u>Sm</u> <u>Sm</u> <u>Sm</u> <u>Sm</u> <u>Sm</u> <u>Sm</u> <u>Sm</u> <u>Sm</u> <u>Sm</u> <u>Sm</u> <u>Sm</u> <u>Sm</u> <u>Sm</u> <u>Sm</u> <u>Sm</u> <u>Sm</u> <u>Sm</u> <u>Sm</u> <u>Sm</u> <u>Sm</u> <u>Sm</u> <u>Sm</u> <u>Sm</u> <u>Sm</u> <u>Sm</u> <u>Sm</u> <u>Sm</u> <u>Sm</u> <u>Sm</u> <u>Sm</u> <u>Sm</u> <u>Sm</u> <u>Sm</u> <u>Sm</u> <u>Sm</u> <u>Sm</u> <u>Sm</u> <u>Sm</u> <u>Sm</u> <u>Sm</u> <u>Sm</u> <u>Sm</u> <u>Sm</u> <u>Sm</u> <u>Sm</u> <u>Sm</u> <u>Sm</u> <u>Sm</u> <u>Sm</u> <u>Sm</u> <u>Sm</u> <u>Sm</u> <u>Sm</u> <u>Sm</u> <u>Sm</u> <u>Sm</u> <u>Sm</u> <u>Sm</u> <u>Sm</u> <u>Sm</u> <u>Sm</u> <u>Sm</u> <u>Sm</u> <u>Sm</u> <u>Sm</u> <u>Sm</u> <u>Sm</u> <u>Sm</u> <u>Sm</u> <u>Sm</u> <u>Sm</u> <u>Sm</u> <u>Sm</u> <u>Sm</u> <u>Sm</u> <u>Sm</u> <u>Sm</u> <u>Sm</u> <u>Sm</u> <u>Sm</u> <u>Sm</u> <u>Sm</u> <u>Sm</u> <u>Sm</u> <u>Sm</u> <u>Sm</u> <u>Sm</u> <u>Sm</u> <u>Sm</u> <u>Sm</u> <u>Sm</u> <u>Sm</u> <u>Sm</u> <u>Sm</u> <u>Sm</u> <u>Sm</u> <u>Sm</u> <u>Sm</u> <u>Sm</u> <u>Sm</u> <u>Sm</u> <u>Sm</u> <u>Sm</u> <u>Sm</u> <u>Sm</u> <u>Sm</u> <u>Sm</u> <u>Sm</u> <u>Sm</u> <u>Sm</u> <u>Sm</u> <u>Sm</u> <u>Sm</u> <u>Sm</u> <u>Sm</u> <u>Sm</u> <u>Sm</u> <u>Sm</u> <u>Sm</u> <u>Sm</u> <u>Sm</u> <u>Sm</u> <u>Sm</u> <u>Sm</u> <u>Sm</u> <u>Sm</u> <u>Sm</u> <u>Sm</u> <u>Sm</u> <u>Sm</u> <u>Sm</u> <u>Sm</u> <u>Sm</u> <u>Sm</u> <u>Sm</u> <u>Sm</u> <u>Sm</u> <u>Sm</u> <u>Sm</u> <u>Sm</u> <u>Sm</u> <u>Sm</u> <u>Sm</u> <u>Sm</u> <u>Sm</u> <u>Sm</u> <u>Sm</u> <u>Sm</u> <u>Sm</u> <u>Sm</u> <u>Sm</u> <u>Sm</u> <u>Sm</u> <u>Sm</u> <u>Sm</u> <u>Sm</u> <u>Sm</u> <u>Sm</u> <u>Sm</u> <u>Sm</u> <u>Sm</u> <u>Sm</u> <u>Sm</u> <u>Sm</u> <u>Sm</u> <u>Sm</u> <u>Sm</u> <u>Sm</u> <u>Sm</u> <u>Sm</u> <u>Sm</u> <u>Sm</u> <u>Sm</u> <u>Sm</u> <u>Sm</u> <u>Sm</u> <u>Sm</u> <u>Sm</u> <u>Sm</u> <u>Sm</u> <u>Sm</u> <u>Sm</u> <u>Sm</u> <u>Sm</u> <u>Sm</u> <u>Sm</u> <u>Sm</u> <u>Sm</u> <u>Sm</u> <u>Sm</u> <u>Sm</u> <u>Sm</u> <u>Sm</u> <u>Sm</u> <u>Sm</u> <u>Sm</u> <u>Sm</u> <u>Sm</u> <u>Sm</u> <u>Sm</u> <u>Sm</u> <u>Sm</u> <u>Sm</u> <u>Sm</u> <u>Sm</u> <u>Sm</u> <u>Sm</u> <u>Sm</u> <u>Sm</u> <u>Sm</u> <u>Sm</u> <u>Sm</u> <u>Sm</u> <u>Sm</u> <u>Sm</u> <u>Sm</u> <u>Sm</u> <u>Sm</u> <u>Sm</u> <u>Sm</u> <u>Sm</u> <u>Sm</u> <u>Sm</u> <u>Sm</u> <u>Sm</u> <u>Sm</u> <u>Sm</u> <u>Sm</u> <u>Sm</u> <u>Sm</u> <u>Sm</u> <u>Sm</u> <u>Sm</u> <u>Sm</u> <u>Sm</u> <u>Sm</u> <u>Sm</u> <u>Sm</u> <u>Sm</u> <u>Sm</u> <u>Sm</u> <u>Sm</u> <u>Sm</u> <u>Sm</u> <u>Sm</u> <u>Sm</u> <u>Sm</u> <u>Sm</u> <u>Sm</u> <u>Sm</u> <u>Sm</u> <u>Sm</u> <u>Sm</u> <u>Sm</u>	193 DBH 2.3 6.2 72 39 6.4 7.5 9.3 5.9 7.5 9.3 5.9 7.5 8.8 8.3 9.1 4.0 7.7 5.0 9.7 7.7 5.0 9.7 7.7 5.0 9.3 8.8 8.3 9.1 7.7 7.7 5.0 9.3 9.5 9.5 9.5 9.5 9.5 9.5 9.5 9.5 9.5 9.5	Wa 61 62 63 64 65 66 67 67 68 69 70 71 72 73 74 75 76 77 78 80 81 82 83 84 85	yypoint #	<u>ВЯ5</u> <u>DBH</u>
1 2 3 4 5 6 7 8 9 10 11 12 13 14 15 16 17 18 19 20 21 22 23 24 25 26	KA Colgate Un Parcel: Stretces Stret St	9.4 1.4 1.4 1.4 1.4 1.4 1.4 1.4 1	31 32 33 34 35 36 37 38 39 40 41 42 43 40 41 42 43 44 44 45 46 47 48 50 51 52 53 54 55 55 56	Plot ID: <u>Species</u> <u>Sm</u> <u>Sm</u> <u>Sm</u> <u>Sm</u> <u>Sm</u> <u>Sm</u> <u>Sm</u> <u>Sm</u> <u>Sm</u> <u>Sm</u> <u>Sm</u> <u>Sm</u> <u>Sm</u> <u>Sm</u> <u>Sm</u> <u>Sm</u> <u>Sm</u> <u>Sm</u> <u>Sm</u> <u>Sm</u> <u>Sm</u> <u>Sm</u> <u>Sm</u> <u>Sm</u> <u>Sm</u> <u>Sm</u> <u>Sm</u> <u>Sm</u> <u>Sm</u> <u>Sm</u> <u>Sm</u> <u>Sm</u> <u>Sm</u> <u>Sm</u> <u>Sm</u> <u>Sm</u> <u>Sm</u> <u>Sm</u> <u>Sm</u> <u>Sm</u> <u>Sm</u> <u>Sm</u> <u>Sm</u> <u>Sm</u> <u>Sm</u> <u>Sm</u> <u>Sm</u> <u>Sm</u> <u>Sm</u> <u>Sm</u> <u>Sm</u> <u>Sm</u> <u>Sm</u> <u>Sm</u> <u>Sm</u> <u>Sm</u> <u>Sm</u> <u>Sm</u> <u>Sm</u> <u>Sm</u> <u>Sm</u> <u>Sm</u> <u>Sm</u> <u>Sm</u> <u>Sm</u> <u>Sm</u> <u>Sm</u> <u>Sm</u> <u>Sm</u> <u>Sm</u> <u>Sm</u> <u>Sm</u> <u>Sm</u> <u>Sm</u> <u>Sm</u> <u>Sm</u> <u>Sm</u> <u>Sm</u> <u>Sm</u> <u>Sm</u> <u>Sm</u> <u>Sm</u> <u>Sm</u> <u>Sm</u> <u>Sm</u> <u>Sm</u> <u>Sm</u> <u>Sm</u> <u>Sm</u> <u>Sm</u> <u>Sm</u> <u>Sm</u> <u>Sm</u> <u>Sm</u> <u>Sm</u> <u>Sm</u> <u>Sm</u> <u>Sm</u> <u>Sm</u> <u>Sm</u> <u>Sm</u> <u>Sm</u> <u>Sm</u> <u>Sm</u> <u>Sm</u> <u>Sm</u> <u>Sm</u> <u>Sm</u> <u>Sm</u> <u>Sm</u> <u>Sm</u> <u>Sm</u> <u>Sm</u> <u>Sm</u> <u>Sm</u> <u>Sm</u> <u>Sm</u> <u>Sm</u> <u>Sm</u> <u>Sm</u> <u>Sm</u> <u>Sm</u> <u>Sm</u> <u>Sm</u> <u>Sm</u> <u>Sm</u> <u>Sm</u> <u>Sm</u> <u>Sm</u> <u>Sm</u> <u>Sm</u> <u>Sm</u> <u>Sm</u> <u>Sm</u> <u>Sm</u> <u>Sm</u> <u>Sm</u> <u>Sm</u> <u>Sm</u> <u>Sm</u> <u>Sm</u> <u>Sm</u> <u>Sm</u> <u>Sm</u> <u>Sm</u> <u>Sm</u> <u>Sm</u> <u>Sm</u> <u>Sm</u> <u>Sm</u> <u>Sm</u> <u>Sm</u> <u>Sm</u> <u>Sm</u> <u>Sm</u> <u>Sm</u> <u>Sm</u> <u>Sm</u> <u>Sm</u> <u>Sm</u> <u>Sm</u> <u>Sm</u> <u>Sm</u> <u>Sm</u> <u>Sm</u> <u>Sm</u> <u>Sm</u> <u>Sm</u> <u>Sm</u> <u>Sm</u> <u>Sm</u> <u>Sm</u> <u>Sm</u> <u>Sm</u> <u>Sm</u> <u>Sm</u> <u>Sm</u> <u>Sm</u> <u>Sm</u> <u>Sm</u> <u>Sm</u> <u>Sm</u> <u>Sm</u> <u>Sm</u> <u>Sm</u> <u>Sm</u> <u>Sm</u> <u>Sm</u> <u>Sm</u> <u>Sm</u> <u>Sm</u> <u>Sm</u> <u>Sm</u> <u>Sm</u> <u>Sm</u> <u>Sm</u> <u>Sm</u> <u>Sm</u> <u>Sm</u> <u>Sm</u> <u>Sm</u> <u>Sm</u> <u>Sm</u> <u>Sm</u> <u>Sm</u> <u>Sm</u> <u>Sm</u> <u>Sm</u> <u>Sm</u> <u>Sm</u> <u>Sm</u> <u>Sm</u> <u>Sm</u> <u>Sm</u> <u>Sm</u> <u>Sm</u> <u>Sm</u> <u>Sm</u> <u>Sm</u> <u>Sm</u> <u>Sm</u> <u>Sm</u> <u>Sm</u> <u>Sm</u> <u>Sm</u> <u>Sm</u> <u>Sm</u> <u>Sm</u> <u>Sm</u> <u>Sm</u> <u>Sm</u> <u>Sm</u> <u>Sm</u> <u>Sm</u> <u>Sm</u> <u>Sm</u> <u>Sm</u> <u>Sm</u> <u>Sm</u> <u>Sm</u> <u>Sm</u> <u>Sm</u> <u>Sm</u> <u>Sm</u> <u>Sm</u> <u>Sm</u> <u>Sm</u> <u>Sm</u> <u>Sm</u> <u>Sm</u> <u>Sm</u> <u>Sm</u> <u>Sm</u> <u>Sm</u> <u>Sm</u> <u>Sm</u> <u>Sm</u> <u>Sm</u> <u>Sm</u> <u>Sm</u> <u>Sm</u> <u>Sm</u> <u>Sm</u> <u>Sm</u> <u>Sm</u> <u>Sm</u> <u>Sm</u> <u>Sm</u> <u>Sm</u> <u>Sm</u> <u>Sm</u> <u>Sm</u> <u>Sm</u> <u>Sm</u> <u>Sm</u> <u>Sm</u> <u>Sm</u> <u>Sm</u> <u>Sm</u> <u>Sm</u> <u>Sm</u> <u>Sm</u> <u>Sm</u> <u>Sm</u> <u>Sm</u> <u>Sm</u> <u>Sm</u> <u>Sm</u> <u>Sm</u> <u>Sm</u> <u>Sm</u> <u>Sm</u> <u>Sm</u> <u>Sm</u> <u>Sm</u> <u>Sm</u> <u>Sm</u> <u>Sm</u> <u>Sm</u> <u>Sm</u> <u>Sm</u> <u>Sm</u> <u>Sm</u> <u>Sm</u> <u>Sm</u> <u>Sm</u> <u>Sm</u> <u>Sm</u> <u>Sm</u> <u>Sm</u> <u>Sm</u> <u>Sm</u> <u>Sm</u> <u>Sm</u> <u>Sm</u> <u>Sm</u> <u>Sm</u> <u>Sm</u> <u>Sm</u> <u>Sm</u> <u>Sm</u> <u>Sm</u> <u>Sm</u> <u>Sm</u> <u>Sm</u> <u>Sm</u> <u>Sm</u> <u>Sm</u> <u>Sm</u> <u>Sm</u> <u>Sm</u> <u>Sm</u> <u>Sm</u> <u>Sm</u> <u>Sm</u> <u>Sm</u> <u>Sm</u> <u>Sm</u>	193 DBH 2.3 6.2 72 39 6.4 7.5 9.3 5.9 7.5 9.3 5.9 7.5 8.8 8.3 9.1 4.0 7.7 5.0 9.7 7.7 5.0 9.7 7.7 5.0 9.3 8.8 8.3 9.1 7.7 7.7 5.0 9.3 9.5 9.5 9.5 9.5 9.5 9.5 9.5 9.5 9.5 9.5	Wa 61 62 63 64 65 66 66 66 67 68 69 70 71 72 73 74 75 76 77 78 80 81 82 83 84 85 86	yypoint #	<u>ВЯ5</u> <u>DBH</u>
1 2 3 4 5 6 7 8 9 10 11 12 13 14 15 16 17 18 19 20 21 22 23 24 25 26 27	NA NA Solgate Unit Species Statistics	9.4 HSN DBH 454 556 7.2 8.4 6.4 6.3 5.3 8.4 8.3 8.4 8.3 8.4 8.3 8.4 8.3 8.4 8.3 8.4 8.4 9.2 9.2 9.2 9.2 9.2 9.2 9.2 9.2	31 32 33 34 35 36 37 38 39 40 41 42 43 44 45 42 43 44 45 51 55 55 55 55 55 55	Plot ID: <u>Species</u> <u>Sm</u> <u>Sm</u> <u>Sm</u> <u>Sm</u> <u>Sm</u> <u>Sm</u> <u>Sm</u> <u>Sm</u> <u>Sm</u> <u>Sm</u> <u>Sm</u> <u>Sm</u> <u>Sm</u> <u>Sm</u> <u>Sm</u> <u>Sm</u> <u>Sm</u> <u>Sm</u> <u>Sm</u> <u>Sm</u> <u>Sm</u> <u>Sm</u> <u>Sm</u> <u>Sm</u> <u>Sm</u> <u>Sm</u> <u>Sm</u> <u>Sm</u> <u>Sm</u> <u>Sm</u> <u>Sm</u> <u>Sm</u> <u>Sm</u> <u>Sm</u> <u>Sm</u> <u>Sm</u> <u>Sm</u> <u>Sm</u> <u>Sm</u> <u>Sm</u> <u>Sm</u> <u>Sm</u> <u>Sm</u> <u>Sm</u> <u>Sm</u> <u>Sm</u> <u>Sm</u> <u>Sm</u> <u>Sm</u> <u>Sm</u> <u>Sm</u> <u>Sm</u> <u>Sm</u> <u>Sm</u> <u>Sm</u> <u>Sm</u> <u>Sm</u> <u>Sm</u> <u>Sm</u> <u>Sm</u> <u>Sm</u> <u>Sm</u> <u>Sm</u> <u>Sm</u> <u>Sm</u> <u>Sm</u> <u>Sm</u> <u>Sm</u> <u>Sm</u> <u>Sm</u> <u>Sm</u> <u>Sm</u> <u>Sm</u> <u>Sm</u> <u>Sm</u> <u>Sm</u> <u>Sm</u> <u>Sm</u> <u>Sm</u> <u>Sm</u> <u>Sm</u> <u>Sm</u> <u>Sm</u> <u>Sm</u> <u>Sm</u> <u>Sm</u> <u>Sm</u> <u>Sm</u> <u>Sm</u> <u>Sm</u> <u>Sm</u> <u>Sm</u> <u>Sm</u> <u>Sm</u> <u>Sm</u> <u>Sm</u> <u>Sm</u> <u>Sm</u> <u>Sm</u> <u>Sm</u> <u>Sm</u> <u>Sm</u> <u>Sm</u> <u>Sm</u> <u>Sm</u> <u>Sm</u> <u>Sm</u> <u>Sm</u> <u>Sm</u> <u>Sm</u> <u>Sm</u> <u>Sm</u> <u>Sm</u> <u>Sm</u> <u>Sm</u> <u>Sm</u> <u>Sm</u> <u>Sm</u> <u>Sm</u> <u>Sm</u> <u>Sm</u> <u>Sm</u> <u>Sm</u> <u>Sm</u> <u>Sm</u> <u>Sm</u> <u>Sm</u> <u>Sm</u> <u>Sm</u> <u>Sm</u> <u>Sm</u> <u>Sm</u> <u>Sm</u> <u>Sm</u> <u>Sm</u> <u>Sm</u> <u>Sm</u> <u>Sm</u> <u>Sm</u> <u>Sm</u> <u>Sm</u> <u>Sm</u> <u>Sm</u> <u>Sm</u> <u>Sm</u> <u>Sm</u> <u>Sm</u> <u>Sm</u> <u>Sm</u> <u>Sm</u> <u>Sm</u> <u>Sm</u> <u>Sm</u> <u>Sm</u> <u>Sm</u> <u>Sm</u> <u>Sm</u> <u>Sm</u> <u>Sm</u> <u>Sm</u> <u>Sm</u> <u>Sm</u> <u>Sm</u> <u>Sm</u> <u>Sm</u> <u>Sm</u> <u>Sm</u> <u>Sm</u> <u>Sm</u> <u>Sm</u> <u>Sm</u> <u>Sm</u> <u>Sm</u> <u>Sm</u> <u>Sm</u> <u>Sm</u> <u>Sm</u> <u>Sm</u> <u>Sm</u> <u>Sm</u> <u>Sm</u> <u>Sm</u> <u>Sm</u> <u>Sm</u> <u>Sm</u> <u>Sm</u> <u>Sm</u> <u>Sm</u> <u>Sm</u> <u>Sm</u> <u>Sm</u> <u>Sm</u> <u>Sm</u> <u>Sm</u> <u>Sm</u> <u>Sm</u> <u>Sm</u> <u>Sm</u> <u>Sm</u> <u>Sm</u> <u>Sm</u> <u>Sm</u> <u>Sm</u> <u>Sm</u> <u>Sm</u> <u>Sm</u> <u>Sm</u> <u>Sm</u> <u>Sm</u> <u>Sm</u> <u>Sm</u> <u>Sm</u> <u>Sm</u> <u>Sm</u> <u>Sm</u> <u>Sm</u> <u>Sm</u> <u>Sm</u> <u>Sm</u> <u>Sm</u> <u>Sm</u> <u>Sm</u> <u>Sm</u> <u>Sm</u> <u>Sm</u> <u>Sm</u> <u>Sm</u> <u>Sm</u> <u>Sm</u> <u>Sm</u> <u>Sm</u> <u>Sm</u> <u>Sm</u> <u>Sm</u> <u>Sm</u> <u>Sm</u> <u>Sm</u> <u>Sm</u> <u>Sm</u> <u>Sm</u> <u>Sm</u> <u>Sm</u> <u>Sm</u> <u>Sm</u> <u>Sm</u> <u>Sm</u> <u>Sm</u> <u>Sm</u> <u>Sm</u> <u>Sm</u> <u>Sm</u> <u>Sm</u> <u>Sm</u> <u>Sm</u> <u>Sm</u> <u>Sm</u> <u>Sm</u> <u>Sm</u> <u>Sm</u> <u>Sm</u> <u>Sm</u> <u>Sm</u> <u>Sm</u> <u>Sm</u> <u>Sm</u> <u>Sm</u> <u>Sm</u> <u>Sm</u> <u>Sm</u> <u>Sm</u> <u>Sm</u> <u>Sm</u> <u>Sm</u> <u>Sm</u> <u>Sm</u> <u>Sm</u> <u>Sm</u> <u>Sm</u> <u>Sm</u> <u>Sm</u> <u>Sm</u> <u>Sm</u> <u>Sm</u> <u>Sm</u> <u>Sm</u> <u>Sm</u> <u>Sm</u> <u>Sm</u> <u>Sm</u> <u>Sm</u> <u>Sm</u> <u>Sm</u> <u>Sm</u> <u>Sm</u> <u>Sm</u> <u>Sm</u> <u>Sm</u> <u>Sm</u> <u>Sm</u> <u>Sm</u> <u>Sm</u> <u>Sm</u> <u>Sm</u> <u>Sm</u> <u>Sm</u> <u>Sm</u> <u>Sm</u> <u>Sm</u> <u>Sm</u> <u>Sm</u> <u>Sm</u> <u>Sm</u> <u>Sm</u> <u>Sm</u> <u>Sm</u> <u>Sm</u> <u>Sm</u> <u>Sm</u> <u>Sm</u> <u>Sm</u> <u>Sm</u> <u>Sm</u> <u>Sm</u> <u>Sm</u> <u>Sm</u> <u>Sm</u> <u>Sm</u> <u>Sm</u> <u>Sm</u> <u>Sm</u> <u>Sm</u> <u>Sm</u> <u>Sm</u> <u>Sm</u> <u>Sm</u> <u>Sm</u> <u>Sm</u> <u>Sm</u>	193 DBH 2.3 6.2 72 39 6.4 7.5 9.3 5.9 7.5 9.3 5.9 7.5 8.8 8.3 9.1 4.0 7.7 5.0 9.7 7.7 5.0 9.7 7.7 5.0 9.3 8.8 8.3 9.1 7.7 7.7 5.0 9.3 9.5 9.5 9.5 9.5 9.5 9.5 9.5 9.5 9.5 9.5	Wa 61 62 63 65 66 67 68 67 70 71 72 73 74 75 76 77 78 79 80 81 82 83 84 85 88 87	yypoint #	<u>ВЯ5</u> <u>DBH</u>
30 1 2 3 4 5 6 7 7 8 9 9 10 11 12 13 14 15 16 17 18 19 20 21 22 23 24 25 26 27 28 27 28 28 29 20 20 20 20 20 20 20 20 20 20	NA NA NA NA NA NA NA NA NA NA	9.4 1.4 1.4 1.4 1.4 1.4 1.4 1.4 1	31 32 33 34 35 36 37 38 39 39 39 40 41 42 43 40 41 42 43 44 45 50 51 52 53 55 55 57 57 57 58	Plot ID: <u>Species</u> <u>Sm</u> <u>Sm</u> <u>Sm</u> <u>Sm</u> <u>Sm</u> <u>Sm</u> <u>Sm</u> <u>Sm</u> <u>Sm</u> <u>Sm</u> <u>Sm</u> <u>Sm</u> <u>Sm</u> <u>Sm</u> <u>Sm</u> <u>Sm</u> <u>Sm</u> <u>Sm</u> <u>Sm</u> <u>Sm</u> <u>Sm</u> <u>Sm</u> <u>Sm</u> <u>Sm</u> <u>Sm</u> <u>Sm</u> <u>Sm</u> <u>Sm</u> <u>Sm</u> <u>Sm</u> <u>Sm</u> <u>Sm</u> <u>Sm</u> <u>Sm</u> <u>Sm</u> <u>Sm</u> <u>Sm</u> <u>Sm</u> <u>Sm</u> <u>Sm</u> <u>Sm</u> <u>Sm</u> <u>Sm</u> <u>Sm</u> <u>Sm</u> <u>Sm</u> <u>Sm</u> <u>Sm</u> <u>Sm</u> <u>Sm</u> <u>Sm</u> <u>Sm</u> <u>Sm</u> <u>Sm</u> <u>Sm</u> <u>Sm</u> <u>Sm</u> <u>Sm</u> <u>Sm</u> <u>Sm</u> <u>Sm</u> <u>Sm</u> <u>Sm</u> <u>Sm</u> <u>Sm</u> <u>Sm</u> <u>Sm</u> <u>Sm</u> <u>Sm</u> <u>Sm</u> <u>Sm</u> <u>Sm</u> <u>Sm</u> <u>Sm</u> <u>Sm</u> <u>Sm</u> <u>Sm</u> <u>Sm</u> <u>Sm</u> <u>Sm</u> <u>Sm</u> <u>Sm</u> <u>Sm</u> <u>Sm</u> <u>Sm</u> <u>Sm</u> <u>Sm</u> <u>Sm</u> <u>Sm</u> <u>Sm</u> <u>Sm</u> <u>Sm</u> <u>Sm</u> <u>Sm</u> <u>Sm</u> <u>Sm</u> <u>Sm</u> <u>Sm</u> <u>Sm</u> <u>Sm</u> <u>Sm</u> <u>Sm</u> <u>Sm</u> <u>Sm</u> <u>Sm</u> <u>Sm</u> <u>Sm</u> <u>Sm</u> <u>Sm</u> <u>Sm</u> <u>Sm</u> <u>Sm</u> <u>Sm</u> <u>Sm</u> <u>Sm</u> <u>Sm</u> <u>Sm</u> <u>Sm</u> <u>Sm</u> <u>Sm</u> <u>Sm</u> <u>Sm</u> <u>Sm</u> <u>Sm</u> <u>Sm</u> <u>Sm</u> <u>Sm</u> <u>Sm</u> <u>Sm</u> <u>Sm</u> <u>Sm</u> <u>Sm</u> <u>Sm</u> <u>Sm</u> <u>Sm</u> <u>Sm</u> <u>Sm</u> <u>Sm</u> <u>Sm</u> <u>Sm</u> <u>Sm</u> <u>Sm</u> <u>Sm</u> <u>Sm</u> <u>Sm</u> <u>Sm</u> <u>Sm</u> <u>Sm</u> <u>Sm</u> <u>Sm</u> <u>Sm</u> <u>Sm</u> <u>Sm</u> <u>Sm</u> <u>Sm</u> <u>Sm</u> <u>Sm</u> <u>Sm</u> <u>Sm</u> <u>Sm</u> <u>Sm</u> <u>Sm</u> <u>Sm</u> <u>Sm</u> <u>Sm</u> <u>Sm</u> <u>Sm</u> <u>Sm</u> <u>Sm</u> <u>Sm</u> <u>Sm</u> <u>Sm</u> <u>Sm</u> <u>Sm</u> <u>Sm</u> <u>Sm</u> <u>Sm</u> <u>Sm</u> <u>Sm</u> <u>Sm</u> <u>Sm</u> <u>Sm</u> <u>Sm</u> <u>Sm</u> <u>Sm</u> <u>Sm</u> <u>Sm</u> <u>Sm</u> <u>Sm</u> <u>Sm</u> <u>Sm</u> <u>Sm</u> <u>Sm</u> <u>Sm</u> <u>Sm</u> <u>Sm</u> <u>Sm</u> <u>Sm</u> <u>Sm</u> <u>Sm</u> <u>Sm</u> <u>Sm</u> <u>Sm</u> <u>Sm</u> <u>Sm</u> <u>Sm</u> <u>Sm</u> <u>Sm</u> <u>Sm</u> <u>Sm</u> <u>Sm</u> <u>Sm</u> <u>Sm</u> <u>Sm</u> <u>Sm</u> <u>Sm</u> <u>Sm</u> <u>Sm</u> <u>Sm</u> <u>Sm</u> <u>Sm</u> <u>Sm</u> <u>Sm</u> <u>Sm</u> <u>Sm</u> <u>Sm</u> <u>Sm</u> <u>Sm</u> <u>Sm</u> <u>Sm</u> <u>Sm</u> <u>Sm</u> <u>Sm</u> <u>Sm</u> <u>Sm</u> <u>Sm</u> <u>Sm</u> <u>Sm</u> <u>Sm</u> <u>Sm</u> <u>Sm</u> <u>Sm</u> <u>Sm</u> <u>Sm</u> <u>Sm</u> <u>Sm</u> <u>Sm</u> <u>Sm</u> <u>Sm</u> <u>Sm</u> <u>Sm</u> <u>Sm</u> <u>Sm</u> <u>Sm</u> <u>Sm</u> <u>Sm</u> <u>Sm</u> <u>Sm</u> <u>Sm</u> <u>Sm</u> <u>Sm</u> <u>Sm</u> <u>Sm</u> <u>Sm</u> <u>Sm</u> <u>Sm</u> <u>Sm</u> <u>Sm</u> <u>Sm</u> <u>Sm</u> <u>Sm</u> <u>Sm</u> <u>Sm</u> <u>Sm</u> <u>Sm</u> <u>Sm</u> <u>Sm</u> <u>Sm</u> <u>Sm</u> <u>Sm</u> <u>Sm</u> <u>Sm</u> <u>Sm</u> <u>Sm</u> <u>Sm</u> <u>Sm</u> <u>Sm</u> <u>Sm</u> <u>Sm</u> <u>Sm</u> <u>Sm</u> <u>Sm</u> <u>Sm</u> <u>Sm</u> <u>Sm</u> <u>Sm</u> <u>Sm</u> <u>Sm</u> <u>Sm</u> <u>Sm</u> <u>Sm</u> <u>Sm</u> <u>Sm</u> <u>Sm</u> <u>Sm</u> <u>Sm</u> <u>Sm</u> <u>Sm</u> <u>Sm</u> <u>Sm</u> <u>Sm</u> <u>Sm</u> <u>Sm</u> <u>Sm</u> <u>Sm</u> <u>Sm</u> <u>Sm</u> <u>Sm</u> <u>Sm</u> <u>Sm</u> <u>Sm</u> <u>Sm</u> <u>Sm</u> <u>Sm</u> <u>Sm</u> <u>Sm</u> <u>Sm</u> <u>Sm</u> <u>Sm</u> <u>Sm</u> <u>Sm</u> <u>Sm</u> <u>Sm</u> <u>Sm</u> <u>Sm</u> <u>Sm</u> <u>Sm</u> <u>Sm</u>	193 DBH 2.3 6.2 72 39 6.4 7.5 9.3 5.9 7.5 9.3 5.9 7.5 8.8 8.3 9.1 4.0 7.7 5.0 9.7 7.7 5.0 9.7 7.7 5.0 9.3 8.8 8.3 9.1 7.7 7.7 5.0 9.3 9.5 9.5 9.5 9.5 9.5 9.5 9.5 9.5 9.5 9.5	Wa 61 62 63 64 65 66 67 68 69 99 70 71 72 73 74 75 76 77 74 75 76 77 80 81 82 83 84 85 867 88	yypoint #	<u>ВЯ5</u> <u>DBH</u>
1 2 3 4 5 6 7 8 9 10 11 12 13 14 15 16 17 18 19 20 21 22 23 24 25 26 27	NA NA Solgate Unit Species Statistics	9.4 HSN DBH 454 556 7.2 8.4 6.4 6.3 5.3 8.4 8.3 8.4 8.3 8.4 8.3 8.4 8.3 8.4 8.3 8.4 8.4 9.2 9.2 9.2 9.2 9.2 9.2 9.2 9.2	31 32 33 34 35 36 37 38 39 40 41 42 43 44 45 42 43 44 45 51 55 55 55 55 55 55	Plot ID: <u>Species</u> <u>Sm</u> <u>Sm</u> <u>Sm</u> <u>Sm</u> <u>Sm</u> <u>Sm</u> <u>Sm</u> <u>Sm</u> <u>Sm</u> <u>Sm</u> <u>Sm</u> <u>Sm</u> <u>Sm</u> <u>Sm</u> <u>Sm</u> <u>Sm</u> <u>Sm</u> <u>Sm</u> <u>Sm</u> <u>Sm</u> <u>Sm</u> <u>Sm</u> <u>Sm</u> <u>Sm</u> <u>Sm</u> <u>Sm</u> <u>Sm</u> <u>Sm</u> <u>Sm</u> <u>Sm</u> <u>Sm</u> <u>Sm</u> <u>Sm</u> <u>Sm</u> <u>Sm</u> <u>Sm</u> <u>Sm</u> <u>Sm</u> <u>Sm</u> <u>Sm</u> <u>Sm</u> <u>Sm</u> <u>Sm</u> <u>Sm</u> <u>Sm</u> <u>Sm</u> <u>Sm</u> <u>Sm</u> <u>Sm</u> <u>Sm</u> <u>Sm</u> <u>Sm</u> <u>Sm</u> <u>Sm</u> <u>Sm</u> <u>Sm</u> <u>Sm</u> <u>Sm</u> <u>Sm</u> <u>Sm</u> <u>Sm</u> <u>Sm</u> <u>Sm</u> <u>Sm</u> <u>Sm</u> <u>Sm</u> <u>Sm</u> <u>Sm</u> <u>Sm</u> <u>Sm</u> <u>Sm</u> <u>Sm</u> <u>Sm</u> <u>Sm</u> <u>Sm</u> <u>Sm</u> <u>Sm</u> <u>Sm</u> <u>Sm</u> <u>Sm</u> <u>Sm</u> <u>Sm</u> <u>Sm</u> <u>Sm</u> <u>Sm</u> <u>Sm</u> <u>Sm</u> <u>Sm</u> <u>Sm</u> <u>Sm</u> <u>Sm</u> <u>Sm</u> <u>Sm</u> <u>Sm</u> <u>Sm</u> <u>Sm</u> <u>Sm</u> <u>Sm</u> <u>Sm</u> <u>Sm</u> <u>Sm</u> <u>Sm</u> <u>Sm</u> <u>Sm</u> <u>Sm</u> <u>Sm</u> <u>Sm</u> <u>Sm</u> <u>Sm</u> <u>Sm</u> <u>Sm</u> <u>Sm</u> <u>Sm</u> <u>Sm</u> <u>Sm</u> <u>Sm</u> <u>Sm</u> <u>Sm</u> <u>Sm</u> <u>Sm</u> <u>Sm</u> <u>Sm</u> <u>Sm</u> <u>Sm</u> <u>Sm</u> <u>Sm</u> <u>Sm</u> <u>Sm</u> <u>Sm</u> <u>Sm</u> <u>Sm</u> <u>Sm</u> <u>Sm</u> <u>Sm</u> <u>Sm</u> <u>Sm</u> <u>Sm</u> <u>Sm</u> <u>Sm</u> <u>Sm</u> <u>Sm</u> <u>Sm</u> <u>Sm</u> <u>Sm</u> <u>Sm</u> <u>Sm</u> <u>Sm</u> <u>Sm</u> <u>Sm</u> <u>Sm</u> <u>Sm</u> <u>Sm</u> <u>Sm</u> <u>Sm</u> <u>Sm</u> <u>Sm</u> <u>Sm</u> <u>Sm</u> <u>Sm</u> <u>Sm</u> <u>Sm</u> <u>Sm</u> <u>Sm</u> <u>Sm</u> <u>Sm</u> <u>Sm</u> <u>Sm</u> <u>Sm</u> <u>Sm</u> <u>Sm</u> <u>Sm</u> <u>Sm</u> <u>Sm</u> <u>Sm</u> <u>Sm</u> <u>Sm</u> <u>Sm</u> <u>Sm</u> <u>Sm</u> <u>Sm</u> <u>Sm</u> <u>Sm</u> <u>Sm</u> <u>Sm</u> <u>Sm</u> <u>Sm</u> <u>Sm</u> <u>Sm</u> <u>Sm</u> <u>Sm</u> <u>Sm</u> <u>Sm</u> <u>Sm</u> <u>Sm</u> <u>Sm</u> <u>Sm</u> <u>Sm</u> <u>Sm</u> <u>Sm</u> <u>Sm</u> <u>Sm</u> <u>Sm</u> <u>Sm</u> <u>Sm</u> <u>Sm</u> <u>Sm</u> <u>Sm</u> <u>Sm</u> <u>Sm</u> <u>Sm</u> <u>Sm</u> <u>Sm</u> <u>Sm</u> <u>Sm</u> <u>Sm</u> <u>Sm</u> <u>Sm</u> <u>Sm</u> <u>Sm</u> <u>Sm</u> <u>Sm</u> <u>Sm</u> <u>Sm</u> <u>Sm</u> <u>Sm</u> <u>Sm</u> <u>Sm</u> <u>Sm</u> <u>Sm</u> <u>Sm</u> <u>Sm</u> <u>Sm</u> <u>Sm</u> <u>Sm</u> <u>Sm</u> <u>Sm</u> <u>Sm</u> <u>Sm</u> <u>Sm</u> <u>Sm</u> <u>Sm</u> <u>Sm</u> <u>Sm</u> <u>Sm</u> <u>Sm</u> <u>Sm</u> <u>Sm</u> <u>Sm</u> <u>Sm</u> <u>Sm</u> <u>Sm</u> <u>Sm</u> <u>Sm</u> <u>Sm</u> <u>Sm</u> <u>Sm</u> <u>Sm</u> <u>Sm</u> <u>Sm</u> <u>Sm</u> <u>Sm</u> <u>Sm</u> <u>Sm</u> <u>Sm</u> <u>Sm</u> <u>Sm</u> <u>Sm</u> <u>Sm</u> <u>Sm</u> <u>Sm</u> <u>Sm</u> <u>Sm</u> <u>Sm</u> <u>Sm</u> <u>Sm</u> <u>Sm</u> <u>Sm</u> <u>Sm</u> <u>Sm</u> <u>Sm</u> <u>Sm</u> <u>Sm</u> <u>Sm</u> <u>Sm</u> <u>Sm</u> <u>Sm</u> <u>Sm</u> <u>Sm</u> <u>Sm</u> <u>Sm</u> <u>Sm</u> <u>Sm</u> <u>Sm</u> <u>Sm</u> <u>Sm</u> <u>Sm</u> <u>Sm</u> <u>Sm</u> <u>Sm</u> <u>Sm</u> <u>Sm</u> <u>Sm</u> <u>Sm</u> <u>Sm</u> <u>Sm</u> <u>Sm</u> <u>Sm</u> <u>Sm</u> <u>Sm</u> <u>Sm</u> <u>Sm</u> <u>Sm</u> <u>Sm</u> <u>Sm</u> <u>Sm</u> <u>Sm</u> <u>Sm</u> <u>Sm</u> <u>Sm</u> <u>Sm</u> <u>Sm</u> <u>Sm</u> <u>Sm</u> <u>Sm</u> <u>Sm</u> <u>Sm</u> <u>Sm</u> <u>Sm</u> <u>Sm</u> <u>Sm</u> <u>Sm</u> <u>Sm</u> <u>Sm</u> <u>Sm</u> <u>Sm</u> <u>Sm</u> <u>Sm</u> <u>Sm</u>	193 DBH 2.3 6.2 72 39 6.4 7.5 9.3 5.9 7.5 9.3 5.9 7.5 8.8 8.3 9.1 4.0 7.7 5.0 9.7 7.7 5.0 9.7 7.7 5.0 9.3 8.8 8.3 9.1 7.7 7.7 5.0 9.3 9.5 9.5 9.5 9.5 9.5 9.5 9.5 9.5 9.5 9.5	Wa 61 62 63 65 66 67 68 67 70 71 72 73 74 75 76 77 78 79 80 81 82 83 84 85 88 87	yypoint #	<u>ВЯ5</u> <u>DBH</u>

min my ricplaced

30 60 Notes: Stele missing *replaced











	Parcel:	HEN		Plot ID:	146] w	aypoint #	894
	Species	DBH		Species	DBH	*	Species	DBH
1	Shy	86	31			61		
2	Sm	63	32			62		
3	Sm	46	33			63		
4	Sny	36	34			64		
5	Sm	10.7	35			65		
6	SM	12.6	36			66		
7	ELM	11.4	37			67		
8	WA	14.9	38			68	1	
9	SM	3.6	39		-	69		
10	SM	5,2	40			70		
11	ELM	42	41			71		
12	ELM	3.8	42			72		
13	WA	10,0	43			73		
14	WR	5.0	44		le	74		
15	SM	5.9	45			75		
16	Sm	6.1	46		10	76		
17	Sm	4.2	47			77		
18	Sm	7.6	48	10000	h	78		
19	Su	8.3	49			79		
20	SM	4.5	50			80		
21	SM	3.6	51			81		
22	WA	10.6	52			82		
23	1		53			83		
24	Costa Se		54			84		
25		di saran	55			85		
26			56			86		
27	3251	1	57			87		
28			58			88		
29	150	1	59		1.11	89		

	Parcel:	455	7	Plot ID:	62.3	w	aypoint #	943
	Species	DBH	÷	Species	DBH		Species	DBH
1	YB	38	31			61		
2	AH	3,2	32			62		
3	YB	6.1	33			63		
4	WA	4.0	34	1		64		
5	QA.	12,0	35			65		
6	QA	11.6	36	-		66		
7	GA .	12.7	37			67		
8	QA	11.8	38			68		
9	RM	4.0	39			69		
10	4B	70	40			70		
11	48	9.6	41			71		
12	RM	11.4	42			72		
13	Rhy	15.9	43			73		
14	WA	12.9	44			74		
15	514	7.0	45			75		
16	SIY	6,8	46			76		
17	4.B	6.7	47			77		
18	QA	11.2	48			78		
19	SAL	10,8	49			79		
20	SM	4.1	50			80		
21	QA	10.1	51			81	12	
22	AH	53	52	122		82		
23	AH	3.3	53			83		
24	Q.K	113	54			84		
25			55			85		
26			56			86		
27			57			87		
28			58			88		1.151
29			59			89		
30			60			90		

Pare	cel: HSN		Plot ID:	172	W	aypoint #	864
Speci	es DBH		Species	DBH		Species	DBH
1 NL	5 8.7	31		3.9	61		
2 NG	5 9.1	32	NS	8.0	62		
3 No	8.6	33	NS	5.2	63		
4 N	5 10.6	34	NS	11.6	64		
5 Nº	9.6	35	NS	6.5	65		
6 NS	5.5	36	NS	8.8	66		
7 NS	6.5	37	NS	9.4	67		
8 NS		38	NS	11.2	68		
9 NS	7.6	39	NS	7.4	69		
10 NS	6.8	40	NS	6.0	70		
11 NS	7.1	41	NS	7.6	71		
12 NS	8.2	42	NS	11.4	72		
13 NS	11.2	43	NS	7.8	73		
14 15	10.0	44	NS	9.8	74		
15 15	5 8.1	45	NS	15.2	75		
16 15	6.8	46	NS	6.4	76		
17 NS	7.9	47	NS	7.5	77		
18 NS	8.0	48	NS	8.6	78		
19 NS	9.8	49	NS	11.0	79		10000
20 NS	7.2	50	NS	8.0	80		
21 NS	10.4	51	NS	8.6	81		
22 NS	6.6	52	Ne	9.1	82		_
23 NS	10.1	53	NS	12.7	83		
24 NS	8.3	54	NS	9.1	84		_
25 · N. S	6.0	55			85		
26 NS	6.7	56			86		
27 NS	4.4	57			87		_
28 NS	7.0	58			88		
29 15	4.9	59			89		
30 N -	15.2	60	and rep		90		

	Parcel:	455	1	Plot ID:	024	7 w	aypoint #	845
	Species	DBH		Species	DBH		Species	DBH
1	EH	8.0	31	FH	3.6	61		
2	AB	6.1	32	EH	6.3	62		3
3	EH	11.1	33	EH	100	63		
4	with	267	34			64		
5	NA	5.8	35			65		
6	SM	4.2	36			66		
7	EH	7.7	37			67		
8	WA	11.7	38		_	68		
9	NA	8.6	39			69		
10	EH	83	40			70		
11	EH	6.9	41			71		
12	WA	15.9	42			72		
13	RM	92	43		(73		
14	MA	18.3	44			74		
15	48	8.0	45			75		
16	EH	3,5	46			76		
17	YB	10.2	47			77		
8	EH	104	48			78		
19	4B	4.3	49			79		
20	EH	7./	50			80		
1	EH	14.4	51			81		
2	EH	13.2	52			82		
3	FH	6.0	53			83		
4	EH	4.2	54			84		
15	EH	65	55			85		
6	FH	8,1	56			86		an ora di
7	EH	163	57			87		
8	43	12.5	58			88		in series
9	EH	11.7	59			89		

	Parcel:	HSS	1	Plot ID:	OZZ	N	/aypoint #	920
	Species	DBH		Specles	DBH		Species	DBH
1			31	-		61		-
2			32			62		
3			33	100 X 100		63		
4			34	2		64		
5			35	1		65		
6			36			66		
7			37			67		
8			38			68	1	
9			39			69	Sugar State	
10			40		Barran	70	o na va como	
11			41			71		
12			42	110.000		72		
13			43		2	73	la series de la compañía de la compa	
14			44			74		
15			45			75		
16			46	- non it		76	1000	
17			47			77	Common State	11111
18			48			78		
19_			49			79	1200	
20			50			80		_
2			51		0.000	81	10000	
3			52		11222	82		_
4			53			83		
5			54			84		
6			55		100.000.000	85		
7			57			86		
8			58			87		
9			59			88 89		
0			60			90		
s:	Stelle	MISSIM		oland;			-teres	
		U	1 19	innoj_	willow,	01441	1107	
1	Colgate U	niversity	Forest	Carbon D	ata Shee	t	Date:	4/10)
	Parcel:	1155		Plot ID:	crs	N	/aypoint #	643
	Species	DBH		Species	DBH		Species	DBH

	Species	DBH		Species	DBH		Species	DBH
1	WA	22.2	31			61	S	
2	SM	85	32			52		
3	SHY	17.5	33			63		
4	544	11.Z.	34			64		
5	SW	7.7	35			65		·
6	EH	11.4	36			66		
7	EH	18.6	37			67		
8	SM	77	38			68		
9	SKY	12.7	39			69		
10	SM	5.7	40			70		
11	SM	9.3	41			71		
12	BA	20.1	42			72		
13	EH	19.7	43			73		
14	BC	20.3	44			74		
15	Shy	17.3	45		-	75		
16	OST	3.2	46			76		
17	54	7.8	47			77		
18	AB	40	48			78		
19	SM	5.7	49			79		
20	SM	4.9	50			80		
21	SM	3.3	51			81	1	
22	SM	8,3	52			82		
23	SM	9.9	53			83		
24	Sm	572	54			84		
25	SKy	5.6	55			85		
26	SM	4.2	56			86		
27			57			87		
28			58			88		
29			59			89		100
30			60			90		











	Parcel:	HSS	1	Plot ID:	026	Waypoint #	859
	Species	DBH	5. 	Species	DBH	Species	DBH
1	SM	10.7	31	EH	3,5	61	
2	EH	65	32	SM	12.0	62	
3	Hi	13,1	33	AB	5.1	63	
4	EH!	4.4	34			64	
5	Hi	19.2	35			65	
6	SM	13,2	36			66	
7	EH	5.8	37			67	
8	BA	17.4	38	6		68	
9	EH	4,2	39	S		69	
0	SM	10.5	40			70	
1	EH	68	41			71	
2	SM	13,1	42			72	
3	AB	5.9	43	1		73	
4	AB	9.5	44	<u></u>		74	
5	EH	4.0	45			75	
6	59	16,8	46			76	
7	EH	4,2	47			77	10000
8	EH	61	48	Sum-und		78	4
9	SHY	22.7	49	L		79	
0	BA	12.6	50			80	
1	EH	11.4	51			81	
2	EH	3.0	52			82	
3	AB	9,3	53	l.		83	a.1.565 (a.e.)
4[EH	5.8	54			84	
5	SM	7.8	55	Č.	1	85	ut toos
6	SM	7.4	56			86	
7	SM	11.1	57	1		87	
8	FH	5.1	58	i		88	
9	SM	7.9	59			89	
0	84	18.1	60	•		90	

	Parcel:	thes	ŝ.	Plot ID:	029	W	aypoint #	841
-	Species	DBH		Species	DBH		Species	DBH
1	EH	12.0	31			61		
2	AB	11.8	32			62		
3	FH	12,8	33			63		
4	EH	7.2	34			64		
5	Elt	18,1	35			65		
6	EH	15.4	36			65	S	
7	EH	4.4	37			67		
8	1-11	83	38			68		
9	EH	14.7	39			69		
0	E14	5.4	40			70		
1	EH	3.9	. 41			71		
2	AB	7.8	42		harm	72		
3	WA	15.0	43			73		
4	SM	21.9	44			74		
sÌ	SM	7.0	45			75		
6	54	12.2	46			76		
7	514	15.0	47			77		
8			48			78		
9			49			79		
0			50			80		
1			51			81		
2			52			82		
3			53			83		
4			54		-	84		
5			55			85		
6			56			86		
7			57			87		
8			58			88		
9			59			89		
o			60			90		102100

	Parcel:	HSS	Plot ID:	227	Waypoint #	845
	Species	DBH	Species	DBH	Species	DBH
1	AK	83	31		51	
2	AB	12.1	32	e	52	
3	SM	13.9	33	6	63	
4	NRO	24.5	34		54	
5	SM	21.5	35	6	65	
6	SM	215	36	6	56	
7	5M	57	37	(67	
8	AB	4.4	38	6	58	
9	AB	7.7	39	6	59	
10	AB	4.4	40		70	
11	SM	13.7	41		/1	
12	SM	22.3	42	1	72	
13	SM	4,3	43		73	
14	574	9,1	44		74	
15	SM	Z0, 3	45		75	
16	AB	9.2	4.6		76	
17	AB	6.3	47	1	77	
18	SM	14.5	48		78	
19	EH	12.1	49		79	
20			50	- 2	60	
21			51	5	81	
22			52	8	82	
23			53		83	
24			54		34	
25			55		BS	
26			56		86	
27			57		87	04-11-25
28			58	1	88	
29		1	59	2	89	
30		1	60	9	90	

	Parcel:	HSS	1	Plot ID:	030	Wa	ypoint #	842
	Species	DBH	÷	Species	DBH		species	DBH
1	EH	54	31			61		
2	AB	10.0	32			62		
3	AB	4.4	33			63		
4	AB	13.0	34			64		
5	BC	=45	35			65		
6	EH	7.3	36			66		
7	EA	7.1	37	S. 2		67		
8	WH4	19.8	38			68		
9	EH	6.3	39			69		
10	Hi	20.2	40	5		70		
11	Hi	68	41			71		
12	un	20,5	42			72		
13	48	7.8	43			73		
14	EH	7.8	44			74		
15	AB	3.1	45			75		
16	54	3.6	46			76		
17	E+/	4,4	47			77		
18	EH	6.0	48	Sur and		78	- 1	
19	AB	3,0	49	5		79	. I	
20	Hi	125	50			80		
21	EH	7.8	51	See Looper -		81		
22	WA	158	52			82		
23	EH	63	53			83		
24	Hi	15.3	54	(84		1.0000
25	EH	67	55	la norma d	in a second second	85		-
26	SM	5.7	56	Sec. and		86		
27	54	13,1.	57	Sec	12-11-1	87		211
28	EH	5.1	58			88		
79	EH	5.7	59			89		
30			60			90		

	Parcel:	H55	Pl	ot ID:	OZE	W	aypoint #	84
	Species	DBH	Spe	cies	DBH		Species	DBH
1	511	4.7	31			61		
2	SM	13,2	32			62		
3	514	5.0	33			63		
4	SM	10.3	34			64		
5	SM	14.9	35			65		
6	Siy	13.4	36			66		
7	SM	6.0	37		Second S	67		
8	SM	4.0	38			68		
9	SM	14.2	39			69		
10	Sng	8,6	40			70	Second and	
11	SM	10,3	41			71		
12	SM	9,8	42			72		
13	Sm	10.4	43			73		
14	54	15. Z	44			74		
15	SM	7.1	45			75		
16	SM	14.6	46			76		
17	Sm	13.9	47			77		
18	SM	85	48			78		
19	SM	9.7	49			79		
20	SM	9.9	50			80		
21	SM	6.6	51			81		
22	Sry	165	52			82		
23			53			83		-
24			54			84		
25	an and		55		š	85		
26			56			86		
27			57	1	and the second	87		
28			58	-		88		00120-1
29			59			89		10/2010
30			60 .			90		

	Parcel:	455		Plot ID:	031	W	/aypoint #	840
	Species	DBH		Species	DBH		Species	DBH
1	HAW	3.0	31			61		
2	HAW	3,2	32			62		
3	HAW	3.9	33			63		
4	AP	6.7	34			64		
5	WA	18.6	35			65		
6	HAN	3.6	36			66		
7	HAN	9.8	37	S		67	Second State	
8	HAW	4.1	38	-		68		
9	AP	4.6	39	C		69	in the second	
10	AP	7./	40	3		70	1	
11	AP	43	41			71		
12	NP	4.2	42	S		72		
13	AP	8.2	43			73		
4	AB	7.6	44	Sec		74		
15	HAN	5,2	45			75		
6	AP	6.9	46		Concerno de	76	š	
17	wn	3.6	47			77		
8	AP	7.1	48			78		
9	np	6.2	49			79		
0	AP	5.2	50			80		
1	AP	5.6	51			81		
2	AP	65	52			82	Sec. 1	
:3	AP	6.6	53			83	-	
4	AP	9.8	54			84		
25	HAN	3.7	55	1		85		2023
6	HAW	3.2	56			86		
27	HAN	3.5	57		-	87		
8	AP	9.1	58			88		
9	AP	4.4	59			89	in the second	












	Parcel:	HSS	Plot ID:	032	Date:	942
	Species	DBH	Species	DBH	Species	DBH
1			31	UBH	61 61	DBH
2	9.4	6.0	32		62	
3	QA	11.1	33		63	
4	QA GA	14.4	34		64	
5		18.7	35		65	
6	QA	16.2			66	
	QA	12.0	36		-	
7	QA	11.0	37		67 68	
8	QA	6.4	38		-	
9			39		69	1211240
0			40		70	
1		0213-014-05	41		71	
2		a 2000	42		72	
3			43	Section 11	73	
4			44	les parte	74	
5		1110011020	45		75	
6			46		76	
7			47		77	
8			48		78	
9			49	10000	79	
0		- Marcal -	50		80	
1			51		81	
2			52		82	-
3		1	53		83	
4	and the second s		54		84	
5			55	lana an	85	
6			56	-	86	
7	11000		57		87	
8			58		88	
9			59		89	
0			60	S	90	

	Parcel:	JH]	Plot ID:	055] w	aypoint #	4/20
	Species	DBH		Species	DBH		Species	DBH
1	AB	36	31			61		
2	Sm	7.7	32			62		
3	WA	3.0	33			63		
4	L	16.4	34			64		1
5	AB	3.5	35			65		
6	4	18.6	36			66		
7	AB	47	37			67		
8	54	7.z	38			68	1	
9	WA	4.1	39			69	1	
10	54	5.9	40			70		
11	BC	21.1	41			71		
12	SM	7.0	42			72		
13	2	14.4	43			73		-
4			44			74		
15			45			75		£
16			46			76		
17			47		S-1	77		
18			48			78		
19			49			79		
20			50			80		
21			51			81		
22			52			82		
23			53			83		
24			54			84		1
25			55			85		
26			56			86		
27			57			87		
28			58			88		
29			59			89		
30			60			90		



	Parcel:	PE		Plot ID:	056	Wa	aypoint #	
	pecies	DBH	5	pecies	DBH	-	Species	DBH
1		35.8	31			61		
-	be	3.4	32			62		
	54	40	33			63		1.
3	54		34			64		
4	Siry	15.3	35		-	65		
5	SKY	19.6	36			66		
6	wa	20.0	37		-	67		
7	SM	13.2	38		-	68		
8	bc	19.0	39			69		
9	a5_	11.7	40			70		
0	96	8.6	41			73		1.000
11	95	4.8	42			72		
12	96	6.2	42		-	73		
13	WG	22.0	43			74	1	
14	SHY	3.2	44		-	75	5	
15	Sm	5.0	45			7		
16	05+	7.0	-		-	7		
17	SM	6.2	47			7		
18	65	9.5	48			7		1000
19	95	8.7	49				0	
20	46	8.0	50				1	
21	95	9.4	51				32	
22			52				33	
23			53				34	
24			54		-		85	
25			5				86	
26			5				87	
27	1		5				88	-
28	3		5				89	
25	9		5	9			90	

	Parcel:	JH	1	Plot ID:	054	Way	point #	795
	Species	DBH		Species	DBH	Sp	pecies	DBH
1	BC	25.8	31			61		
2	RM	10.1	32			62		
3	AB	3,3	33			63		
4	BC	4.5	34			64		
5	Rzy	6.6	35			65		
6	RM	9.0	36			66		
7	4	15.9	37			67		
8	BC	10,6	38			68		
9	4	18.6	39			69		
10	KM	22	40			70		
11	RM	8,3	41			71		
12			42			72		
13			43			73		
14			44			74		
15			45			75		
16			46			76		1.11.11.11
17			47			77		the second
18			48			78		1.18.1.10
19			49			79		
20			50		1	80		
21			51			81		
22			52			82		
23		_	53		1	83		
24			54			84		
25			55			85		
26	-		56			86		-
27			57			87		
28			58			88		
29			59			89		
30	-		60	aple al		90		

	Parcel:	PF	1	Plot ID:	057		e: <u>4/2/</u>
	Species	DBH		Species	DBH	Specie	
1	Wg	5,5	31			61	
2	wa	3.9	32			62	
3	-1/9	6.6	33			63	
4	Wy	5.6	34			64	
5	wa	7.4	35			65	
6	Na	85	36			66	
7	ng	3.2	37		(67	
8	Wg	3.0	38			68	
9	Wg	33	39			69	
0	90	5.0	40			70	
11	Nro	18.0	41		he were	71	
2	hi	7.4	42			72	
3	Sm	5.6	43			73	
4	hi	6,2	44			74	
5	She	5.7	45			75	
6	hi	3.7	46			76	
17	Nro	17.3	47			77	
8	96	10,D	48			78	
19	hi	7.9	49			79	
20	rm	7.4	50			80	
21		,	51			81	
22			52			82	
23			53			83	
24			54			84	
25			55	8		85	
26			56			86	
27			57			87	1.2
28			58			88	
29			59			89	
108			60			90	





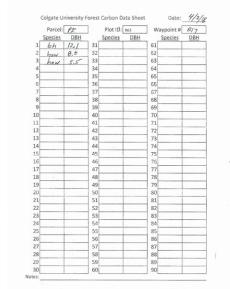






	Parcel:	PF		Plot ID:		W	aypoint #	816
	Species	DBH		Species	DBH		Species	DBH
1	haw	5.6	31			61		
2	haw	5.1	32			62		
3	haw	4.2	33			63		
4	han	6.0	34			64		
5	haw	6.6	35			65		
6	haw	5.4	36			66		
7			37			67		
8			38			68		
9			39			69		
0			40			70		
11			41			71		
12			42			72		
13			43			73		
4			44			74	1	
15			45			75		
16			46			76	(
17			47			77		
18			48			78		
19			49			79		
20			50			80		
21			51			81		
22			52			82		
23			53			83		
24			54			84		
25			55			85		
26			56			86		
27			57			87		
28			58			88		
29			59			89		
30			60			90		

	Parcel:	PE		Plot ID:	065	Waypo	oint #	819
	Species	DBH		Species	DBH	Spe	cies	DBH
1	haw	4.8	31	41	10.0	61		
2	hew	4.D	32			62		
3	6/	B.Z	33			63		
4	ap	8.3	34			64		
5	rm	4.9	35			65		
6	SM	7.2	36			66		
7	61	9.5	37			67		
8	61	10.2	38			68		
9	ap	6.7	39			69		
10	SM	8.0	40			70		
11	6/	8.9	41			71		
12	61	12.7	42			72	- 1	
13	61	7.Z	43			73		
14	haw	4.4	44	1.1	1 Aures	74		
15	61	9.6	45			75		
16	61	12,6	46			76		
17	31	12,5	47			77		
18	6/	10,5	48		· · · · · ·	78		
19	SM	3.4	49		Second Second	79		
20	61	10.0	50			80	and a	
21	90	83	51			81		
22	haw	43	52		S	82		_
23	Sny	3.7	53		124.11	83	100	
24	6c	3.6	54			84	S	
25	be	4.2	55			85	-	
26	TP.	8.2	56			86		
27	61	8,0	57			87		
28	61	9.0	58			88		
29	61	12.6	59			89		



	Parcel:	PF	Plot ID:	066] wa	aypoint #	821
	Species	DBH	Species	DBH	- -	Species	DBH
1	NS	4.0	31		61		
2	L	17.8	32		62		
3	4	15.6	33		63		
4	4		34		64		
5	NS	5.9	35		65		
6	SW	4.1	36		66		
7	4	8.1	37		67		
8	REP	10.2	38		68		
9	L	13.6	39		69		
0	REP	11.0	40		70		
1	REP	12.5	41		71		
2	L	15,2	42		72		
3	4	14.3	43		73		
4	4	13.6	44		74		
5	4	12.7	45		75		
6	WA	3.0	46		76		
7	WM	12,1	47		77		
8	2	168	48		78		
9	REP	11.7	49		79		
0	REP	11.3	50		80		
1	KEP	10.3	51		81		
2	HAW	4.5	52		82		
3	RM	18.7	53		83		
4			54		84		
5			55		85		
6	_		56		86		
7			57		87		
8			58	-	88		
9		4	59		89		
0			60		90		

F	arcel:	PF	1	Plot ID:	058	7 w	Date: aypoint #	
	ecies	DBH		Species	DBH	-	Species	DB
1 5	14	16,2	31			61		
2 3	4	13.9	32			62		
3.	541	8.6	33			63		
4	be	18,0	34			64		
5	544	6.5	35			65		
6	su	14.7	36			66		
7 3	549	153	37			67		
	Shy	9.4	38			68		
9 ^	Ira	22.0	39			69		
0 3	ing	9.9	40			70		
1	SM	15,0	41			71		
2	69	12.7	42			72		
3			43			73		
4			44			74		
5			45			75		
6		11-1	46			76		
7			47			77		
8			48			78		
9			49			79		
0			50			80		
1			51			81		
2			52	2		82		
3			53			83		
4			54			84		
5	_		55			85		
6			56			86		
7			57			87		
8			58			88		
9			59			89	6	
0			60			90		

	Parcel:	P.F.	1	Plot ID:	061] Wa	ypoint #	87.8
	Species	DBH		Species	DBH	-	Species	DBH
1	wq	13.0	31	95	13.6	61		
2	wa	4.2	32	Sm	12.1	62		
3	wa	7.0	33	45	3.0	63		
4	os+	5,0	34	ost	35	64		
5	544	4.7	35			65		
6	ost	3.9	36			66		
7	SHA	7.6	37			67		
8	wa	8.0	38			68		
9	419	11.0	39			69		
10	057	4.1	40			70		
11	ost.	5.6	41			71		
12	wg	4.7	42			72		
13	ost	3,5	43			73		
14	ost	3.5	44			74		
15	ost	4.1	45			75		
16	051	611	46			76		_
17	wa	13.2	47			77		
18	Wg	5.7	48			78		
19	ost	3.3	49			79		
20	ost	7.9	50		-	80		
21	ast	35	51			81		
22	hi	6.3	52			82		
23	we	13.1	53			83		
24	96	19.6	54		1	84		
25	95	53	55			85		
26	95	3.0	56			86		
27	ost	5.B	57			87		
28	96	4.9	58			88		
29	95	13.8	59		1	89		
30	95	13,5	60			90		





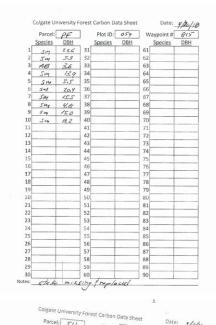






Parc	el: Pt	1	Plot ID:	060	W	aypoint #	879
Specie	es DBH	-	Species	DBH		Species	DBH
wg	5.4	31			61		
96	3.6	32			62		
W9	12.5	33			63		
SM		34			64		
SM	3./	35			65		
ost	38	36			66		
Ng	3.8	37			67		
5M	8.4	38			68		
wa		39			69		
wg		40			70		
96		41			71		
ing	15.5	42	Constant of the		72		
rng	14.8	43			73		
Na	10.1	44			74		
0.5	+ 6.4	45			75		
SM	5.0	46			76		
wa	3.5	47			77		
95	3.7	48			78		
Sm	6.8	49			79	1	
60	23,0	50			80		
1 m	13,3	51			81		
SM	20.8	52			82		
95	3.4	53			83		
95	3,3	54			84		
95	33	55			85		
95	3,2	56			86		
95	3.3	57			87		
95	ISD	58			88		
95	33	59			89		
9.	316	60			90		

	Parcel:	TH	Plot ID:		Waypoint #	74/ DBH
1	Species	DBH	<u>Species</u>	DBH	Species	DRH
1	Sm	4.4	31		61	
2	Sm	9.8	32		62	
3	SM	85	33		63	
4	Shy	21.0	34		64	
5	547	3.4	35		65	
5	SM	19.6	36	10000	66	
7	Suy	16.6	37	-	67	
8	Sm	3.8	38		68	
9			39		69	
o			40		70	
1			41		71	
2			42	4	72	
3			43		73	
4			44		74	
5			45		75	1
6			46		76	
7			47		77	
8			48		78	
9			49		79	
0			50		80	
1			51		81	-
2			52		82	
13			53		83	
4			54	4	84 .	
25			55		85	
26			56		86	
27			57		87	
28			58		88	
19			59		89	
30			60		90	1



Parcel: TH Species DBH

 Species
 DBH
 31

 Sm
 4.4
 32

 Sm
 R.B
 32

 Sm
 R.B
 32

 Sm
 R.B
 33

 Sm
 S.B
 38

 Sm
 S.B
 38

43 44

49

58

60

Stake missing + replaced

19

otes:

	Parcel:	PF	1	Plot ID:	064	Way	point #	BZZ
	Species	DBH		Species	DBH	-	pecies	DBH
1	RM	13.2	31			61		
2	Sm	3,1	32			62		
3	RM	9.6	33			63		
4	AP	43	34			64		
5	WM	4.3	35			65		
6	RM	7.4	36			66		
7	HAW	4.8	37			67		
8	SH.	8,/	38			68		
9	KM	12.2	39			69		
10	Rm	7.3	40	·		70		
11	AP	6.3	41		1	71		
12	HAW	4.5	42			72		
13	AP	8.4	43			73		
14	SM	93	44			74		
15	HAN	3.4	45			75		
16	RM	4.4	46			76		
17	HAW	8.6	47			77		
18	Ar	5.7	48			78		
19	RM	14.2	49			79		
20	RM	123	50			80		
21	KM	43	51			81		
22	AP	5.5	52			82		
23	.74.1		53			83		
24			54			84		
25			55			85		
26			56			86		
27			57			87		
28			58			88		
29			59			89		
30			60			90		

Plot ID: <u>/6.2.</u> Plot ID: <u>/6.2.</u> Waypoint # <u>//</u> <u>Species</u> DBH 61		Parcel:		Plot 1	D: 163] Waypoint #	TH
pecies DBH Waypoint # 744/		Species	DBH	Specie		Species	DB
61 DBH	1	STM	3.7	31		61	
62	2	EH	15,1	32		62	
63	3	Sm	9.5	33		63	
64	4	344	105	34		64	
65	5	AB	165	35	1	65	
66	6	AB	14.4	36		66	
67	7	AB	13.6	37		67	
68	8	AB	3.4	38 ,		68	
69	9	AB	9.0	39	1	69	
70	10	EH	83	40		70	
71	31	48	6.6	41		71	
72	12	WA	45	42		72	
73	13	Shy	27.7	43		73	
74	14	STRY	3.6	44		74	
75	15	STM	3.5	45		75	
76	.16	STA	3.3	46	- Barrows	76	
77	17	SAY	12.6	47	- Contraction	77	
78	18	SM	26.6	48		78	
79	19			49	- Support the	79	
80	20			50		80	
81	21			51		81	200
82	22			52		82	1.5
83	23			53		83	
84	24			54	- Section and	84	
85	25			55		85	
86	26			56		86	
87	27			57		87	
88	28			58		88	
89	29			59		89	1000
90	30			60	1	90	27

Forest Carbon Inventory & Projections











			1	Carbon D				5/3/18
	Parcel:		1.	Plot ID:		N	/aypoint #	
зř	Species	DBH	1	Species	<u>bbh</u>	41.8	Species	DBH
1	SM	63	31			61		Contraction of
2	Sm	16.8	32			62		1
3	AB	13.6	33		•	63		incom
4	Sm	13.8	34			64		100-100
5	SM	13.2	35			65		en en la service
6	SM	195	36			66		
7			37			67		
8			38			68		•
9	1	1-	39			. 69	the second second	
10			40			70		
11			41			71		
12			42			72	A comment	
3			43			73		
4			44			74		
5			45			75		
6			46			76		
7			47			77		
8			48			78		
9			49			79		10.000
0			50			80		200000
1			51			81		
2			52			82		10000
3			53			83		
4			54			84		
5			55			85		
6			56			86		
7			57			87		
3			58			88		
9			59			89		
			60			90		

	Parcel:	THE	1	Plot ID:	157	W	/aypoint #[5/3/
	Species	DBH		Species	DBH		Species	DBH
1	Sun	3.2	31			61		
2	WA	11-6	32			62		
3	5m	6.4	33			63		
4	SM	12.2	34			64		
5	54	13.0	35			65		
6	WA	18.2	36			66		
7	WA	16.2	37			67		
8	Shy	13.8	38			68		
9	SM	9.6	39			69		
10	544	12.5	40			70		
11	Sm	7.1	41			71		
12	SM	12.0	42			72		
13	SM	6.9	43			73		
14	NM	16.7	44			74		
15	54	9.1	45			75		
16	Siy	14.7	46			76		_
17	WA	18.1	47		1	77		
18	SM	9.8	48			78		
19	Smy	13.4	49			79		-
20			50			80		
21			51			81		
22			52			82		
23			53			83		-
24			54			84		
25			55			85		
26			56			86		
27			57			87		
28			58			88		0.00
29			59			89		1
30			60			90		

	Parcel:	TH		Plot ID:	164	V	Vaypoint #	144
	Species	DBH		Species	DBH	et 100	Species	DBH
1	SM	3.5	31			61		(Salaria
2	WA	12.9	32			62		
3	BC	4.7	33			63		
4	Sky	12.8	34			64		
5	SM	11.2	35			65		
6	541	13.5	36			66		
7	STM	3.9	37			67	-	
8	BC	44	18			68		-
9	BC	4.6	39			69		
10	BC	5.9	40		75	70		
21	STM	3.6	41			71	1	
12	Suy	47	42			72		
13	WA	18.6	43			73		516.00
14	Sm	3,2	44			74		
15	Suy	30	45			75		0.000
1.6	SHY	11.0	46			76		of the s
17	Suy	11.4	47	-		77		100 200
18	Sky	3.7	48			78		122-12
19	WH	17.0	49			79		1.00000
20	SHY	68	50			80		2010
21	NHI	23.9	51			81		
22	SHI	3.2	52			82		2
23	SH	3.9	53			83		
24			54			84		0.54722
25			55		and the second	85		1.00
26			56			86		0.1/1/0
27			57			87		
28			58			88		
29			59			89		1000
30 Notes:			60			90		

	Parcel:	TH	1	Plot ID:	156	W	aypoint #	TH
	Species	DBH	÷	Species	DBH	-	Species	DBH
1	RM	16.0	31			61		- Second
2	Sup	12.4	32			62		
3	SM	5.5	33			63		
4	SM	13.7	34			64		
5	SM	15.0	35			65		_
6	wa	15.5	36			66		
7	WA	12,0	37			67		
8	Sm	11.4	38			68		
9	WA	14.5	39			69		
0	WA	9,8	40			70		
1	WA	13,2	41			71		
2	WA	18,7	42			72		
3	SM	15.7	43			73		
4	Suy	4.6	44			74		
5	SM	5.4	45			75		
6	511	9.2	46			76		
7	SM	10.2	47			77		
8	WA	12.4	48			78		
9	WA	23,2	49			79		
D	5m	3.6	50			80		1.1
1	514	55	51			81		
2			52			82		
3			53			83		-
4			54			84		
5			55			85		
5			56			86		
7			57			87		
3			58			88		
Ð			59			89		
Г			60			90		

	Parcel:	+11	1	Plot ID:	161	Waypoint #	TH
	Species	DBH	÷	Species	DBH	Species	DBH
1	SM	14.9	31			61	
2	SM	8.9	32			62	
3	SM	8,0	33			63	
4	SM	10.8	34			64	
5	SM	11.9	35			65	
6	BC	21.7	36			66	
7	Sm	17.5	37			67	
8	SM	3.1	38			68	
9[Sm	7.9	39			69	
D[SM	16.5	40			70	
1	SM	167	41	S		71	
2[Smy	20.9	42	in the second second		72	
3[Sing	7.7	43			73	
ł	Sug	3.7	44			74	
5	WA	24.4	45			75	
6		6	46			76	
7			47			77	
8			48			78	
9			49			79	
p			50	Same		80	
1		1	51		and here	81	
2	in the second		52	1		82	- 470
3			53			83	
4			54			84	-
S			55			85	
6			56			86	
7		lan ma	57		ben ize	87	
8			58			88	
9			59	and the second		89	
0			60	Sources -		90	

Species DBH 1 WA Talk, p 2 MA I/6.7 3 WA I/6.7 5 StAt, 8:3 StAt, 8:3 7 S-M 4:2.4 9 SM 4:2.4 10 WA I/2.4 11 & C. I/4.9 StAt, 8:3 12 SM G.7 13 SM St2.4 14 SM St2.4 15 SM J.2.7 16 Low# J.3.5 17 Sway S.7 18 Sway S.7 19 Co	Species 31	2 235- 2 DBH	<u>Sp</u> 61 62 63 64 65 67 68 69 70 71 72 73 73 74 74	ecies	THE
$\begin{array}{c ccccccccccccccccccccccccccccccccccc$	32 33 34 35 36 37 38 39 40 41 42 43 44 45		62 63 64 65 66 67 68 69 70 71 72 73 74		
$\begin{array}{c ccccccccccccccccccccccccccccccccccc$	33 34 35 36 37 38 39 40 41 42 43 44 45		63 64 65 66 67 68 69 70 71 72 73 74		
$\begin{array}{c ccccccccccccccccccccccccccccccccccc$	34 35 36 37 38 39 40 41 42 43 44 45		64 65 66 67 68 69 70 71 72 73 74		
$ \begin{array}{c ccccccccccccccccccccccccccccccccccc$	35 36 37 38 39 40 41 42 43 44 45		65 66 67 68 69 70 71 72 73 74		
6 5m 555 7 5 5m 42 8 5m 42 9 5m 42 9 5m 67 9 5m 67 10 m41 10 m41 7 10 m41 7 1	36 37 38 39 40 41 42 43 44 45		66 67 68 69 70 71 72 73 74		
$\begin{array}{c ccccccccccccccccccccccccccccccccccc$	37 38 39 40 41 42 43 44 45		67 68 69 70 71 72 73 74		
8 5/m 6.2 9 5/m 6.7 9 6/m 6.7 11 8 c. 12 3/m 7.6 13 5/m 5.6 14 5/m 7.8,9 15 5/m 7.8,9 16 6/or,7 3.3,7 17 5/m 5/7 18 20 20 21 22 22 22 23	38 39 40 41 42 43 44 45		68 69 70 71 72 73 74		
9 5 4 6,7 10 44 12,4 13 8 c 19,4 13 8 5 19,4 14 5 4 5 19 15 5 4 12,4 14 5 19 15 5 4 12,4 16 10,7 17 5 14 12,4 17 5 14 12,4 18 12,4 19 12 19 12 10 12 12	39 40 41 42 43 44 45		69 70 71 72 73 74		
$\begin{array}{cccccccccccccccccccccccccccccccccccc$	40 41 42 43 44 45		70 71 72 73 74		
11 B.C. [4, y] 13 Sh 5:6 14 Sh 5:0 14 Sh 12:0 15 Sh 12:9 16 Lorgt 13:8 17 Sh 5:7 18 19 10:00 20 20 22 22 22 23	41 42 43 44 45		71 72 73 74		
$\begin{array}{cccccccccccccccccccccccccccccccccccc$	42 43 44 45		72 73 74		
13 Sm S.0 14 Sm ILe 9 15 Sm ILe 9 16 Lor R IS 17 Sm ILe 9 19 Sm Sm 20 21 22 22 23 33	43 44 45		73		
$\begin{array}{c ccccccccccccccccccccccccccccccccccc$	44 45		74		
$\begin{array}{c ccccccccccccccccccccccccccccccccccc$	45		-		
16 6 7 13.3 17 5.4 5.7 18 20 20 21 22 22 23 20 20 20 20 20 20 20 20 20 20 20 20 20			70		
16 WA 13 3 17 5 wr 5 .7 18 19	45		1/5		
18	191		76		
19 20 21 22 23	47		77		contrast.
20 21 22 23	48		78		
21 22 23	49		79		
22	50		80		
23	51		81		
	52		82		. 22.
24	53		83		
	54	1	84		
25	55		85		
26	56		86		
27	57		87		
28	58		88		
29	59		89		

Forest Carbon Inventory & Projections











					ata Sheet			5/3/10
	Parcel:	TH	C.	Plot ID:	160] Wa	ypoint #	TH9
	Species	DBH		Species	DBH		Species	DBH
1	ELM	10,3	31			61		
	48	6.2	32			62		
E	48	5,1	33			63		1
E	AB	3.3	34			64	1.000	
1	EH	37	35			65		
	AB	4.7	36			66		
1	EH	10.3	37			67		
	QA	7.2	38			68		
ſ	WA	3.1	39			69		
ſ	WA	5.7	40			70		
	WA	4.9	41			71		
1	QH1	12.5	42			72		
0	WA	4.5	43			73		
Г	WA	4.5	44			74		
Г	ang	4.1	45			75		
Γ	WA	3,2	46			76		
	949	20,9	47			77		Sec. and
	wa	3.9	48			78		S
	WA	4.8	49			79		
	WA	7.1	50			80		
	WA	5.2	51			81		1
	WA	8.2	52			82		
	SM	4.4	53			83		-
	WA	34	54			84		
C			55			85		
			56			86		
Γ		and the second second	57			87		-
			58			88		
			59			89		Contraction of the

		TH]	Plot ID:	154] w	aypoint #	5/3/ TH12
	Species	DBH		Species	DBH		Species	DBH
1	511	12.4	31		1	61		
2	SM	11.2	32			62		
3	SM	13,4	33			63		
4	RM	168	34			64		
5	SM	13.4	35			65		
6	SM	11.0	36		2	66	8	
7	BC	21.4	37			67		
8	SM	15.9	38			68	1	
9	AB	8,0	39			69		
10			40			70		
11			41			71		
12			42		1	72		
13			43			73		
14			44		S	74		
15			45		-	75		
16			46			76		
17			47			77		
8			48			78		
19			49			79		
10			50			80		
1			51			81		
2			52			82		
3			53			83		
4			54			84		
5			55			85		
6			56			86		
7			57			87		
8			58			88		
9			59			89		S. C. Martin
0			60			90	-	

	Parcel:	TH	7	Plot ID:	152	Wav	point #	THIC
	Species	DBH	-	Species	DBH		pecies	DBH
1	OST	3.3	31			61		-
2	SM	16.5	32			62		
3	OST	3.7	33			63		
4	SM	12.1	34			64		
5	SUM	100	35			65		
6	Sm	13.3	36			66		
7			37			67		
8			38			68		
9			39			69		
10			40			70		
11			41			71		
12		2	42			72		
13			43			73		
14			44			74		
15			45			75		
16			46			76		
17			47			77		
18			48			78		
19			49			79		
20			50			80		
21			51			81		
22			52			82		
23			53		lana -	83		
24			54	1		84		(
25			55			85		
26			56			86		
27			57			87		
28			58			88	1000	
29			59			89		0.00
30			60			90	1	

	Parcel:	TH		Plot ID:	153	Waypoint #	THI
S	pecies	DBH		Species	DBH	Species	DBH
1	Sm	14.4	31			61	
2	SM	12. Z	32			62	
3	SM	11.0	33			63	
4	SM	117	34			64	
5	34	3,0	35			65	
6	54	4.4 -	36			66	1
7	OST	3.5	37		L	67	
8			38			68	
9			39			69	
10			40			70	
11			41			71	
12			42			72	
13			43			73	
14			44			74	
15			45		A 112	75	
16			46			76	
17			47			77	
18			48			78	
19			49			79	
20			50			80	
21			51			81	
22			52			82	
23			53			83	
24			54			84	
25			55			85	
26			56	5		86	
27			57			87	
28			58			88	
29			59			89	
30			60			90	

	Parcel:	TH	1	Plot ID:	167	l v	/aypoint #	THI
	Species	DBH	10	Species	DBH	1	Species	DBH
1			31	species	DBH	61	Species	DBH
2	SM	18.1	32			62		
3	STM	6.5	33		(
4	Sm	4.5				63		
- 1 k	SM	9.7	34		(64		
5	ENP	19.1	35			65		
6	BC	21.6	36			66		
7	BC	11.6	37			67		
8	BC	19, Z.	38			68		
9	Sty	3.7	39			69	a second	
10	Sm	13.2	40		éni nove en	70		
11	SM	12.6	41			71	-	
12			42			72	0	
13			43			73		
14			44			74		
15		-	45			75		
16			46			76		
17		1	47			77	1000000000	1000
18								0.000
19			48			78	Sec. and	100
		with wh	49			79		10000
20		a constant of the	50			80		
21			51			81	000002	1
22			52			82		
23			53			83		
24			54			84		
25			55			85		
26			56			86		
27			57			87		
28		1	58			88		
29			100					
29 30 :es: _	<u>Neco</u>	ered	(59 60			89		
30 tes: _			60	Carbon D	ata Sheet	89	Date:	5/3,
30	Colgate U	niversity F	60			89		-11
30	Colgate U Parcel:	niversity F	60	Piot ID:	151	89	/aypoint #	1741
30 tes: _	Colgate U Parcel: Species	niversity F	orest			89 90] 00		1741
30 :es:	Colgate U Parcel: <u>Species</u> Sm	niversity F 774 <u>DBH</u> 25.2	orest	Piot ID:	151	89 90] W	/aypoint #	1741
30 :es:	Colgate U Parcel: <u>Species</u> Sm	niversity F 7/4 <u>DBH</u> 25.2 6,/	orest	Piot ID:	151	89 90] W] 61 62	/aypoint #	1741
30 tes:	Colgate U Parcel: <u>Species</u> Sm Sm Sm SM	niversity F <u>7/4</u> <u>DBH</u> <u>25.2</u> <u>6.1</u> <u>5.7</u>	orest	Piot ID:	151	89 90 90 61 62 63	/aypoint #	1741
30 1 2 3 4	Colgate U Parcel: <u>Species</u> Sm Sm Sm Sm Sm Sm	niversity F <u>7/4</u> <u>DBH</u> <u>25.2</u> <u>6.1</u> <u>5.7</u> <u>3.2</u>	orest	Piot ID:	151	89 90 61 62 63 64	/aypoint #	THI
30 1 2 3 4 5	Colgate U Parcel: <u>Species</u> Sm Sm Sm SM	niversity F <u>7/4</u> <u>DBH</u> <u>25.2</u> <u>6.1</u> <u>5.7</u>	orest 31 32 33 34 35	Piot ID:	151	89 90 61 62 63 64 65	/aypoint #	THI
30 1 2 3 4 5 6	Colgate U Parcel: <u>Species</u> Sm Sm Sm Sm Sm Sm	niversity F <u>7/4</u> <u>DBH</u> <u>25.2</u> <u>6.1</u> <u>5.7</u> <u>3.2</u>	orest 31 32 33 34 35 36	Piot ID:	151	89 90 61 62 63 64 65 66	/aypoint #	THI
30 1 2 3 4 5 5 7	Colgate U Parcel: <u>Species</u> Sm Sm Sm Sm STM STM STM STM STM SM	niversity F <u>7/4</u> <u>DBH</u> <u>25.2</u> <u>6.1</u> <u>5.7</u> <u>3.2</u> <u>15.9</u>	orest 31 32 33 34 35 36 37	Piot ID:	151	89 90 61 62 63 64 65 66 66 67	/aypoint #	THI
30 1 2 3 4 5 6	Colgate U Parcel: Sm Sm Sm Sm Sm Sm Sm Sm Sm Sm Sm Sm Sm	niversity F <u>774</u> <u>DBH</u> <u>25. 2</u> <u>6.</u> <u>7</u> <u>3. 2</u> <u>7</u> <u>7</u> <u>7</u> <u>7</u> <u>7</u> <u>7</u> <u>7</u> <u>7</u>	orest 31 32 33 34 35 36	Piot ID:	151	89 90 61 62 63 64 65 66	/aypoint #	THI
30 1 2 3 4 5 6 7	Colgate U Parcel: <u>Species</u> Sm Sm Sm Sm STM STM STM STM STM SM	niversity F <u>T/4</u> <u>DBH</u> <u>25.2</u> <u>6.1</u> <u>5.7</u> <u>3.2</u> <u>15.9</u> <u>17.9</u>	orest 31 32 33 34 35 36 37	Piot ID:	151	89 90 61 62 63 64 65 66 66 67	/aypoint #	THI
30 1 2 3 4 5 6 7 8	Colgate U Parcel: Sm Sm Sm Sm Sm Sm Sm Sm Sm Sm Sm Sm Sm	niversity F 774 DBH 25.2 6.1 5.7 3.2 15.9 17.9 17.9 26 8.6 18.3	orest 31 32 33 34 35 36 37 38	Piot ID:	151	89 90 61 62 63 64 65 66 67 68	/aypoint #	THI
30 1 2 3 4 5 6 7 8 9	Colgate U Parcel: <u>Species</u> Sm Sm Sm Sm Sm Sm Sm Sm	niversity F 774 DBH 25.2 6.1 5.7 3.2 15.9 17.9 17.9 26 8.6 18.3 14.8	orest 31 32 33 34 35 36 37 38 39	Piot ID:	151	89 90 61 62 63 64 65 66 67 68 69	/aypoint #	THI
30 1 2 3 4 5 6 7 8 9 10 11	Colgate U Parcel: Sm Sm Sm Sm Str Sm Str M Sm Sm Sm Sm Sm Sm	niversity F 77/4 DBH 25.2 6.1 5.7 3.2 15.9 17.9 26 8.6 18.3 19.8 6.0	60 60 31 32 33 34 35 36 37 38 39 40 41	Piot ID:	151	89 90 61 62 63 64 65 66 67 68 69 70 71	/aypoint #	THI
30 1 2 3 4 5 6 7 8 9 10 11 12	Colgate U Parcel: Stm Stm Stm Stm Stm Stm Stm Stm Stm Stm	niversity F 774 DBH 25.2 6.1 3.7 3.2 15.9 17.9 26 8.6 18.3 14.8 14.8 14.8 14.8 14.8	60 60 31 32 33 34 35 36 37 38 39 40 41 42	Piot ID:	151	89 90 61 62 63 64 65 66 67 68 69 70 71 72	/aypoint #	THI
30 1 2 3 4 5 6 7 8 9 10 11 12 13	Colgate U Parcel: Sm Sm SM STM STM Sty Sty Sty Sty Sty Sty Sty Sty Sty	niversity F <u>774</u> <u>DBH</u> <u>25.7</u> <u>3.2</u> <u>15.9</u> <u>17.9</u> <u>7.9</u> <u>7.8</u> <u>8.6</u> <u>18.3</u> <u>14.8</u> <u>6.6</u> <u>14.8</u> <u>7.9</u>	orest 31 32 33 34 35 36 37 38 39 40 41 42 43	Piot ID:	151	89 90 61 62 63 64 65 66 67 68 69 70 71 72 73	/aypoint #	THI
30 1 2 3 4 5 6 7 8 9 10 11 12 13 14	Colgate U Parcel: Species SM SM STM STM STM SM SM SM SM SM SM SM SM SM Rty	niversity F T/4 DBH 25.2 6.1 5.7 3.2 6.1 5.7 3.2 6.1 12.9 25.9 17.9 26 8.6 17.9 26 8.6 17.9 17.9 26 8.6 17.9 17.8 17.9 17.8 17.9 17.8 17.9 17.8 17.9 17.8 17.8 17.9 17.8 17.9 17.8 17.9 17.8 17.9	orest 31 32 33 34 35 36 37 38 39 40 41 42 43	Piot ID:	151	89 90 61 62 63 64 65 66 67 68 69 70 71 72 73 74	/aypoint #	THI
1 2 3 4 5 6 7 8 9 10 11 12 13 14 15	Colgate U Parcel: Sm Sm Sm Sm Sm Sm Sm Sm Sm Sm Sm Sm Sm	niversity F 774 DBH 25.2 6.1 5.7 3.2 15.2	60 60 31 32 33 34 35 36 37 38 39 40 41 42 43 44 45	Piot ID:	151	89 90 61 62 63 64 65 66 67 68 69 70 71 72 73 74 75	/aypoint #	THI
30 1 2 3 4 5 6 7 8 9 10 11 12 13 14 15 16	Colgate U Parcel: Species Sm Sm Sm Sm Sm Sm Sm Sm Sm Sm Sm Sm Sm	niversity F 7// DBH 25.2 6.1 5.7 3.2 15.9 17.9 12.9 13.9 13.9 13.9 13.9 13.9 13.9 13.9 13.9 13.9 13.8 14.8	60 60 31 32 33 34 35 36 37 38 39 40 41 42 43 44 45 46	Piot ID:	151	89 90 61 62 63 64 65 66 67 68 69 70 71 72 73 74 75 76	/aypoint #	THI
1 1 2 3 4 5 6 7 8 9 10 11 12 13 14 15 16 17	Colgate U Parcel: Species Sm Sty Sty Sty Sty Sm Sw Sw Sw Sw Sw Sw Sw Sty Sty Sw Sw Sw Sw Sw Sw Sw Sw Sw	niversity F 774 <u>DBH</u> 25, 2 6, 1 5, 7 3, 2 15, 9 17, 9 26 8, 6 18, 8 19, 8 19, 8 19, 8 19, 8 19, 8 19, 8 19, 8 19, 8 15, 9 15, 8 15, 9 15, 8 15, 9 15, 8 15, 8	60 60 1 31 32 33 34 35 36 37 38 39 40 41 42 43 44 45 46 47	Piot ID:	151	89 90 61 62 63 64 65 66 67 68 69 70 71 72 73 74 75 76 77	/aypoint #	THI
1 2 3 4 5 6 7 8 9 10 11 12 13 14 15 16 17 18	Colgate U Parcel: SPM SM STM STM SW SW SW SW SW SW SW SW SW SW SW SW SW	niversity F 7// DBH 25.2 6.1 5.7 3.2 15.9 17.9 12.9 13.9 13.9 13.9 13.9 13.9 13.9 13.9 13.9 13.9 13.8 14.8	60 60 31 32 33 34 35 36 37 38 39 40 41 42 43 44 45 46 47 48	Piot ID:	151	89 90 61 62 63 64 65 66 67 68 970 71 72 73 74 75 76 77 78	/aypoint #	THI
1 1 2 3 4 5 6 7 8 9 10 11 12 13 14 15 16 17 18 19	Colgate U Parcel: Species Sm Sty Sty Sty Sty Sm Sw Sw Sw Sw Sw Sw Sw Sty Sty Sw Sw Sw Sw Sw Sw Sw Sw Sw	niversity F 774 <u>DBH</u> 25, 2 6, 1 5, 7 3, 2 15, 9 17, 9 26 8, 6 18, 8 19, 8 19, 8 19, 8 19, 8 19, 8 19, 8 19, 8 19, 8 15, 9 15, 8 15, 9 15, 8 15, 9 15, 8 15, 8	60 60 31 32 33 34 35 36 37 38 39 40 41 42 43 44 45 46 47 48 49	Piot ID:	151	89 90 61 62 63 64 65 66 67 69 70 71 72 73 74 75 76 77 78 79	/aypoint #	THI
1 1 2 3 4 5 6 7 8 9 10 11 12 13 14 15 16 17 18 19 20	Colgate U Parcel: SPM SM STM STM SW SW SW SW SW SW SW SW SW SW SW SW SW	niversity F 774 DBH 25,2 6,1 5,7 3,2 15,9 17,9 26 8,6 18,3 19,8 6,0 14,3 7,9 13,8 6,3 9,2 8,5 5,7 13,9 13,9 13,9 13,9 13,9 14,9 1	60 60 60 60 60 60 60 60 60 60	Piot ID:	151	89 90 61 62 63 64 65 66 67 78 70 71 72 73 74 75 76 77 80	/aypoint #	1741
1 2 3 4 5 6 7 8 9 10 11 12 13 14 15 16 17 18 19	Colgate U Parcel: Species Sm Sm Sm Sm Sm Sm Sm Sm Sm Sm Sm Sm Sm	niversity F 77/ DBH 25.2 5.7 2.5 7.7 2.6 7.7 2.6 7.7 2.6 7.7 2.6 7.7 2.6 7.7 2.6 7.7 2.6 7.7 2.6 7.7 2.5 7.7 7.2 7.7 2.5 7.7 7.2 7.7 7.2 7.7 2.5 7.7 7.7 7.2 7.7 7.7 7.7 7.7 7.7	60 60 31 32 33 34 35 36 37 38 39 40 41 42 43 44 45 46 47 48 49	Piot ID:	151	89 90 61 62 63 64 65 66 67 69 70 71 72 73 74 75 76 77 78 79	/aypoint #	THI
1 2 3 4 5 5 6 7 8 9 10 11 12 13 14 15 16 17 18 19 20	Colgate U Parcel: Species Sm Sm Sm Sm Sm Sm Sm Sm Sm Sm Sm Sm Sm	niversity F 77/ DBH 25.2 5.7 2.5 7.7 2.6 7.7 2.6 7.7 2.6 7.7 2.6 7.7 2.6 7.7 2.6 7.7 2.6 7.7 2.6 7.7 2.5 7.7 7.2 7.7 2.5 7.7 7.2 7.7 7.2 7.7 2.5 7.7 7.7 7.2 7.7 7.7 7.7 7.7 7.7	60 60 60 60 60 60 60 60 60 60	Piot ID:	151	89 90 61 62 63 64 65 66 67 78 70 71 72 73 74 75 76 77 80	/aypoint #	
1 2 3 4 5 6 7 8 9 10 11 12 13 14 15 16 17 18 19 20 21	Colgate U Parcel: Species Sm Sty Sty Sty Sty Sty Sty Sty Sty Sty Sty	niversity F 7/4 DBH 25.2 3.2 15.9 1/3.8 1/3.	60 60 60 60 60 60 60 60 60 60	Piot ID:	151	89 90 61 62 63 64 65 66 67 78 70 71 72 73 74 75 77 80 80 81	/aypoint #	1741
1 2 3 4 5 6 7 8 9 10 11 12 13 14 15 16 17 18 19 20 21 22	Colgate U Parcel: Species Sm Sty Sty Sty Sty Sty Sty Sty Sty Sty Sty	niversity F 77/ DBH 25.2 5.7 2.5 7.7 2.6 7.7 2.6 7.7 2.6 7.7 2.6 7.7 2.6 7.7 2.6 7.7 2.6 7.7 2.6 7.7 2.5 7.7 7.2 7.7 2.5 7.7 7.2 7.7 7.2 7.7 2.5 7.7 7.7 7.2 7.7 7.7 7.7 7.7 7.7	60 60 60 60 60 60 60 60 60 60	Piot ID:	151	89 90 61 62 63 64 65 66 67 68 970 71 72 73 74 75 76 77 78 980 81 82	/aypoint #	1741
30 1 2 3 4 5 6 7 8 9 10 11 12 13 14 15 16 17 18 19 20 21 22 23	Colgate U Parcel: Species Sm Sty Sty Sty Sty Sty Sty Sty Sty Sty Sty	niversity F 77/1 DBH 25.2 6.1 5.7 25.2 26.2 15.9 26.2 26.2 27.2 26.2 26.2 27.2 26.2 26.2 27.2 26.2 26.2 27.2 26.2 26.2 27.2 26.2 26.2 27.2 26.2 26.2 27.2 26.2 26.2 27.2 26.2 26.2 27.2 26.2 27.2 26.2 26.2 27.2 26.2 26.2 27.2 26.2 27.2 27.2 26.3 27.2 27	60 60 60 60 60 60 60 60 60 60	Piot ID:	151	89 90 61 62 63 64 65 66 67 68 970 71 72 73 74 75 76 77 78 79 80 81 82 83	/aypoint #	THI

Sec 12,3 Sm 10.7

Notes

60

BC From 2013 is been

87 88 89

90











Species DBH Species Species	Pa	rcel:	TH	1	Plot ID:	150	W	aypoint #	THIS
$\begin{array}{c c c c c c c c c c c c c c c c c c c $	Spe	cies	DBH		Species	DBH			
$\begin{array}{c ccccccccccccccccccccccccccccccccccc$	1 5	11	5.3	31			61		
$ \begin{array}{c c c c c c c c c c c c c c c c c c c $	2 4	un	200	32			62		
$ \begin{array}{c c c c c c c c c c c c c c c c c c c $	3 5	141	10.5	33			63		
$ \begin{bmatrix} 5 \\ 5 \\ 5 \\ 5 \\ 5 \\ 5 \\ 5 \\ 5 \\ 5 \\ 5$	4 5.	s -	21.8	34			64		
5 7 <td>5 V</td> <td>IA</td> <td>17.4</td> <td>35</td> <td></td> <td></td> <td>65</td> <td></td> <td></td>	5 V	IA	17.4	35			65		
	6 5	in		36			66		
$ \begin{array}{ c c c c c c c c c c c c c c c c c c c$	7 3	SAY	40	37			67		
$ \begin{array}{c c c c c c c c c c c c c c c c c c c $	8 4	IA		38			68		
$ \begin{array}{ c c c c c c c c c c c c c c c c c c c$	9 5	m	14.9	39			69		
1 Sst B_{2} 41 71 2 SST SZ_{2} 42 72 3 eST SZ_{2} 43 73 4 GC_{-} R_{2}^{-} 44 74 5 4 65 75 6 46 76			4.3	40			70		
3 2.7 43 73 6 7.5 74 7 75 75 6 7.5 75 6 7.5 75 7 44 74 7 75 75 6 45 75 7 7 7 8 75 76 9 48 78 9 48 78 9 49 79 10 50 80 4 51 81 2 52 82 11 81 83 2 52 82 51 53 83 52 55 85 54 84 84 75 87 77 77 77	1 51	4		41			71		
6 C 9.7 44 74 45 45 75 6 45 75 7 47 77 8 48 78 9 49 79 9 49 79 1 51 81 2 52 82 3 53 83 4 55 85 5 55 85 5 56 86 7 57 87 8 8 8	2 0	ST	38	42			72		
5 45 75 6 6 76 7 47 77 9 48 78 9 49 79 9 50 80 1 51 81 2 52 82 3 53 83 4 55 85 5 56 86 6 57 87 8 58 88			3.7	43			73		
6 46 76 7 47 77 8 48 78 9 49 79 0 50 80 1 51 81 2 52 82 3 53 83 4 54 84 5 55 85 5 55 85 7 57 87 8 88 88	4 8	C	33	44			74		
7 47 77 8 48 78 9 49 79 0 50 80 49 79 10 50 80 10 2 52 82 3 53 83 4 54 84 5 55 85 5 56 86 5 56 86 6 58 88	5			45			75		
8 48 78 9 49 79 0 50 80 4 51 81 2 52 82 3 53 83 4 54 84 5 55 85 5 55 85 5 55 87 8 88 88	6			46			76		
9 49 79 50 50 80 51 81 81 2 52 82 3 53 83 4 54 84 55 85 85 5 55 86 6 56 86 77 87 58 84 58 88	7			47			77		19
D S0 80 4 51 81 52 82 83 3 53 83 54 84 84 55 85 55 56 86 7 7 57 87 88 88 88	8			48			78		
1 51 81 2 52 82 3 53 83 4 54 84 5 55 85 5 55 86 7 57 87 8 88 88	9			49			79		
2 52 82 3 53 83 4 54 84 5 55 85 6 56 86 7 57 87 8 88 88	0			50			80		here and the
3 53 83 4 54 84 5 55 85 5 56 86 7 57 87 8 88 88	1			51			81		
4 54 84 5 55 85 5 56 86 7 57 87 8 58 88	2			52			82		
5 55 85 5 56 86 7 57 87 8 58 88	3			53			83		
5 56 86 7 57 87 3 58 88	4			54			84		
7 57 87 8 58 88	5			55			85		
3 58 88	6			56			86		
	7			57			87		
59 89	8			58			88		
	9			59			89		

	Parcel:	TH	1	Plot ID:	166	Waypoint #	7410
	Species	DBH	·	Species	DBH	Species	DBH
1	EH	11.6	31		and the second second	61	1
2	YB	6.2	32			62	1
3	RM	15.2	33			63	1
4	Km	21.2	34			64	
5	EH	7.5	35			65	
G	RM	17.7	36			66	
7	RM	187	37			67	1
8	RM	10.6	38			68	
9	WA	68	39			69	
10	EH	13.0 1	40		1	70	
11	48	10.6	41			71	
12	RM	11.5	42			72	
13	EH	19.0	43			73	1
14	EH	0.3	44			74	
15	Rue	14.4	45			75	1
16	EH	11.8	46			76	1
17	EH	12,5	47			77	
18	EH	13.5	48			78	
19	EH	14.9	49			79	1
20	EH	13.4	50			80	
21	EH	12.2	51			81	
22	Rhy	9.0	52			82	
23	Ruy	13.0	53			83	Sec.
24	YB	3.5	54			84	1
25	48	3.4	55			85	
26			56			86	la com
27			57		5	87	
28		and the state	58			88	long Bar
29			59			89	
30			60			90	

	Parcel:	TH		Plot ID:	150	Wa	vpoint #	710
	Species	DBH		Species	DBH		Species	DBH
1	Sm	16.9	31			61		
2	JM	184	32			62		
3	SM	11.4	33			63		
4	BA	19.1	34			64		
5	057	3,2	35			65		
6	OST	3.4	36			66		
7	Shy	10,8	37			67		
8	SAY	9.2	38			68	-	
9	541	11.7	39			69		
10	Suy	14.1	40			70		
11	WA	5.9	41			71		
12	SM	17.7	42			72	1100	
13	Sig	16.6	43	i		73		
14	wn	3.8	44			74		
15	WA	4.5	45			75		
16	STM	3.0	46	(76		
17	44	3.1	47			77		
18			48	S		78		
19			49			79		
20			50	1. S		80		
21			51			81		
22			52			82		
23			53			83		
24			54	1		84		
25			55			85		
26			56			86		
27			57			87		_
28		_	58	human		88		
29			59			89		
30			60	S		90		

	Parcel:	US		Plot ID:	17/] w	Date:	928
	Species	DBH		Species	DBH	- 100	Species	DBH
1	AB	10.1	31			61		
2	AB	7.0	32			62		
3	AB	79	33			63		
4	AB	7.0	34			64		
s	EH	176	35			65		
6	RS	17.0	36			66		
7	AB	9.8	37			67		
8	AB	3.1	38			68		
9	AB	3.7	39			69		
0	AB	8.0	40			70		
1	EH	16.6	41			71		
2	RS	15.6	42			72		
3	EH	18.3	43			73		
4	RS	13.3	44			74		
5	AB	7.9	45			75		
5	AB	4.7	46			76		
7	AB	8.5	47			77		
8	AB	6.1	48			78		
9	AB	7.1	49			79		
0			50			80		
1		b	51			81		
2			52			82		
3			53			83		
4			54			84		
5			55			85		- 0.555
6			56			86		
7			57			87		
8			58			88		onne:
9			59			89		
۶ſ			60			90		

	Parcel:	+++	1	Plot ID:	158	Wa	Date:	
	Species	DBH		Species	DBH		Species	DBH
1	STM	3.9	31			61		
2	STM	45	32			62		
3	Sm	10.5	33			63		
4	SM	9.0	34			64		
5	Sm	4.7	35			65		
6	AB	6.7	36			66		
7	STA	3.4	37			67		
8	WA	305	38			68		
9	Suy	6.6	39			69		
10	SM	4.4	40	S		70		
11	SM	11.8	41			71		
12	SM	9.1	42			72		
13	SM	7.8	43			73		
14	SM	5.7	44			74		
15	YB	10.7	45			75		
16	Shy	3.4	46			76		
17	STM	3,6	47			77		
18			48			78		
19			49			79		
20			50			80		
21			51			81		
22			52			82		
23			53			83		
24			54			84		
25			55			85		
26			56			86		
27			57			87		
28			58			88		112 - 12
29			59			89		
30			60			90		

P	arcel:	05]	Plot IC	170] w	aypoint #	929
Spi	ecies	DBH		Species	DBH		Species	DBH
1 r	5	19.3	31			61		
	5	13.5	32			62		
3 r	M	3,3	33			63		
4 4	16	9.7	34			64		
5 6	h	125	35			65		
5 6	4	12,0	36			66		
7 4	16	84	37			67		
	16	13.5	38			68		
9 4	6	7.6	39			69		
	°5	19.9	40			70		
1	5	16.4	41			71		
2 1	5	12,3	42			72		
3	hs	19.4	43			73		
	5	14.4	44			74		
0	6	5.1	45			75		
	:4	131	46			76		
	75	65	47			77	Cust in	
	4	6.7	48			78	rs	17.0
1	16	6.9	49			79	r5	17.6
9	3	4.4	50			80		tant.
	75	5.9	51			81		
	3	15.6	52			82	-	
1	16	6.2	53			83		
	9.6	6.5	54			84		
			55			85		
			56			86		
			57			87		
			58			88		
			59			89		
			60			90		

Colgate

Forest Carbon Inventory & Projections 2018





Steven Bick, PhD, ACF CF Northeast Forest, LLC Thendara, NY 13472 www.northeastforest.com



Colgate University 13 Oak Drive Hamilton, NY, 13346 www.colgate.edu

ACKNOWLEDGEMENTS

John Pumilio is responsible for ensuring that Colgate's forest is properly recognized within the university's *Sustainability and Climate Action Plan.* Mike Jasper facilitated this project. Colgate's Open Lands and Forest Stewardship Oversight Committee was very supportive of getting this baseline set of measurements completed. The advice of Forest Service Ecologist Coeli Hoover was invaluable in all matters concerning forest carbon. David Bush, LS contributed timely assistance with maps. Mike Black measured large numbers of trees in all sorts of weather, with the occasional assistance of Carol Rodriguez . Mandy-Scott Bachelier's graphic design talent is behind the layout of this report.